

M:|Maps|parks|BBClarke|Landscape|bbclarkelandscape\_2013.dgn



*M:\Maps\parks\Burrows\Landscape\Burrows\_Landscape\_2013.dgn* 

PLANT SCHEDULE			*	
Item				
Plants				
Botanical Name	Common Name	Size	Container	Quantity
Trees				
Celtis occidentalis	Common Hackberry	2 1/2" Cal.	B & B	1
Quercus alba	White Oak	2 1/2" Cal.	B & B	1
Ulmus 'New Horizon'	New Horizon Elm	2 1/2" Cal.	B & B	1

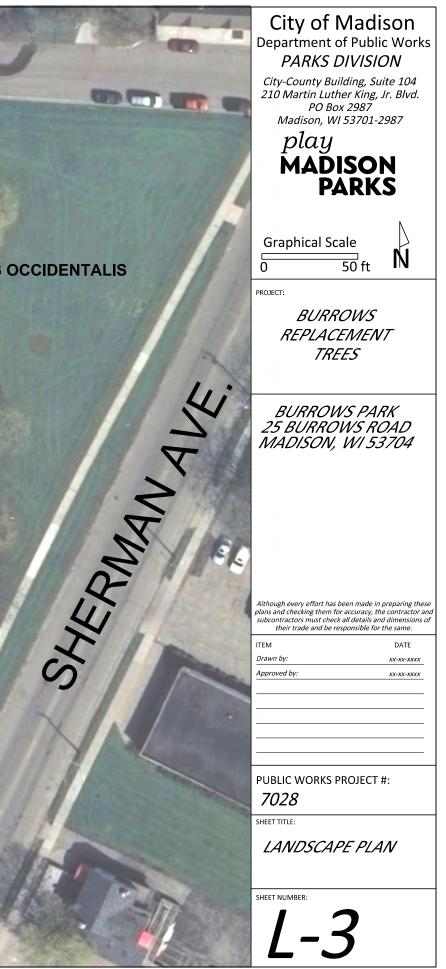


(1) CELTIS OCCIDENTALIS

(1) QUERCUS ALBA

(1) ULMUS 'NEW HORIZON

*M:*|*Maps*|*parks*|*Burrows*|*Landscape*|*Burrows*\_*Landscape\_2013.dgn* 



			PLANT SCHEDULE	
SAN	and the E	450 575 575 575 575 1814972.61 1814972.61 1814972.61 1814972.61	Item	
alter and			Plants	
A THE STATE OF THE STATE			Botanical Name	Common Name
44-			Trees	
			Quercus macrocapra	Bur Oak
	a la la		Quercus muhlenbergii	Chinkapin Oak
			Quercus x shuetii	Schuettes Oak
SLENWAY ST	ENWAY		(3) QUERCUS MACROCARPA	
SAN -			——— (1) QUERCUS x SHUETTEI	
	GLENWAY ST.		(2) QUERCUS MUHLENBERGII	

and some the set of

300

*M:\Maps\parks\Glenway\Landscape\glenway\_landscape\_2013.dgn* 

OPEN GRATE AT END OF

Container	Quantity
B&B	3
B&B	2
B&B	1

Size

2 1/2" Cal.

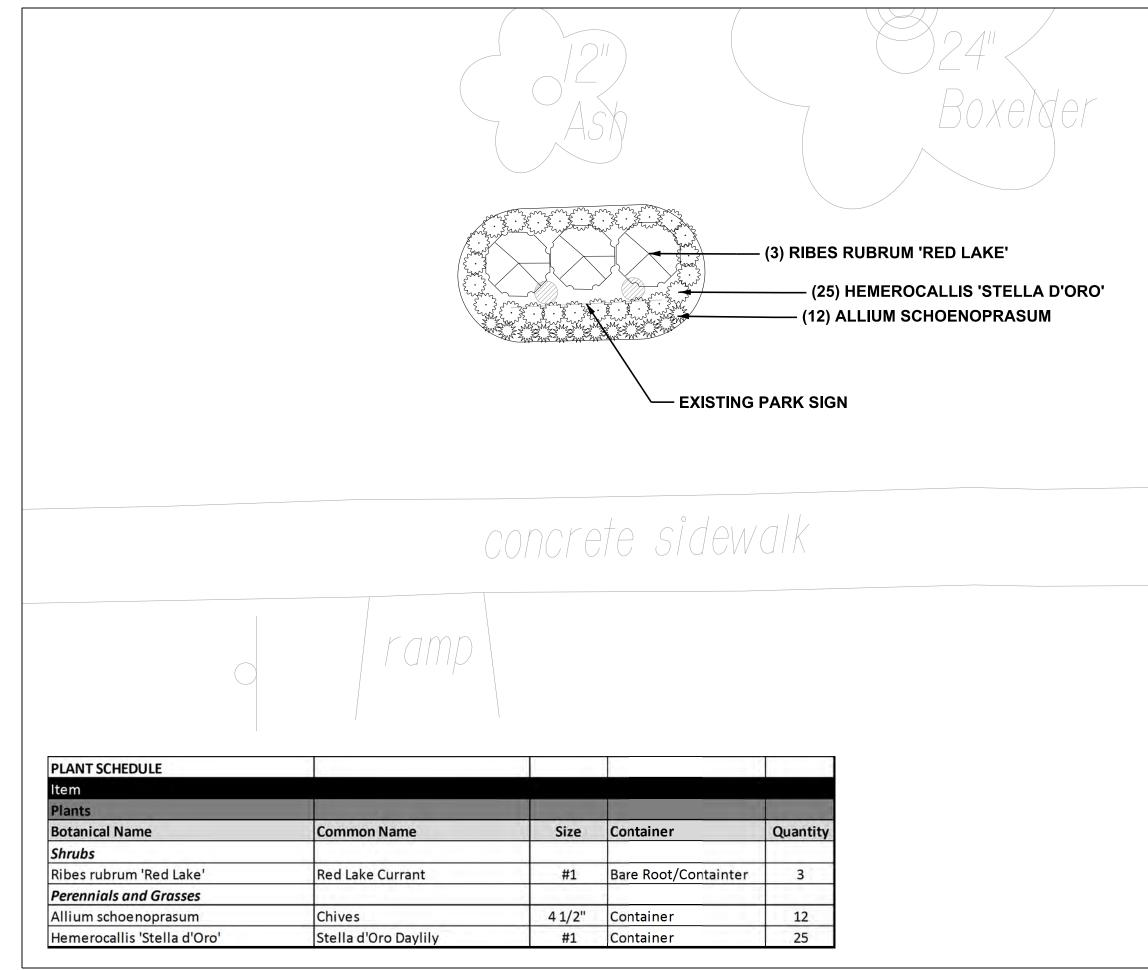
2 1/2" Cal. 2 1/2" Cal.



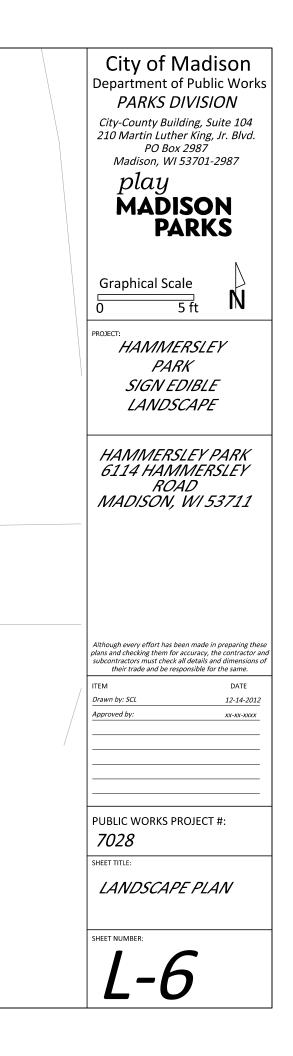
GLENWAY GOLF COURSE



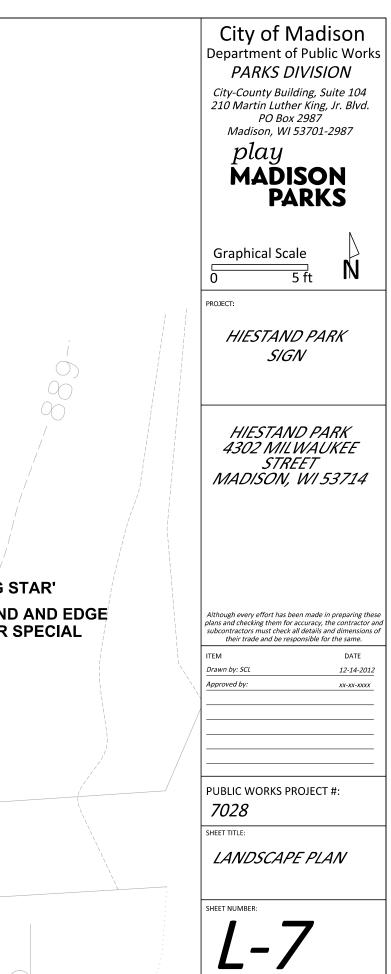
M: |Maps|parks|Glenwood|Landscape|GlenwoodLandscape\_2013.dgn



M:|Maps|parks|Hammersley|Landscape|Hammersley\_Park\_Sign\_2013.dgn




		/				
		/				
Project: Heistand Park		/				
PLANT SCHEDULE						
Item						
Plants	A Brown March 199	I Party and	or other succession of the succession of	/		
Botanical Name	Common Name	Size Contain	er Quantity	<u>,</u> , , , , , , , , , , , , , , , , , ,		
Shrubs				_		
Ribes rubrum 'Pink Champagne'	Pink Champagne Currant	#1 Bare Ro	ot/Container 3	_		· II /
Perennials and Grasses Allium schoenoprasum 'Rising Star'	Dising Star Ornamontal Onian	4 1/2" Contain	er 14	-		$\langle$
ragaria virginiana	Rising Star Ornamental Onion Wild Strawberry	4 1/2" Contain 4 1/2" Contain		-		
lemerocallis 'Stella d'Oro'	Stella d'Oro Daylily	#1 Contain		-		
				_		
						-
				/		
/						- ' / /
/		/				$\sim$ /
<i>i</i>					7 /	$\langle \rangle$
						X
						< //
			and the second second	ma angang ma	/	/
			12 . 35 . 35	· Ze Sharton Shart	(10) HEMEROCALLIS	
/			marker	the second second		/ /
1					<u>}</u> (3) RIBES RUBRUM 'P	'INK CHAMPAGNE' 🏸
					EXISTING PARK SIGN	
i	/				(28) FRAGARIA VIRGI	
	(			Mar and she she she she she	(14) ALLIUM SCHOEN	
	/		ANT AT AT	3 ME JUE JUE JUE JUE JUE JUE		, i
	/		Ļ		EXISTING MULCH/BED TO INCLUDE PROPOSE	: RESHAPE, EXPAND
Í					TO INCLUDE PROPOSE	ED PLANTINGS PER
/					PROVISIONS.	/
/						
	1					j'
081						
- () () /	)		×			ji sa
	/					
		/				
			(			
			i			
					90	
	$\mathcal{O}_{\mathcal{O}}$		~			
	$\mathcal{O}_{\mathcal{O}}$					
						A11
		(			$( \circ \langle .$	4" _



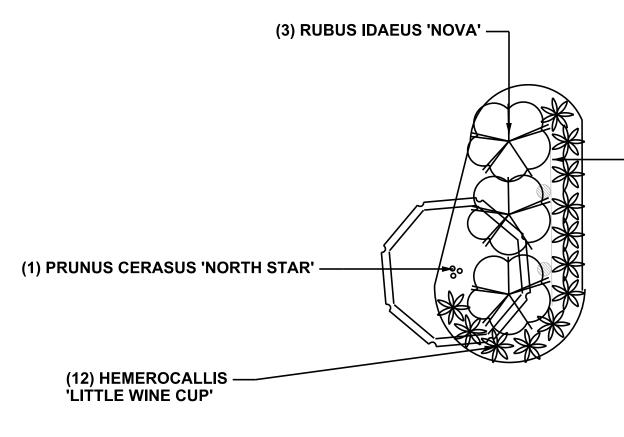


PLANT SCHEDULE			
Item			
Plants			
Botanical Name	Common Name	Size	C
Trees			
Tilia americana 'McSentry'	American Sentry Linden®	2 1/2" Cal.	

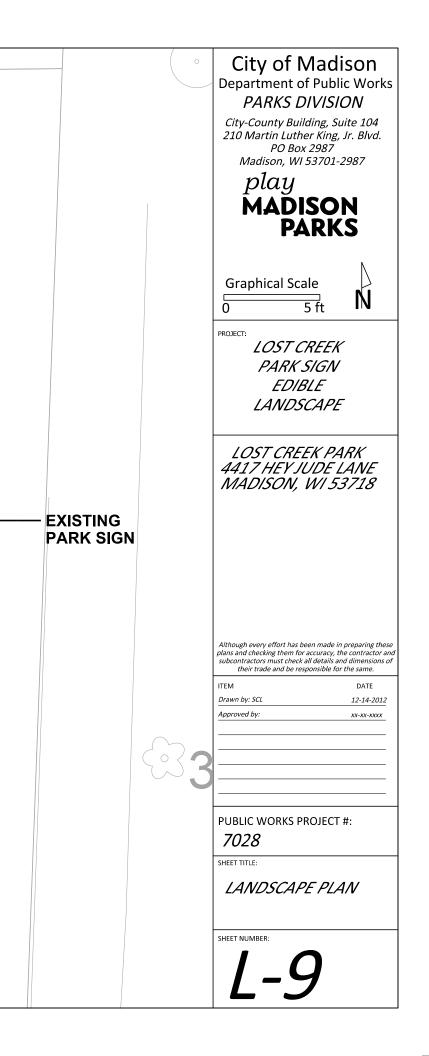
M: |Maps|parks|JamesMadison|Landscaping|JamesMadison\_2013Landscaping.dgn



Project: Lost Creek Park				
PLANT SCHEDULE				
Item				
Plants				
Botanical Name	Common Name	Size	Container	Quantity
Trees				
Prunus cerasus 'North Star'	North Star Dwarf Cherry	1 1/2" Cal.	B&B/Container	1
Shrubs				
Ribes idaeus 'Nova'	Nova Summer Bearing Raspberry	#1	Bare Root/Container	3
Perennials and Grasses				
Hermocallis 'Little Wine Cup'	Little Wine Cup Daylily	#1	Container	12

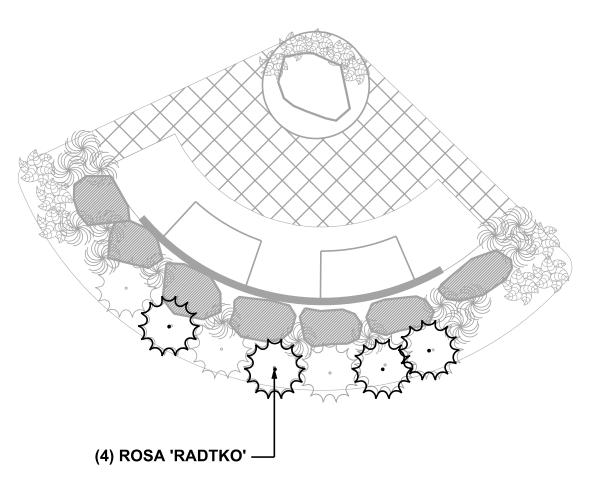






## NOTES:

1. PROPOSED ROSES ARE INTENDED TO REPLACE ROSES THAT WERE INSTALLED IN 2011. CONTRACTOR TO REMOVE THE EXISTING FOUR ROSES THAT HAVE NOT SURVIVED PER BID ITEM 90022 - MARSHALL PARK MULCH, WEED, AND PLANT REMOVAL.

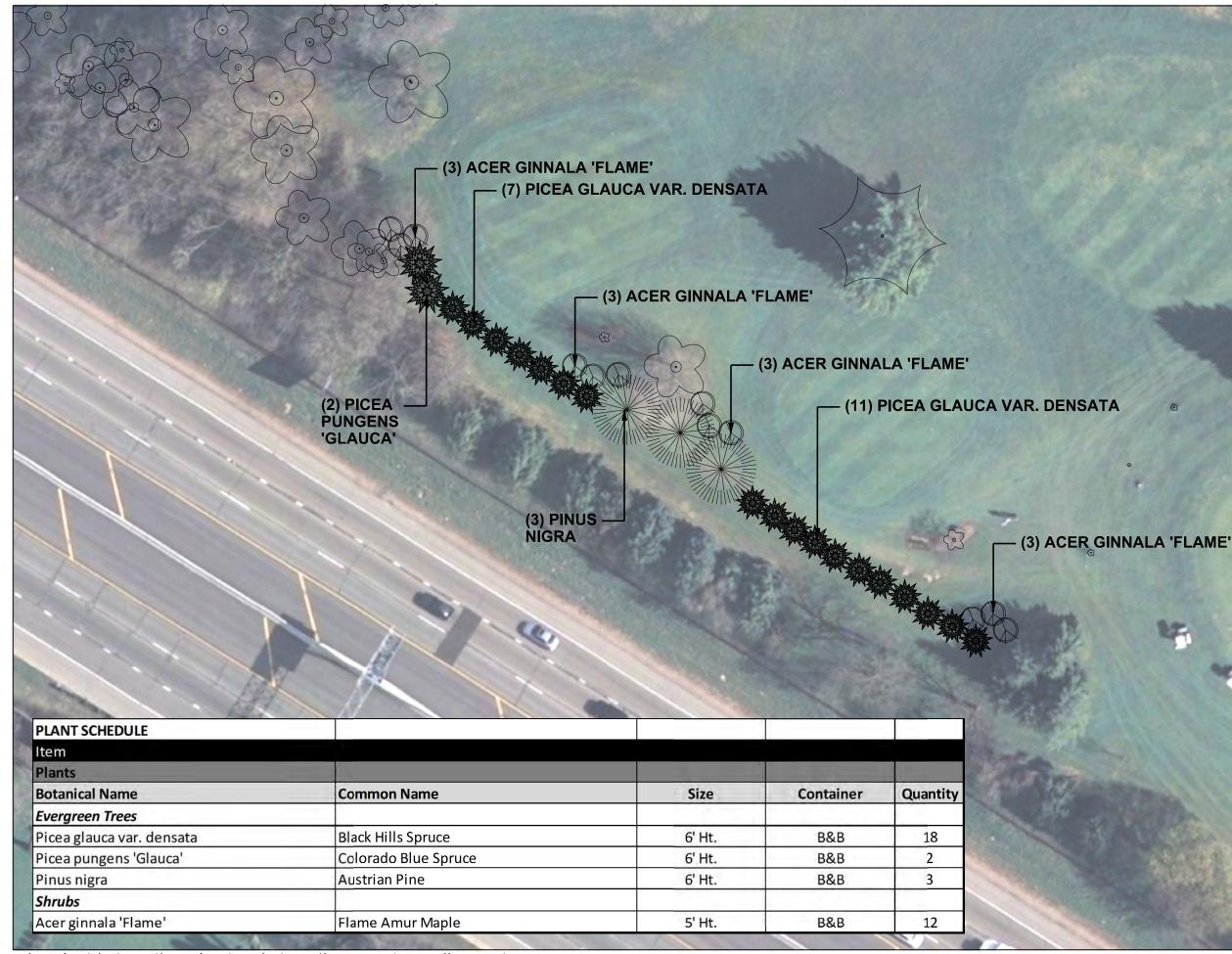


PLANT SCHEDULE				
Item				
Plants			1	
Botanical Name	Common Name	Size	Container	Quantity
Trees				
Rosa 'Radtko'	Double Knock Out Rose	#3	Container	4





*M:\Maps\parks\OdanaGolfCourse\Landscape\OdanaGolfCourse\_LandscapeBuffer\_2013.dgn* 



M: |Maps|parks|OdanaGolfCourse|Landscape|OdanaGolfCourse\_LandscapeBuffer\_2013.dgn







**Graphical Scale** 



PROJECT:

ODANA GOLF COURSE BUFFER SECTION A



Although every effort has been made in preparing these plans and checking them for accuracy, the contractor and subcontractors must check all details and dimensions of their trade and be responsible for the same.

ITEM Drawn by: SCL Approved by:

DATE 12-21-2012

xx-xx-xxxx

PUBLIC WORKS PROJECT #: 7028

SHEET TITLE:

LANDSCAPE PLAN

L-12

SHEET NUMBER:

120000		A LAND AND A REAL PROPERTY AND A		A Statistics	1919 200	The Martin
		PLANT SCHEDULE			1.	
		Item				
		Plants				
		Botanical Name	Common Name	Size	Container	Quantity
		Trees		A second second		
	° white disc	Acer saccarum 'Green Mountain'	Green Mountain Sugar Maple	2 1/2" Cal.	B&B	3
		Evergreen Trees			in the second	11
		Picea glauca var. densata	Black Hills Spruce	6' Ht.	B&B	12
		Picea pungens 'Glauca'	Colorado Blue Spruce	6' Ht.	B&B	9
2		Pinus nigra	Austrian Pine	6' Ht.	B&B	4
00		Pinus strobus	Eastern White Pine	6' Ht.	B&B	3
62 ( )	(3) PICEA PUNGENS 'GLAUCA'	Shrubs				
		Viburnum trilobum	American Cranberry Bush Viburnum	3' Ht.	B&B	3
	° blue disc	Viburnum lantana 'Mohican'	Mohican Wayfaringtree Viburnum	3' Ht.	B&B	7
····	Frank Reduced Strat		Internet in a present a second s	And a second second	. 39	- SAMAGO
+ +	(3) PICEA PUNGI	ENS GLAUCA				
··· +	is and it is a second to be a second	A STATE OF COMPANY AND A STATE OF COMPANY	Service and the service of the			31 mg 200
	+ Commentant of the		The second s		- Freeze	111
1	t to the test of t				a part of the	1.00
	in the color				Aller X	
	(3) PICEA				30	Letter .
100 million	(3) PICEA PUNGENS	(3) VIBURNUM TRILOBUM		Selfies Services	The state of the s	
	'GLAUCA'	(1) VIBURNUM LANTAN	IA 'MOHICAN'			
					S. C. S.	
	the second secon				Section 1	
			ACER SACCARUM 'GREEN MOUNTA	IN'	and all all all all all all all all all al	
	(1) PICEA GLAUCA VAR. DENSATA			ALCONT OF THE	- Alexandre	
				$\frown$	A LEAN AND A LAND	
	(2) DINUIS STOOP		- (3) VIBURNUM LANTANA 'MO	HICAN'	Carl Care an	
	(3) PINUS STROB (2) PICEA GLAUCA VAR. DEI	NSATA				
	(2) FICEA GLAUCA VAN. DE	NOATA	(1) ACER SACCARUM	<b>'GREEN MOUNT</b>	TAIN'	
ALC: NO.	(1) P	INUS NIGRA	OB over			
C. C. C. C. C.				UM LANTANA 'N	OHICAN	
	(2) PICEA GLAUC	A VAR. DENSATA			IOIIIOAN	Support of
		* *				
			Har Har OA			
Contraction of the	(1) PIC	EA GLAUCA VAR. DENSATA		(3) PINUS NIGRA		A LAND
and the second						
The second second		(3) PICEA GLAUCA VAR. DENS.	ATA			
Maple					Y,	
		(3) PICEA GLAUCA VA	R. DENSATA		/	
-			+ the second	M		
A CREAKER			+ 1 1 1 1 1 1 1 1 1 1 1 1 1 1 1 1 1 1 1	- Q Gan? P Gane		
10255 Maring	A REAL PROPERTY AND A REAL			( its )		

M:\Maps\parks\OdanaGolfCourse\Landscape\OdanaGolfCourse\_LandscapeBuffer\_2013.dgn







Ń

PROJECT:

0

ODANA GOLF COURSE BUFFER SECTION B



Although every effort has been made in preparing these plans and checking them for accuracy, the contractor and subcontractors must check all details and dimensions of their trade and be responsible for the same.

DATE

Drawn by: SCL Approved by:

ITEM

12-21-2012 xx-xx-xxxx

Minue?

-----

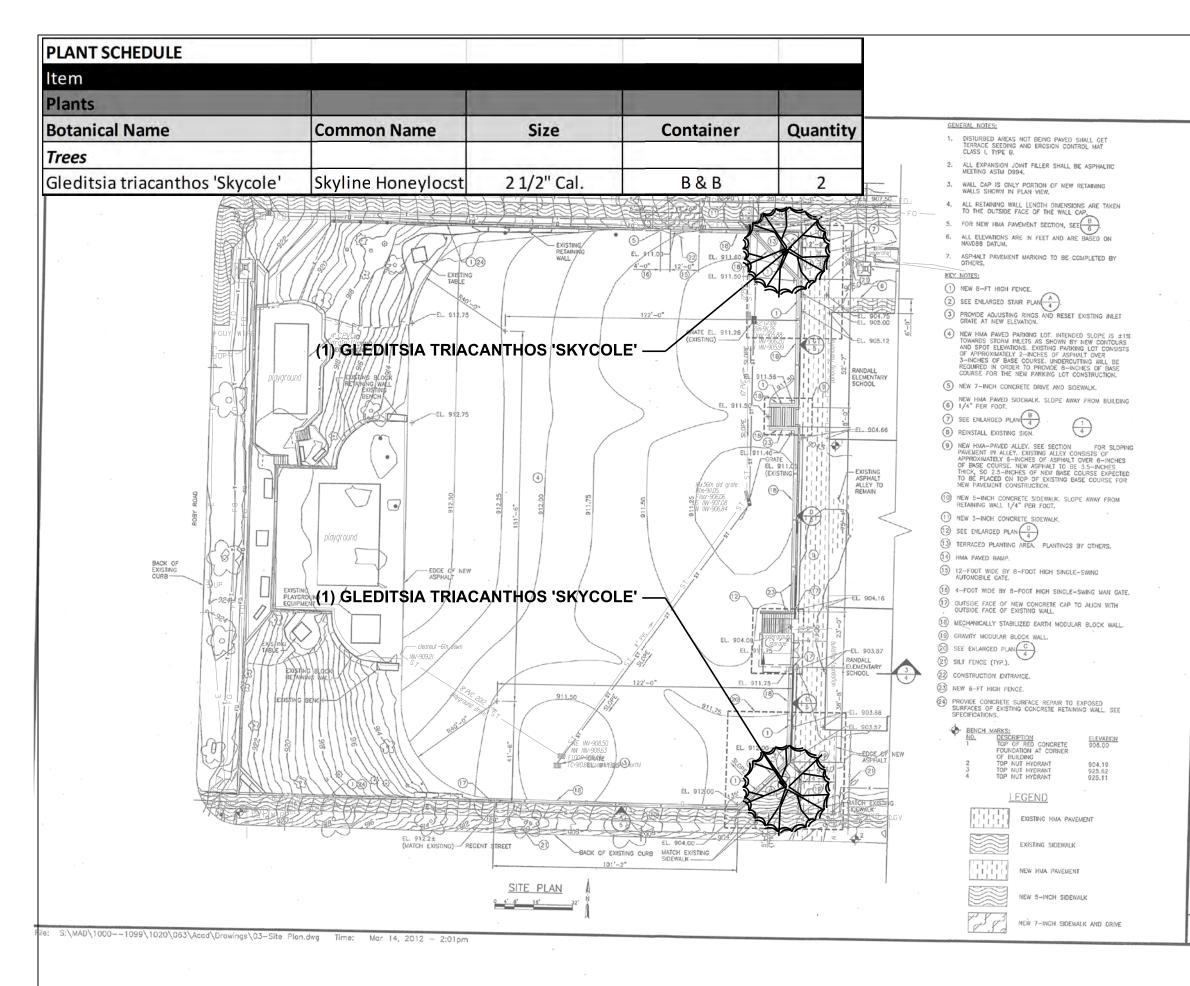
PUBLIC WORKS PROJECT #: 7028

SHEET TITLE:

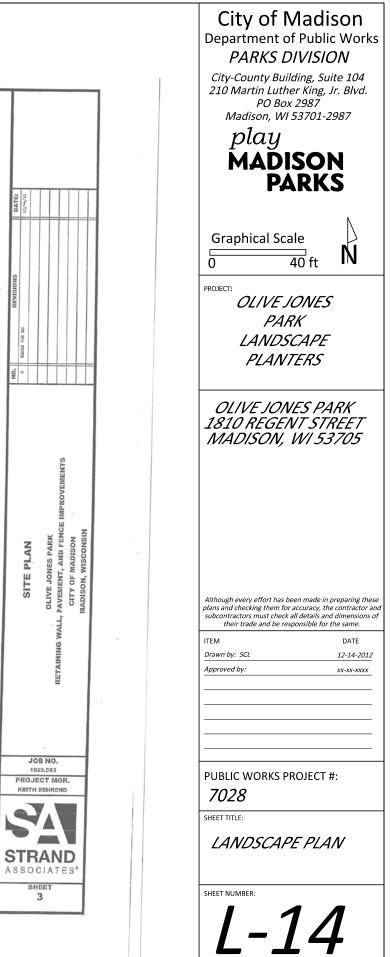
LANDSCAPE PLAN

*L-13* 

SHEET NUMBER:

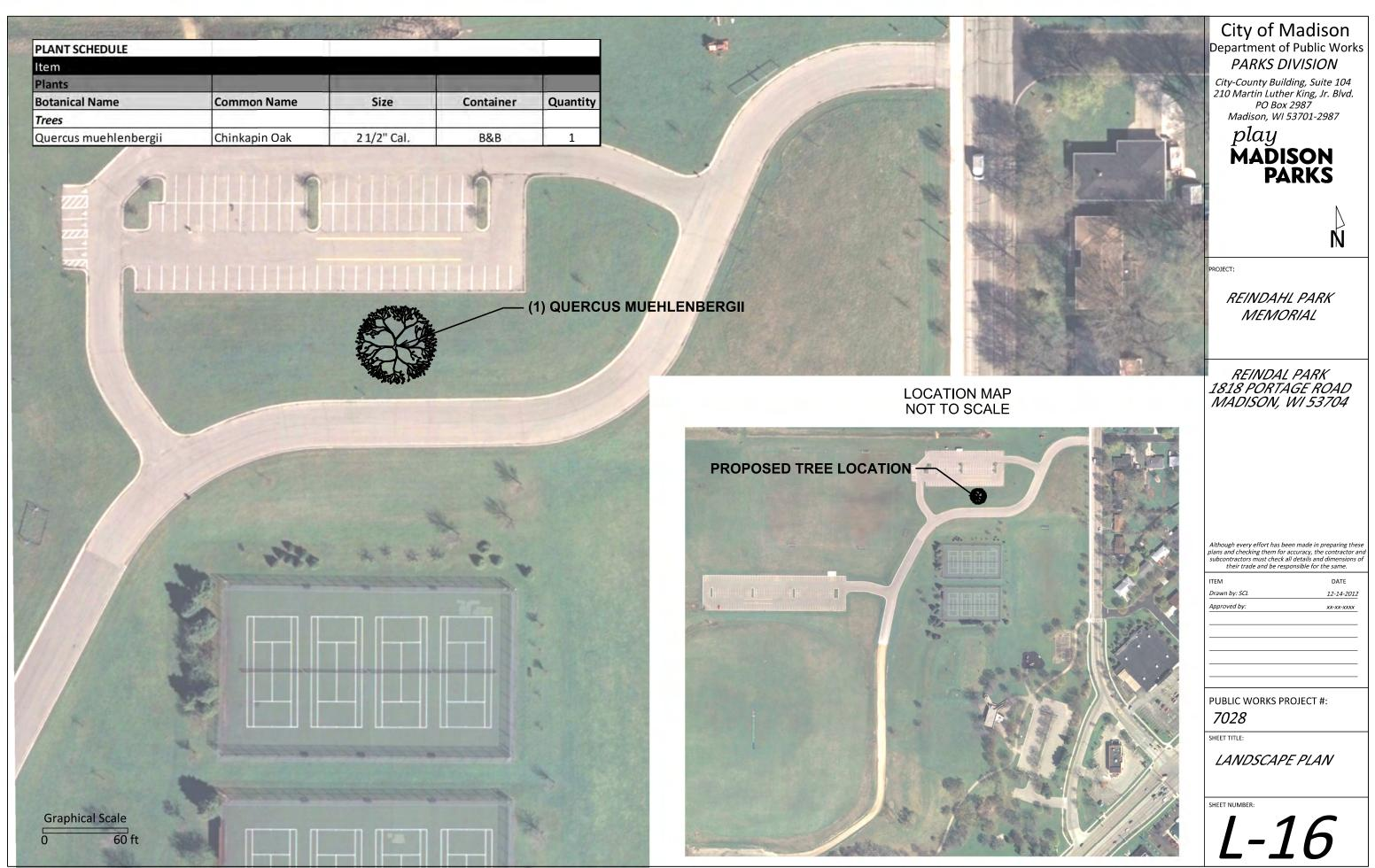


## M: |Maps|parks|OliveJones|Landscape|OliveJones Landscape2013.dgn

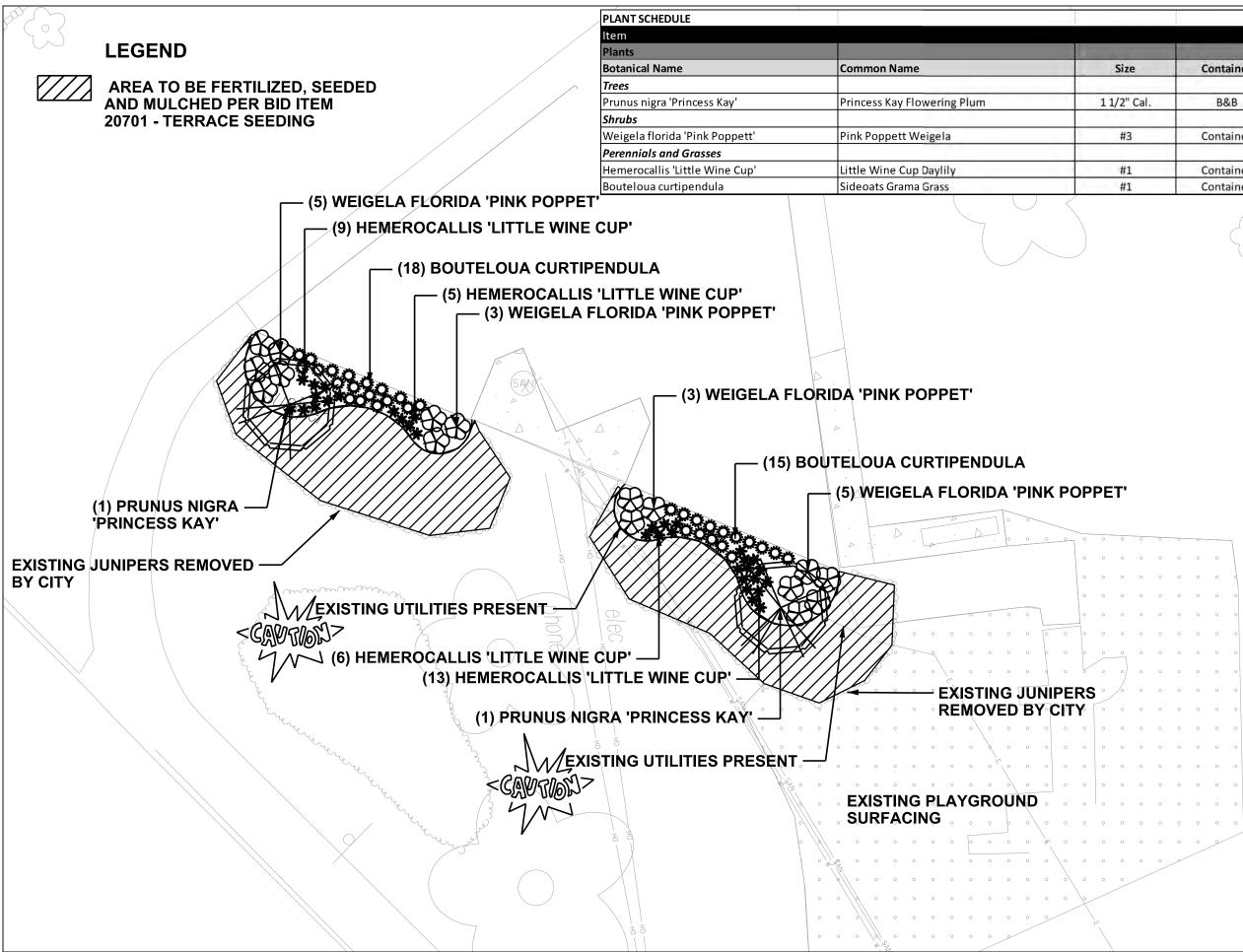




M: |Maps|parks|Paunack|Landscape|PaunackPark\_Landscape2013.dgn

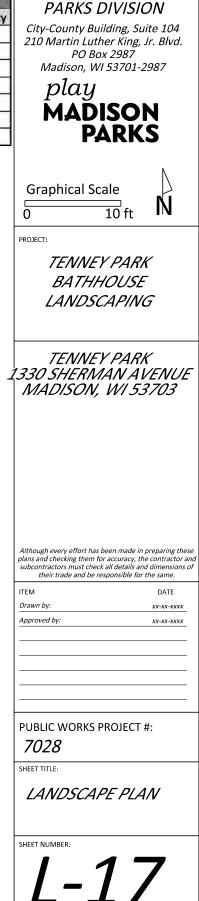


M: |Maps|parks|Reindahl|Landscaping|ReindahlParkMemorial\_2013.dgn



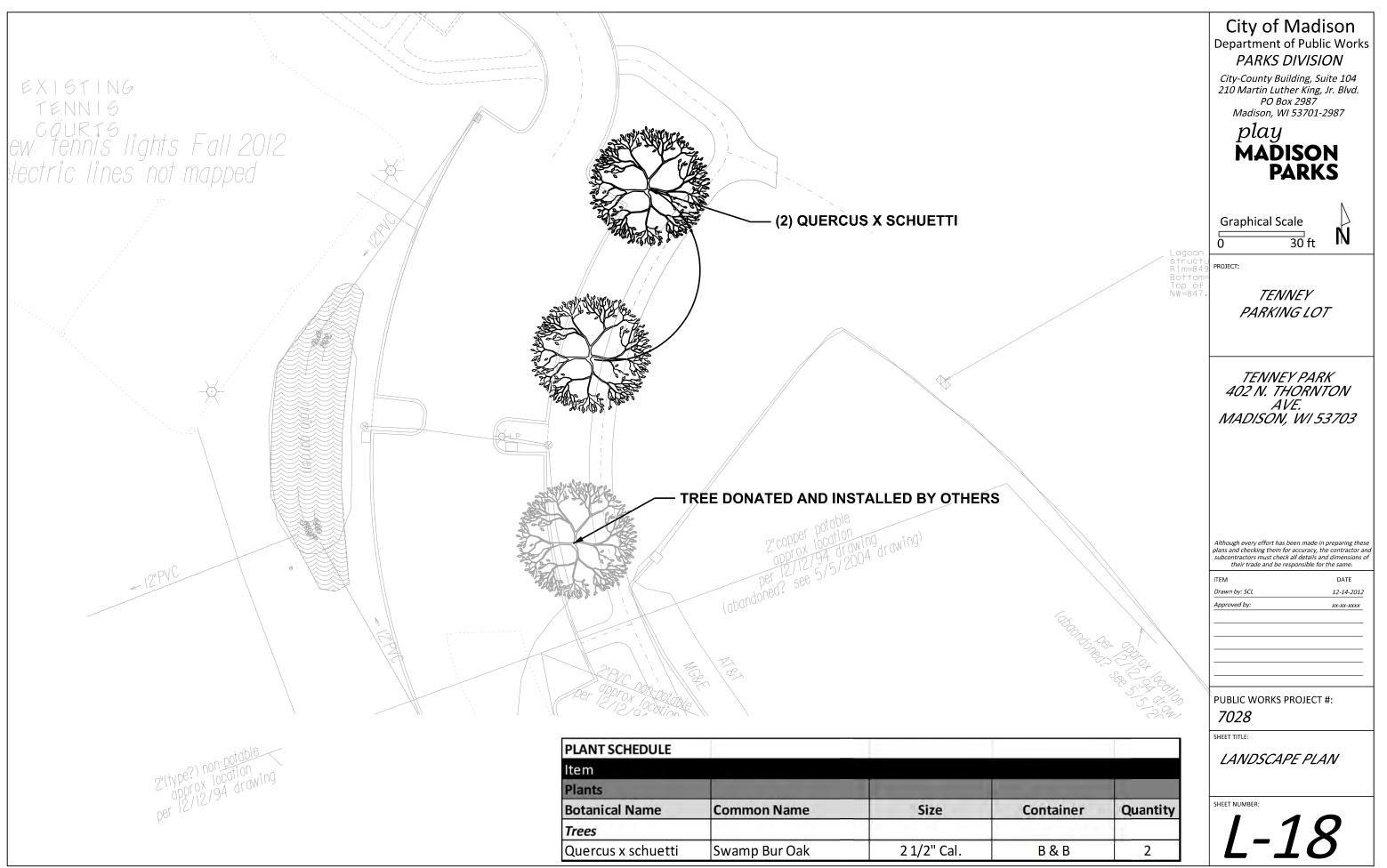
M: Maps parks Tenney Landscaping Tenney 2013 Landscape.dgn

-	Container	Quantity
Cal.	B&B	2
	Container	16
	Container	33
	Container	33



City of Madison

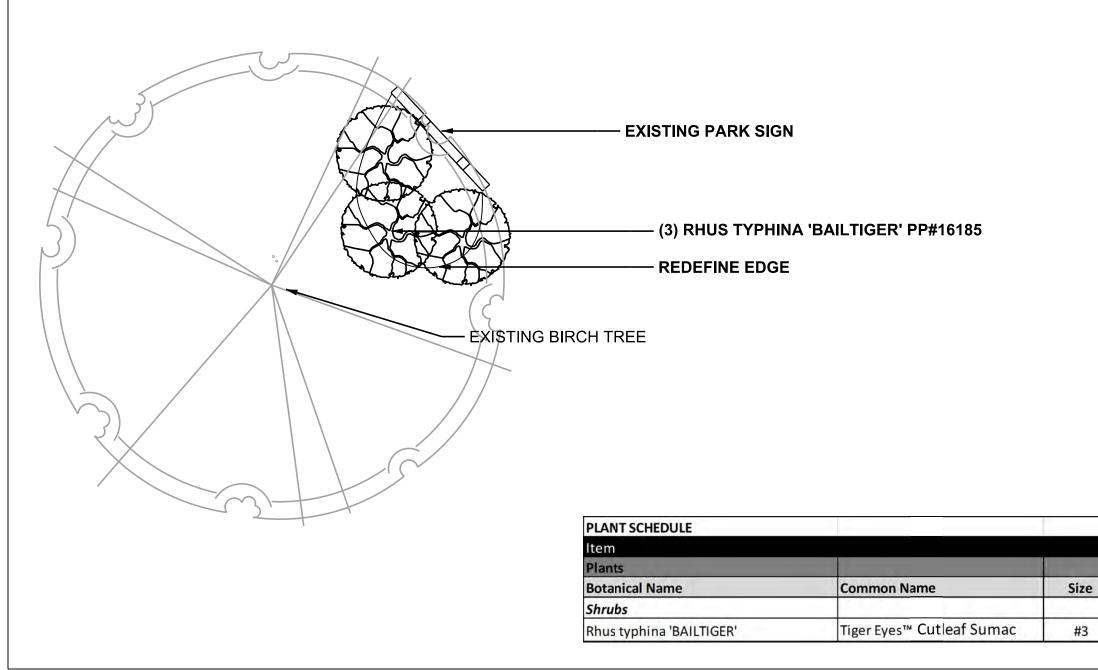
Department of Public Works



M:|Maps|parks|Tenney|Landscaping|6854 Parking Lot Landscaping.dgn



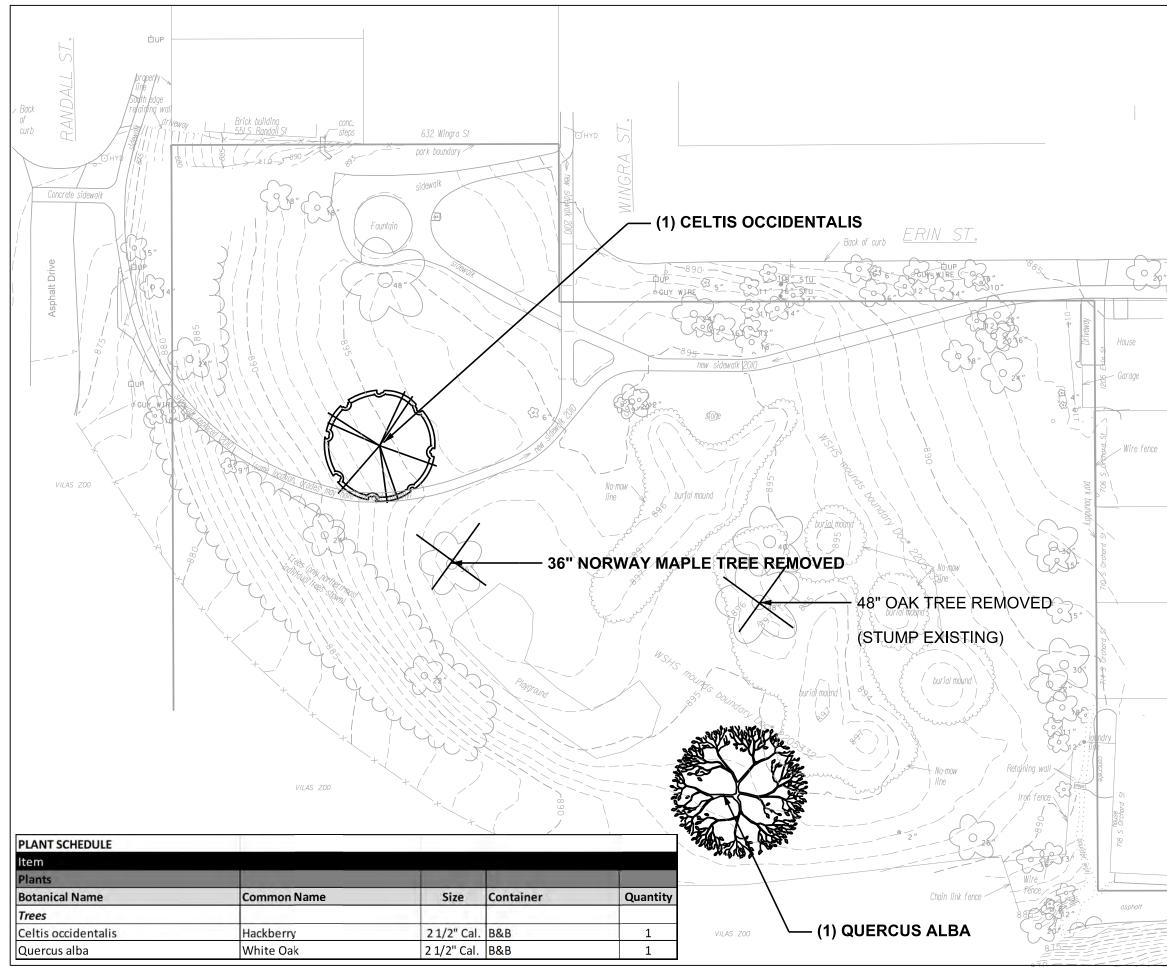
*M:\Maps\parks\Thut\Landscape\Thut\_Landscape\_2013.dgn* 





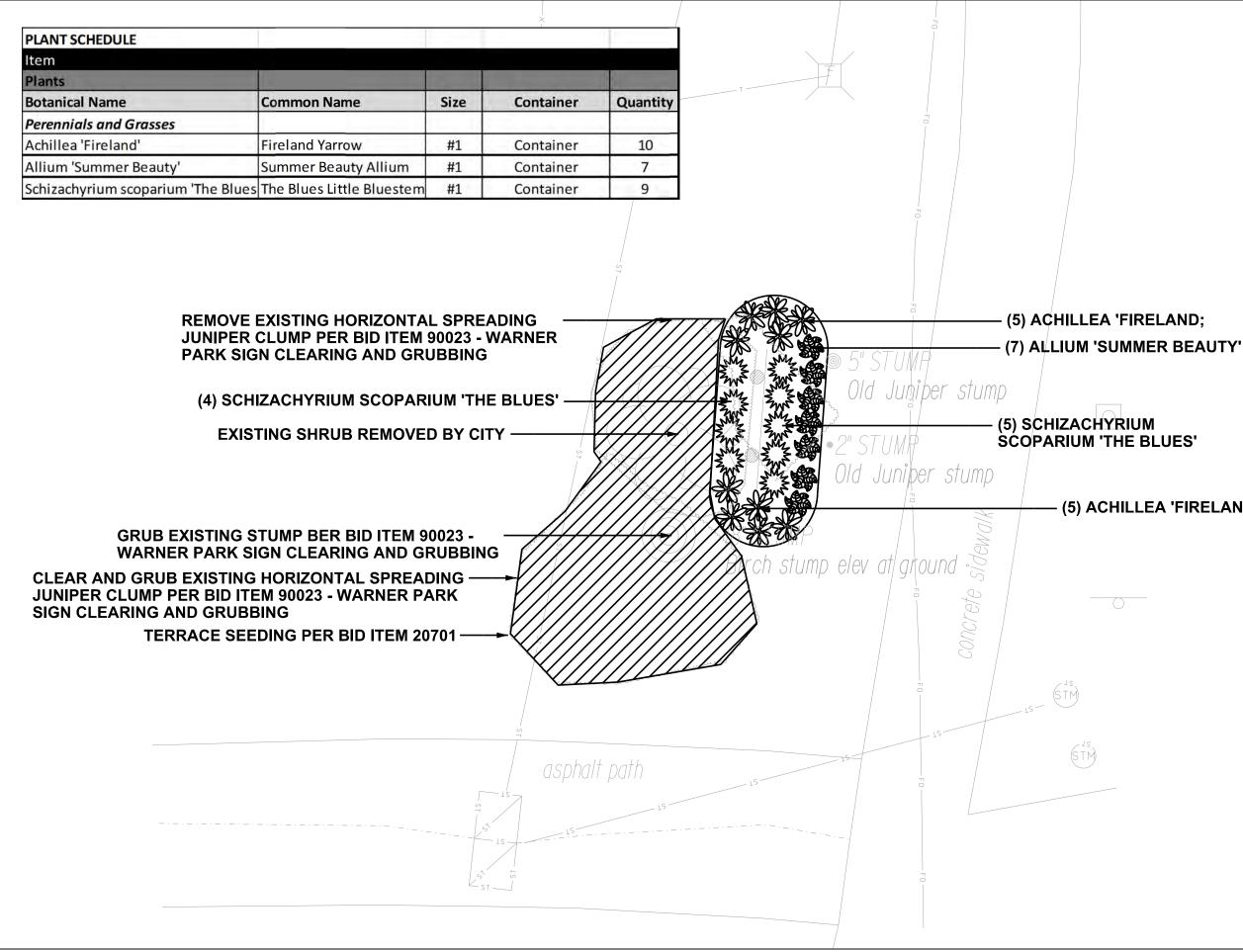
-	
Container	Quantity
Container	3

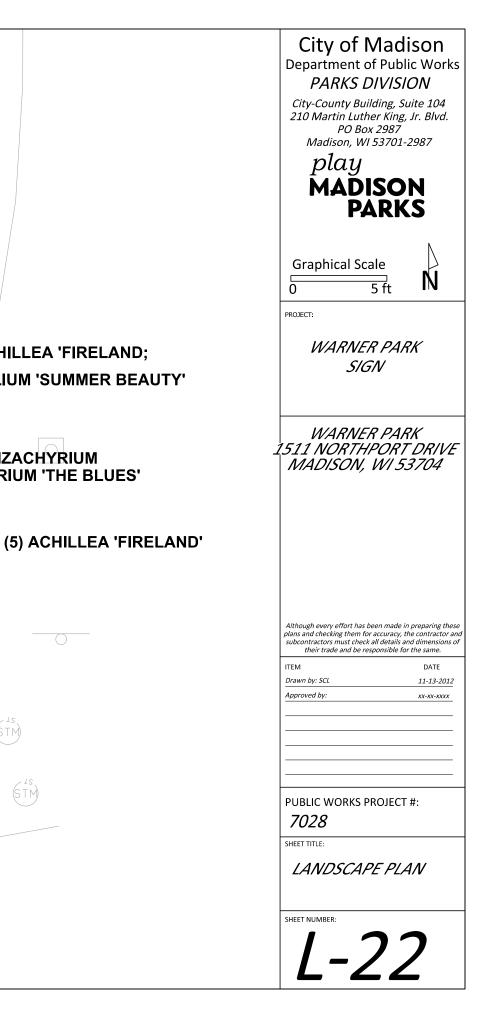
#3



M:|Maps|parks|Vilas|Landscape|VilasDinosaurPark\_Landscape\_2013.dgn

	City of Madison Department of Public Works PARKS DIVISION City-County Building, Suite 104 210 Martin Luther King, Jr. Blvd. PO Box 2987 Madison, WI 53701-2987 play MADISON PARKS
⊖ <del>GUY-@IRD</del> UP	Graphical Scale
	PROJECT: VILAS PARK TREE PLANTINGS
	VILAS PARK 700 WINGRA STREET MADISON, WI 53711
	Although every effort has been made in preparing these plans and checking them for accuracy, the contractor and subcontractors must check all details and dimensions of their trade and be responsible for the same.   ITEM DATE   Drawn by: xx-xx-xxxx   Approved by: xx-xx-xxxx
	PUBLIC WORKS PROJECT #: 7028 SHEET TITLE: LANDSCAPE PLAN
sidewark asplx	sheet number: L-21





PLANT SCHEDULE				
Item				
Plants		Tora T		+LP
Botanical Name	Common Name	Size	Container	Quantity
Trees		1.1.1	5	
Quercus bicolor	Swamp White Oak	2 1/2" Cal.	B&B	1

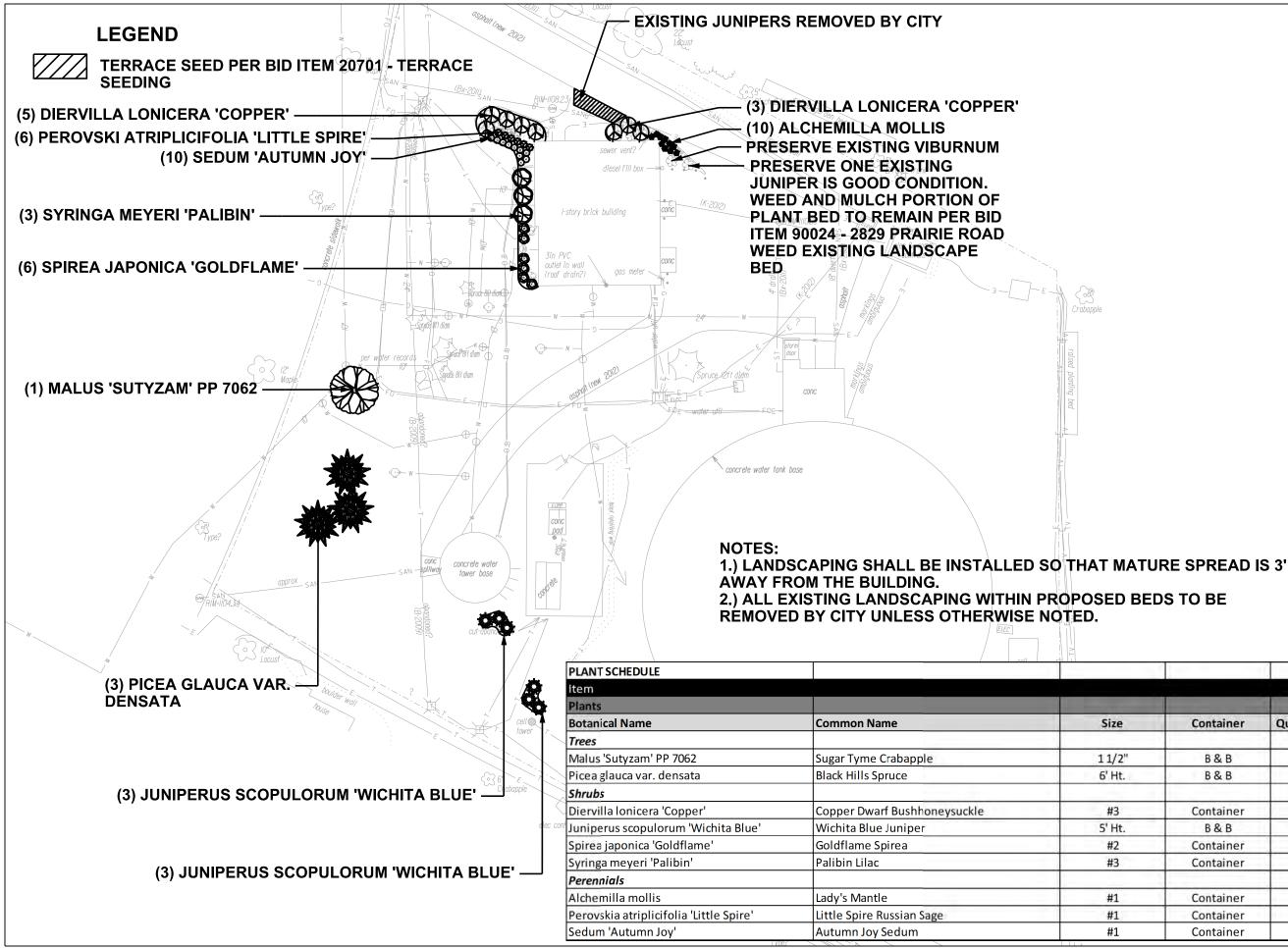
- (1) QUERCUS BICOLOR

LOCATION MAP NOT TO SCALE

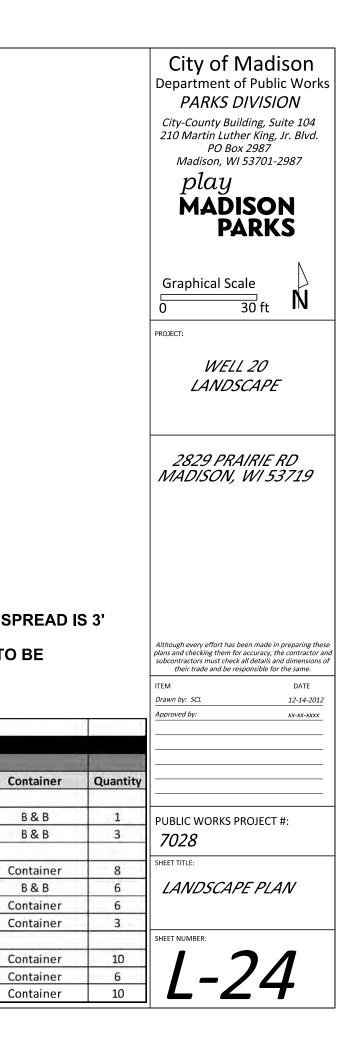


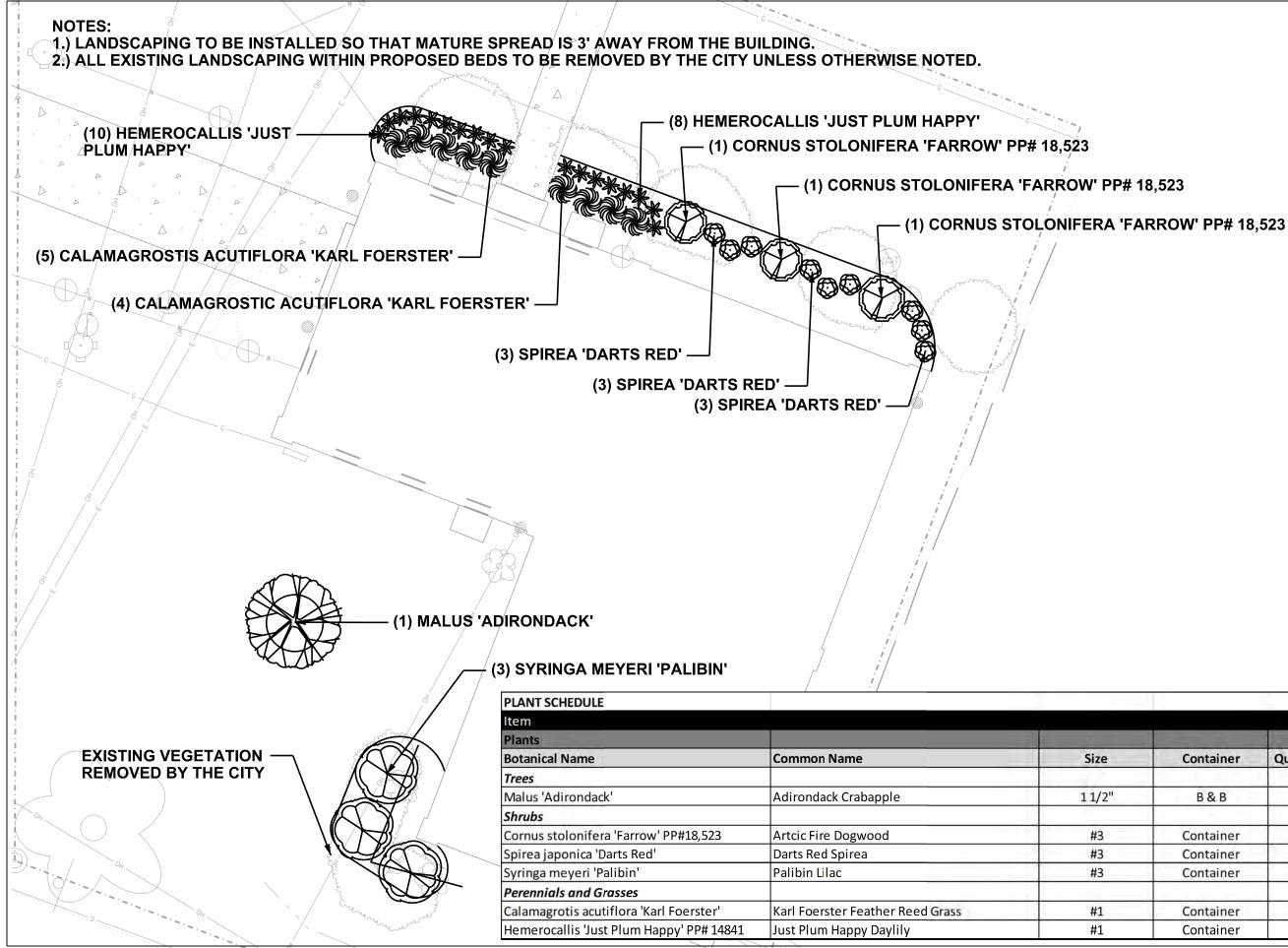
M:|Maps|parks|Warner|Landscaping|WarnerParkMemorial\_2013.dgn





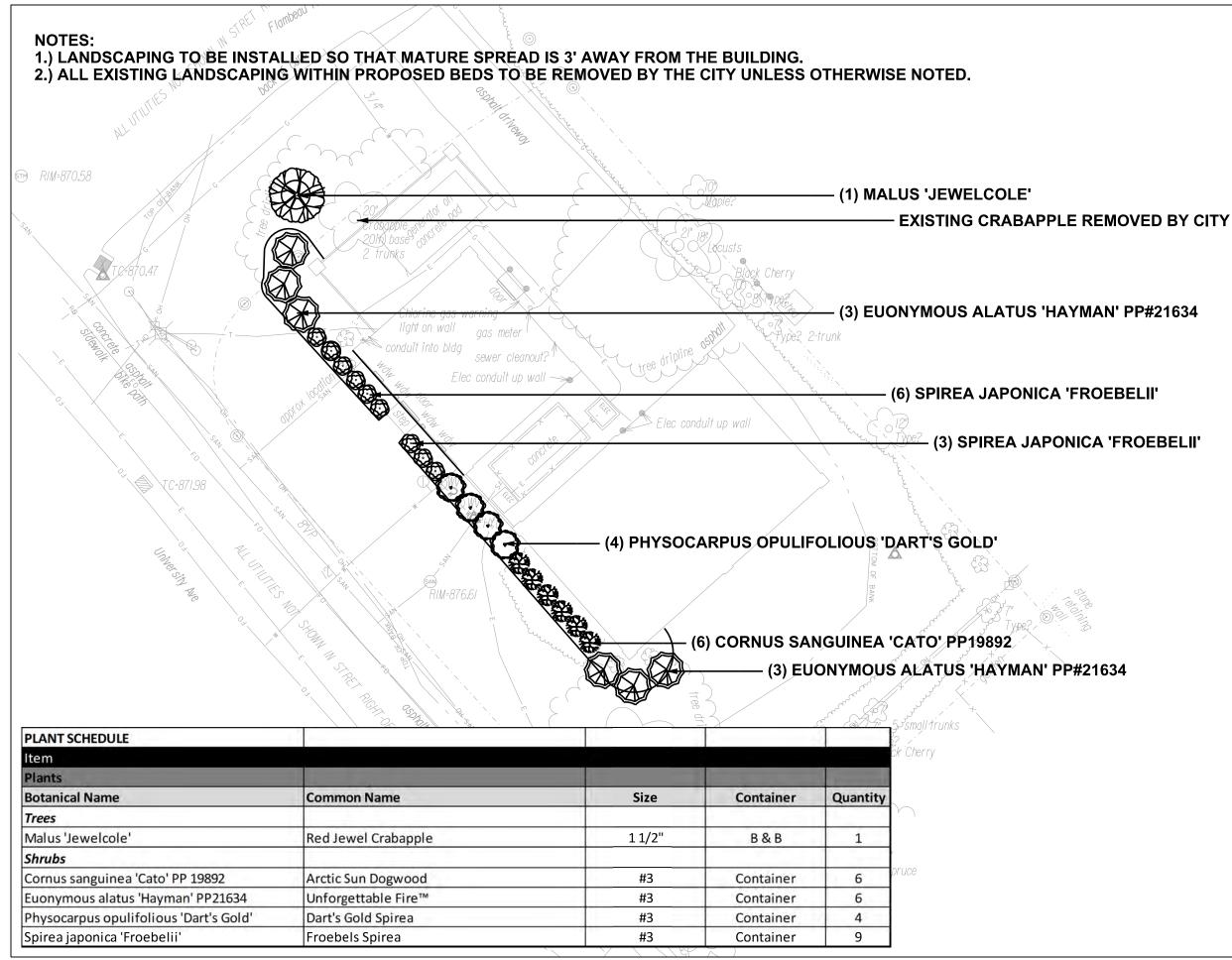
F:|Paroot|Planning|Water Utility Projects|2829 Praire Road|2929Prairie\_LandscapePlan.dgn



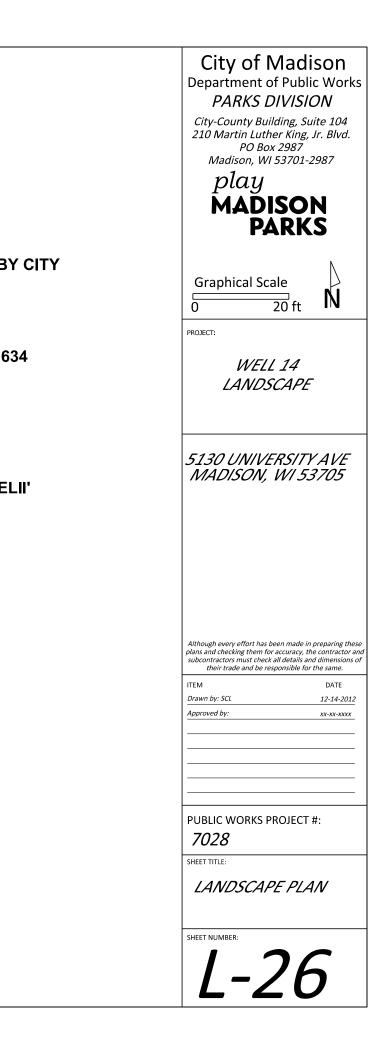


F:|Paroot|Planning|Water Utility Projects|2757 University|WaterUtility\_Well6\_2757 University.dgn

City of Madison Department of Public Works PARKS DIVISION City-County Building, Suite 104 210 Martin Luther King, Jr. Blvd. PO Box 2987 Madison, WI 53701-2987 play MADISON PARKS **Graphical Scale** N  $\begin{bmatrix} \\ 0 \end{bmatrix}$ 10 ft PROJECT: WELL 6 LANDSCAPING WELL 6 2757 UNIVERSITY AVE. MADISON, WI 53705 Although every effort has been made in preparing these plans and checking them for accuracy, the contractor and subcontractors must check all details and dimensions o their trade and be responsible for the same. DATE ITEM Drawn by: SCL 12-14-2012 Approved by. xx-xx-xxx Container Quantity PUBLIC WORKS PROJECT #: 7028 **B&B** 1 SHEET TITLE: LANDSCAPE PLAN Container 3 9 Container 3 Container SHEET NUMBER: 1-25 9 Container 18 Container



F:|Paroot|Planning|Water Utility Projects|5130 University|5130University\_Landscape2013.dgn





M: |Maps|parks|Waunona|Landscape|WaunonaParkMemorial\_2013.dgn