Madison, Wisconsin

TITLE

OVERALL SITE PLAN

WATER PLAN & PROFILES WATER SYSTEM IMPACT PLAN

INDEX OF SHEETS

SHEET NO. 1

SHEET NO. WI

SHEET NO. W4

SHEET NO. W5

SHEET NO. W2-W3

# CITY OF MADISON

# MADISON WATER UTILITY DEPARTMENT OF PUBLIC WORKS PLAN OF PROPOSED IMPROVEMENT

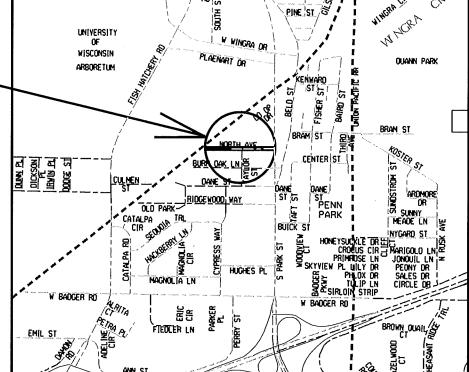
# NORTH AVE WATER MAIN EXTENSION

CITY PROJECT NO. 10435 MUNIS NO. 10435-86-130 CITY CONTRACT NO. 7537

S PARK STREET TO WEST END

Madison Water Utility CONSTRUCTION: PROJECT LOCATION

WATER ESTIMATE OF MATERIALS & DETAILS




BY THE COMMON COUNCIL OF MADISON, WISCONSIN

 $\begin{array}{ccc} \textit{PUBLIC} & \textit{IMPROVEMENT} & \textit{PROJECT} \\ \textit{APPROVED} & \end{array}$ 

PUBLIC IMPROVEMENT DESIGN APPROVED BY:

WATER DESIGNED BY:

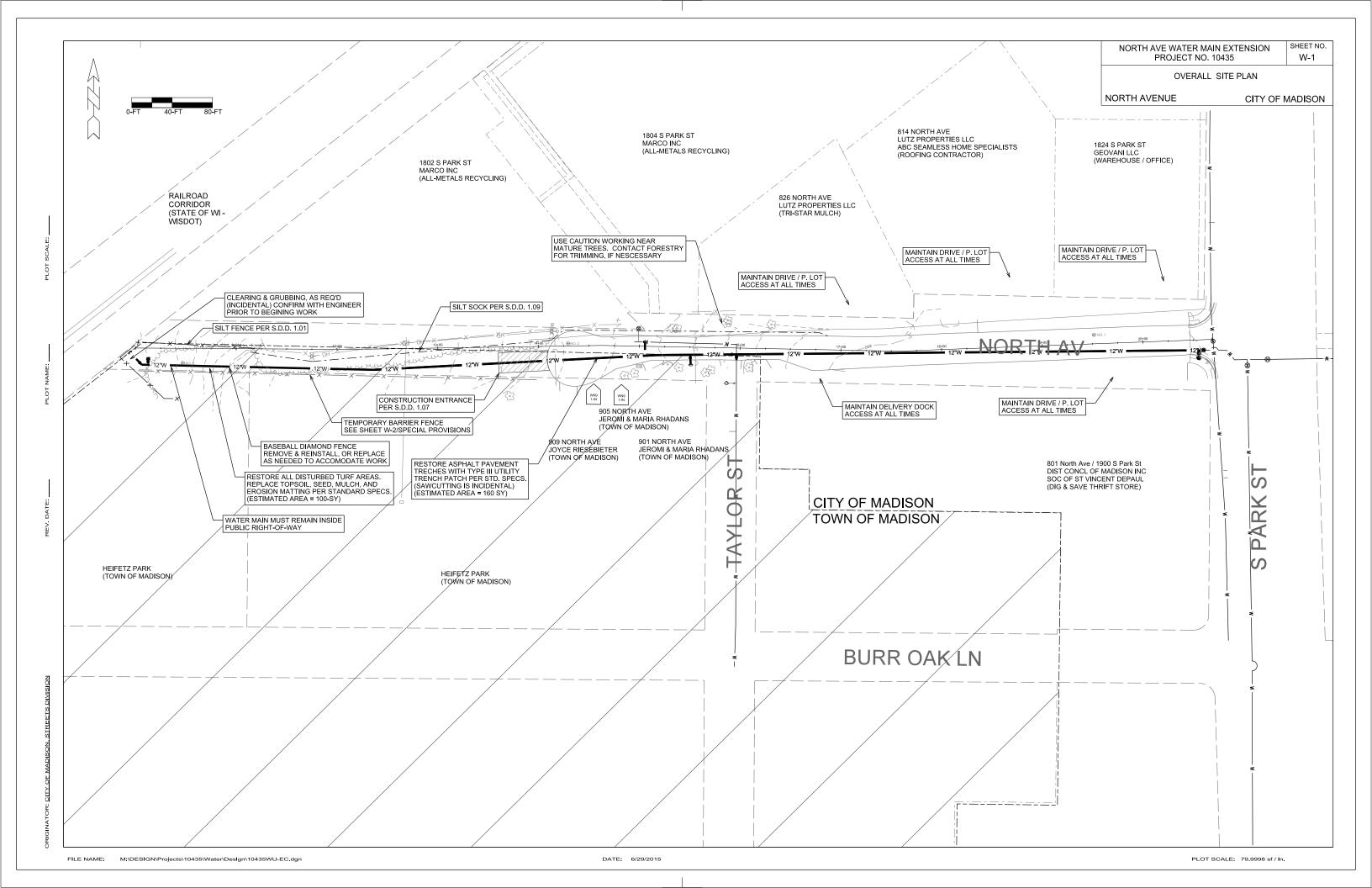
JUNE 16, 2015

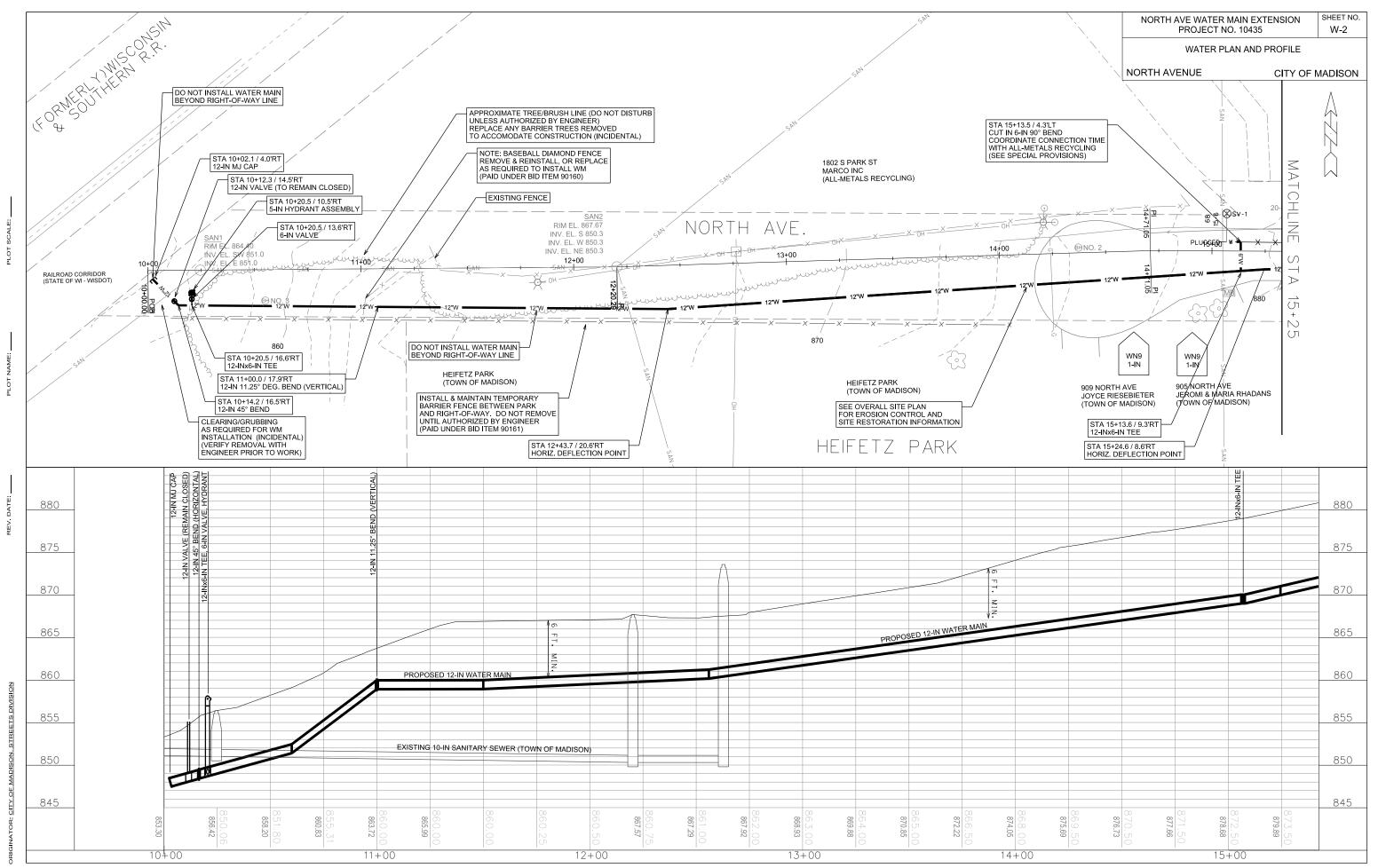


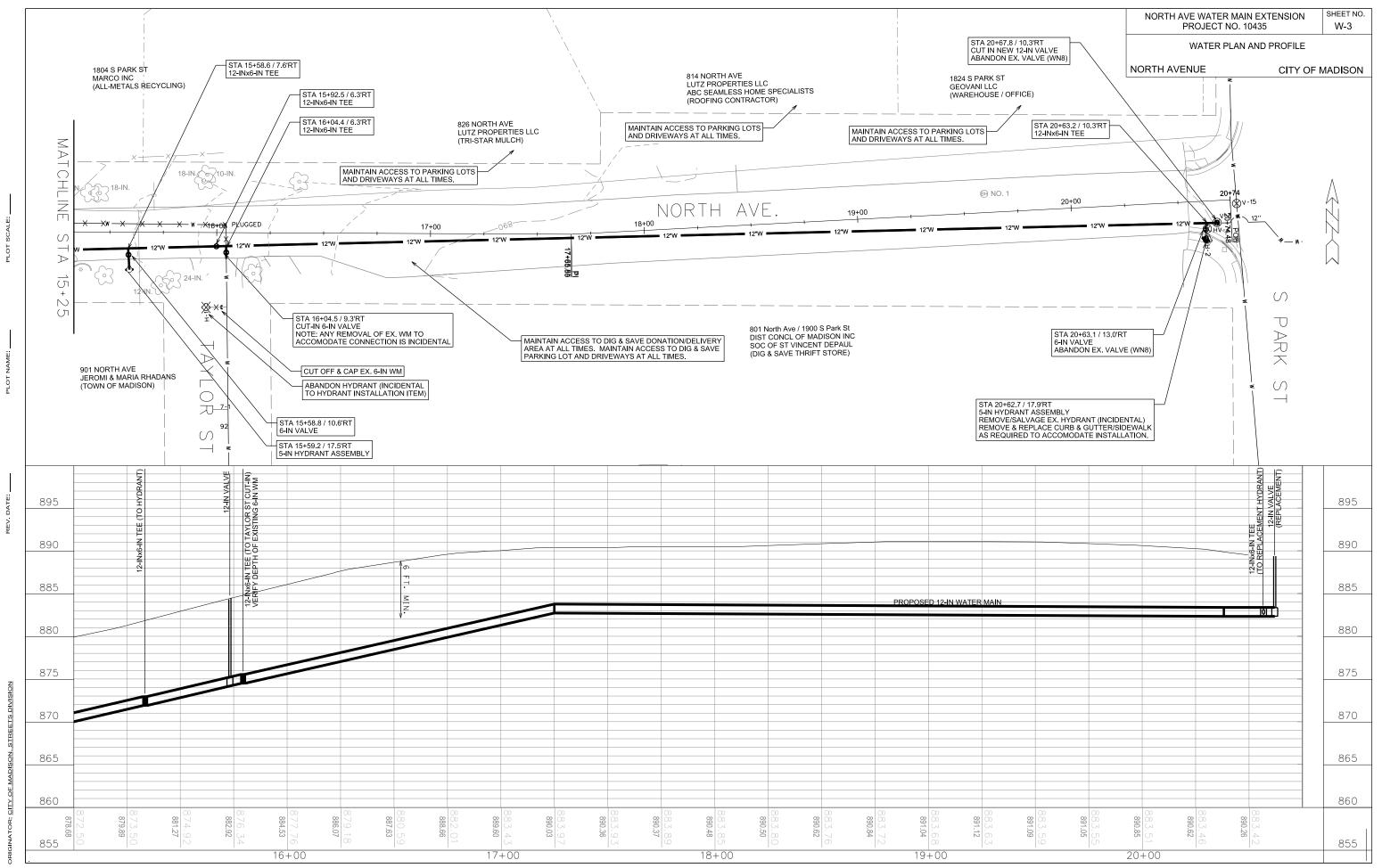
CONVENTIONAL SIGNS FIELD VERIFY ALL UTILITY LOCATIONS STORM SEWER SANITARY SEWER WATEROVERHEAD ELECTRIC POWER POLE ADA COMPLIANT RAMP W DETECTABLE WARNING FIELD COMBUSTIBLE FLUIDS

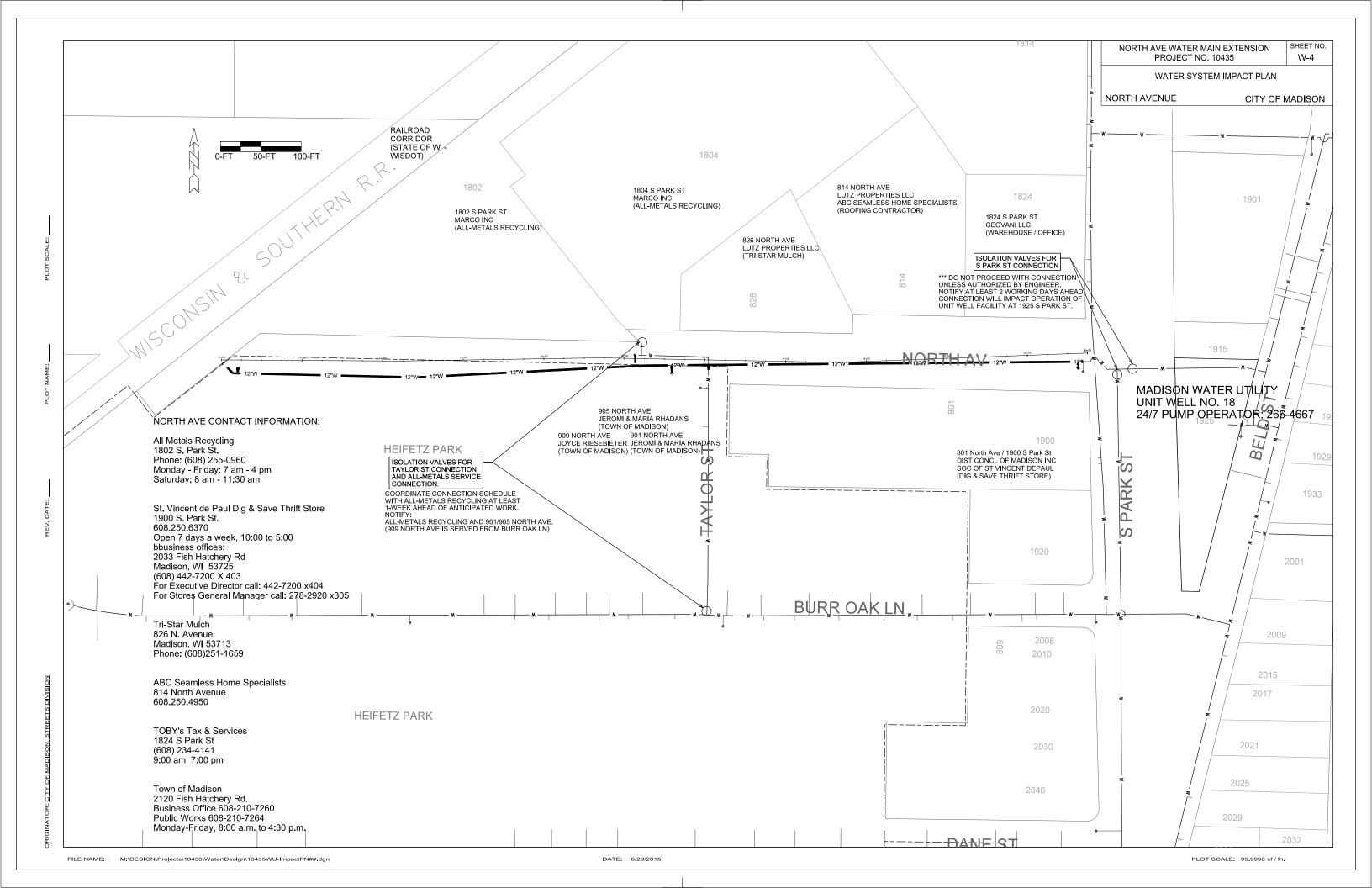
FILE NAME: M:\DESIGN\Projects\10435\Water\Design\10435\WU-TitleSht.dgr

DATE: 6/25/2015









- 2. VERIFY SIZE OF EXISTING WATER SERVICES AND RECONNECT SERVICES AS INDICATED.
- 3. MINIMIZE DISRUPTION OF SERVICE TO EXISTING CUSTOMERS. NOTIFY PER CONTRACT REQUIREMENTS OF ANY PLANNED WATER OUTAGE.
- 4. THE EXISTING UTILITIES SHOWN ON THIS PLAN REPRESENT THE BEST INFORMATION AVAILABLE TO THE WATER UTILITY AT THE TIME OF PLAN PREPARATION. CONTRACTOR IS RESPONSIBLE FOR HAVING EACH UTILITY LOCATED PRIOR TO COMMENCING WORK.

DISCLAIMER NOTE:
UTILITY LOCATIONS SHOWN ARE APPROXIMATE
ONLY. IT SHALL BE THE CONTRACTOR'S
RESPONSIBILITY TO DETERMINE THE EXACT
HORIZONTAL AND VERTICAL LOCATION OF ALL
EXISTING UNDERGROUND AND OVERHEAD
UTILITIES PRIOR TO COMMENCING WORK.

WN1 REPLACE THE EXISTING LEAD SERVICE WITH A NEW COPPER SERVICE.

WN2 EXTEND AND RECONNECT THE EXISTING COPPER SERVICE TO THE NEW WATER MAIN.

WN3 EXISTING SERVICE TO BE ABANDONED WHEN THE WATER MAIN IS CUT OFF.

WN4 DISCONNECT FROM THE OLD WATER MAIN AND RECONNECT THE EXISTING COPPER WATER SERVICE LATERAL TO THE NEW WATER MAIN.

WN5 RELOCATE THE EXISTING FIRE HYDRANT.

WN6 ABANDON WATER VALVE ACCESS STRUCTURE.

WN7 FURNISH AND INSTALL THE NEW TOP SECTION FOR THE WATER ACCESS STRUCTURE.

WN8 ABANDON THE VALVE BOX.

WN9 FURNISH THE DITCH, COMPACTION, AND ALL MATERIALS AND LABOR FOR THE INSTALLATION OF NEW SERVICE LATERAL.

WN10 REMOVE AND SALVAGE EXISTING HYDRANT

WN11 REPLACE THE EXISTING COPPER SERVICE WITH A COPPER SERVICE

NORTH AVE WATER MAIN EXTENSION PROJECT NO. 10435

WATER ESTIMATE OF MATERIALS

CITY OF MADISON

SHEET NO.

W-5

TO OBTAIN LOCATION OF PARTICIPANTS' UNDERGROUND FACILITIES BEFORE YOU DIG IN WISCONSIN

CALL DIGGERS HOTLINE
TOLL FREE
811 OR 1-800-242-9511
FAX-A-LOCATE 1-800-339-3860
TDD (FOR HEARING IMPAIRED) 1-800-542-2289

WIS. STATUTE 182.0175 (1974)
REQUIRES MIN. OF 3 WORK DAYS
NOTICE REFORE YOU EXCAVATE



UTILITIES PRIOR TO COMMENCING WORK.

### ESTIMATE OF MATERIALS SUPPLIED BY CONTRACTOR:

ESTIMATE OF MATERIALS IS FOR INFORMATION ONLY. ENGINEER DOES NOT GUARANTEE ACCURACY OF MATERIAL TAKE-OFF.

45-FT - 6-IN PIPE 1,080-FT - 12-IN PIPE

1,250-FT - POLYWRAP

4 - 6-IN VALVE & BOX 3 - 12-IN VALVE & BOX

1 - 6-IN 90° BEND

1 - 12-IN 11.25° BEND 1 - 12-IN 45° BEND

. .......

1 - 6-IN MJ CAP 1 - 12-IN MJ CAP

5 - 12-INx6-IN TEE

3 - 5-IN HYDRANT

2-IN STYROFOAM INSULATION (AS REQUIRED) COPPER SERVICE TUBING/COUPLINGS (AS REQUIRED) HYDRANT OR VALVE BOX RISERS/EXTENSIONS (AS REQUIRED)

### ESTIMATE OF MATERIALS SUPPLIED BY CITY:

ESTIMATE OF MATERIALS IS FOR INFORMATION ONLY. ENGINEER DOES NOT GUARANTEE ACCURACY OF MATERIAL TAKE-OFF.

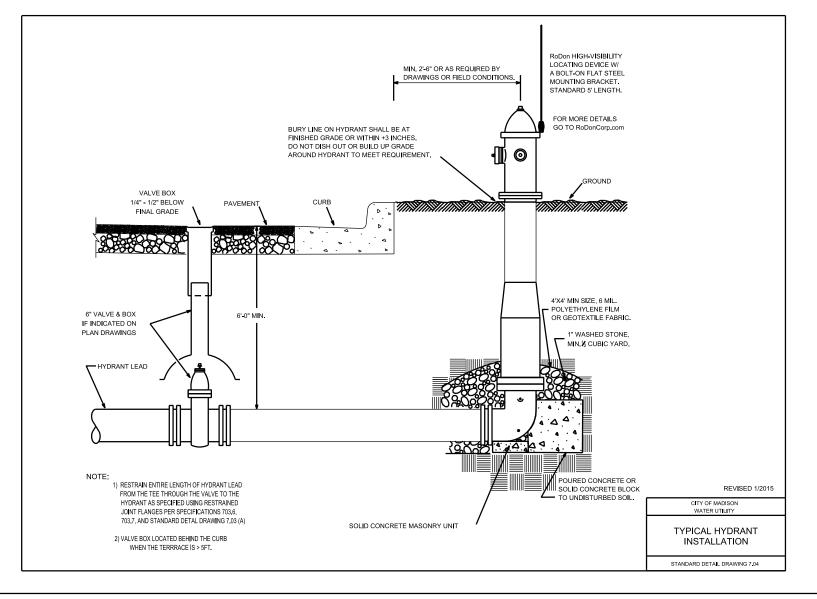
NONE

## **ESTIMATE OF MATERIALS SALVAGED:**

ESTIMATE OF MATERIALS IS FOR INFORMATION ONLY. ENGINEER DOES NOT GUARANTEE ACCURACY OF MATERIAL TAKE-OFF.

1 - 12-IN VALVE

2 - HYDRANTS



FILE NAME: M:\DESIGN\Projects\10435\Water\Design\10435\WU-Materlals.dgn