James Madison Park



Master Plan & Shelter Design

Public Meeting #4: Draft Master Plan Presentation | September 24, 2018

Project Team Introductions

- + Urban Assets public engagement
- + Saiki Design landscape architecture and master planning
- + Destree Architecture and Design shelter design
- + Baird shoreline engineering
- + Cornerstone Preservation historical overview
- + Access to Independence ADA accessibility
- + BrandNu Design/Michael Ford Parkitecture Workshop
- + Burse Surveying and Engineering civil engineering

Tonight's Agenda



- 1. Where We've Been (15 min)
- 2. Presentation of Draft Master Plan and Shelter Concept (30 min)
- 3. Group Discussion (40 min)

Ground Rules

- + Ask clarifying questions as we go (e.g., explain a term or repeat a statement).
- + Save discussion questions for the end.
- + Keep an open mind.



James Madison Park Master Plan & Shelter Design

What is a master plan?

- + Long-term plan with ~25 year implementation horizon.
- + Guides budget decisions.
- + The first step of many.



How did we get here?

- + 2013: Public Meeting and Shelter Study
- + 2017: Budget approved for James Madison Park Master Plan
 - Racial Equity and Social Justice Initiative (RESJI) tool used to develop the request for proposals for a design team



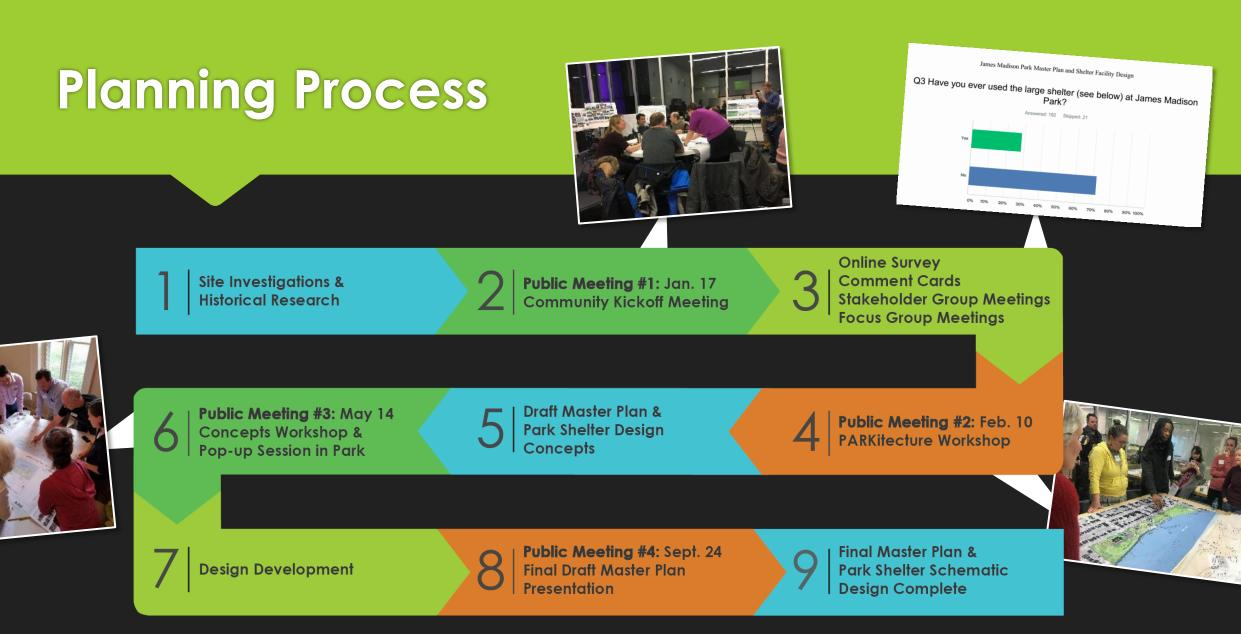
Project Scope: Nov 2017 - Nov 2018

- + Phase 1: What do we know? Site Investigations & Assessment
- + Phase 2: What are our options? Conceptual Options (master plan & shelter)

+ Phase 3: What are we going to do? Draft and Final Master Plan

Planning based on robust community engagement.





What is covered by this planning process?

- + Survey of existing conditions, uses and park history
- + Identification of community values, interests, concerns and priorities
- + Definition of future facilities, amenities, and general landscape elements




What is NOT covered?

- + Specific locations of some park amenities (e.g., benches, playground equipment)
- + Detailed plans for implementation
- + Properties owned by other agencies (e.g., Metro, Engineering)



The master plan is informed by:





Research and Analysis

- + Stormwater & water quality Burse Engineering
- + Lake hydraulics and shoreline (bathymetric survey) Baird
- + Tree survey certified arborist
- + Wetland survey
- + Phase 1 Archaeological Investigation Phase I Arch. Services Inc.
- + 'Beyond compliance' ADA review Access to Independence
- + Public safety review CPTED review with Police, incident reports
- + Historical overview and site chronology Cornerstone Preservation

Public Engagement

Outreach & Engagement

- + Website, email, flyers, social media (10,000 followers)
- + Postcard mailings (over 8,000 addresses)
- + Online survey (215 responses)
- + Paper comment cards (17 locations, 51 responses)
- + 3 public meetings (120 participants)
- + 1 pop-up input session at the park (10 drop-ins)
- + Park observations (460 park users via 12 site visits)
- + Intercept interviews at the park (16 interviews)
- + 6 focus groups (62 participants)
- + 5 stakeholder group meetings (17 members)



Focus Groups Supporting the City's Racial Equity and Social Justice (RESJI) Initiative

- + YWCA Third Street Program Residents
 - > 14 participants
- + Clients of The Beacon
 - > 14 participants
- + Homeless Service Providers
 - > 2 participants
- Minority Community Organizations
 - > 3 participants
- + DMI Quality of Life Safety Committee
 - > 23 participants
- + ADA Accessibility
 - > 6 participants



eliminating racism empowering women **JANCA**

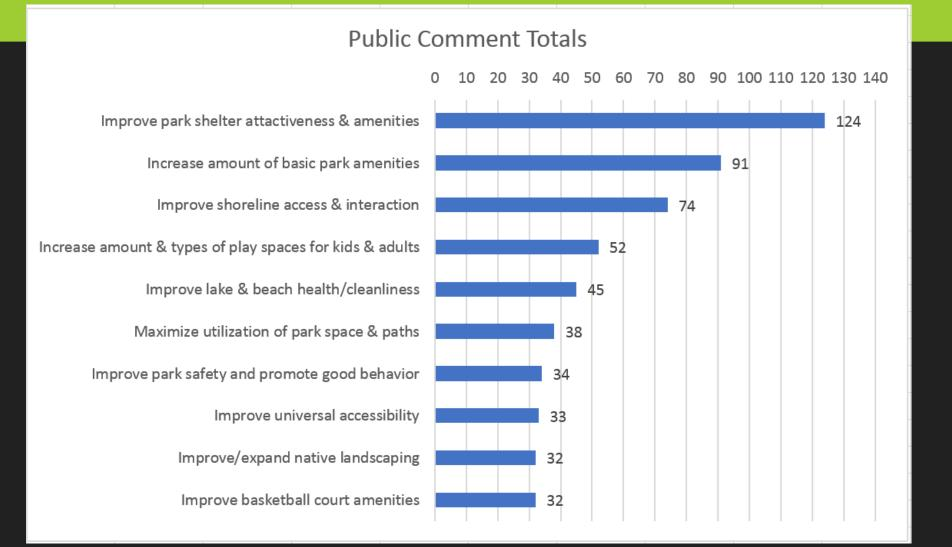








What We Heard – 1,000 comments!



Precedent Imagery Dot Voting Results: Full (as of 2.28.18)								
Land	Water	Architecture						
	+5							





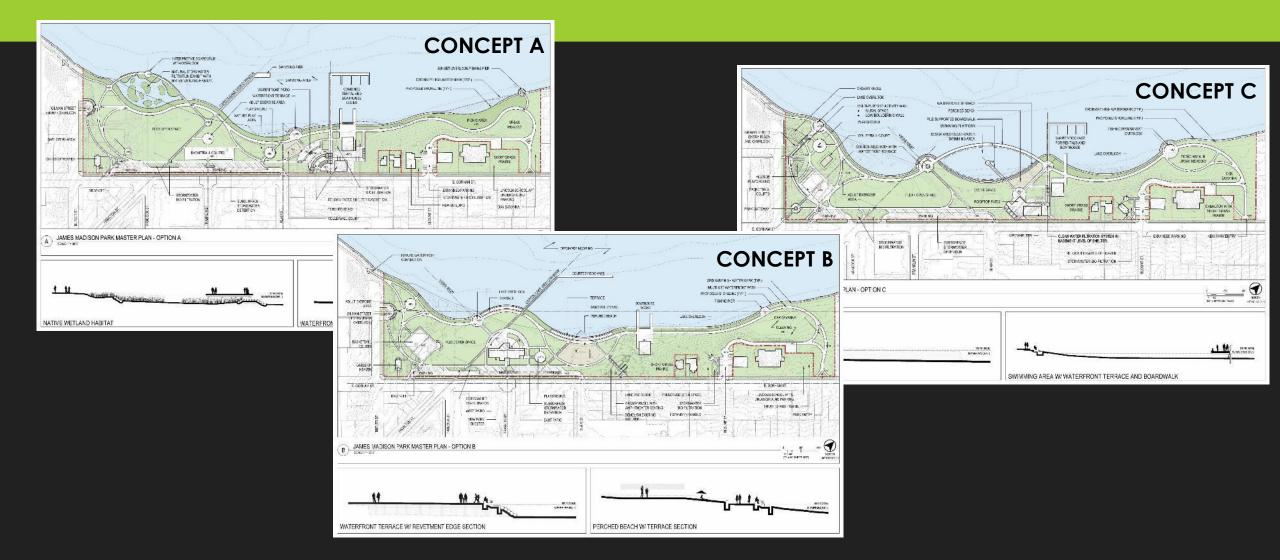








Conceptual Design Exploration



Feedback on Conceptual Designs

+ Top likes

- > Reconfigured parking on Gorham
- > Natural stormwater filtration exhibit
- > Shelter space for food & rentals
- > Capitol view corridor pier
- > Sunset overlook at Blount
- > Gilman Street entry plaza

+ Top desires

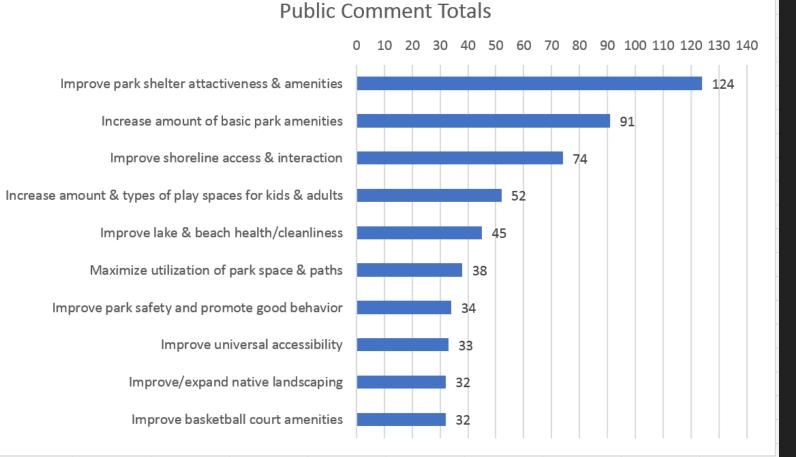
- > Make beach zero-entry
- > Keep GoH and shelter in place
- > Add community gardens
- Preserve rowing club access to boathouse

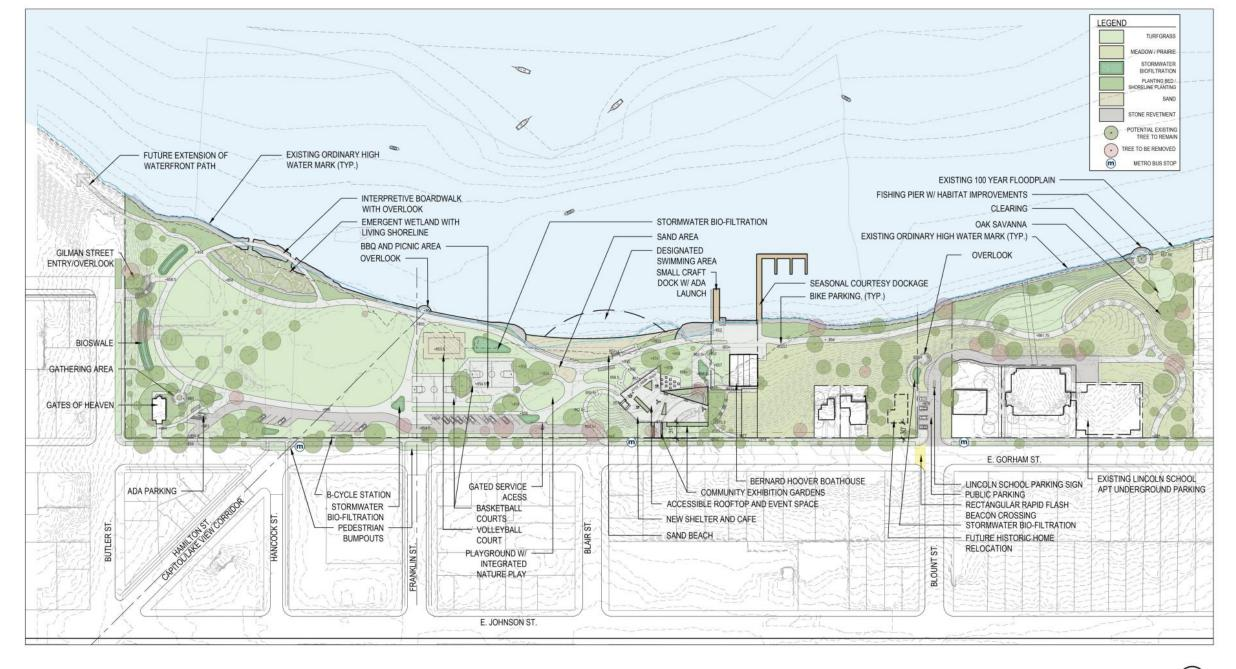
Design Concept A		Design Concept B		Design Concept C	
Comment subject	Total comments/dots	Comment subject	Total comments/dots	Comment subject	Total comments/dots
Natural stormwater filtration subbit		Parking relocated along Gorham		Parking relocated along Gorham	
		Gates of Heaven in current location			
Parking relocated along Gorham		Capitol view corridor (pier w/courtesy dockage) Sunset/lake overlook near the bed and breakfast		Clustering of active recreation on west side (basketball, volleyball, playground), with passive recreation on east side recreation of park shelter and addition of food/cafe option	
		Gilman Street entry/overlook Basketball court location			
		Sand volleyball Clearing [at east side of park]			
Location of park shelter and addition of food/café option		Like location of bathrooms (west end, closer to activities), but do not like the shelter location.			
		New park shelter Overlook/grassy knoll/amphitheater seating in current shelter location		New shelter	
Capitol lake view corridor swimming pier Gilman Street entry/overlook		Short grass prairie Preserved open space next to smaller lot Fishing pier		Relocated Gates of Heaven	
Gilman street entry/overlook		New park shelter		Designated clean water swimming area	
Basketball court location		Beach without a zero-entry condition (prefer sand beach up to water) Missing a designated swimming area		Paddle rentals/vendor space in shelter	
Paddle rentals/vendor space in shelter		Overlook/grassy knoll/amphitheater seating in current shelter location Fishing pier		Picnic area in urban meadow Sunset/lake overlook by the bed and breakfast	
Rehabilitated shelter with addition				Sunset/nake overlook by the bed and breakrast Gilman Street entry plaza and overlook Rooftop patio	
Connection to path behind Verex Plaza				Concerned about shelter expansion reducing boathouse access	
Gates of Heaven in current location Designated swimming area					
Placeholder for building on vacant lot at Gorham & Blount				Concern about distance between shoreline and boat house / awkward docking for shells	
Basketball court placement - not sure what is best				Concern about playground separate from picnic area Concern about volleyball court separate from beach	
Concerned about shelter expansion reducing boathouse access Natural Storrmwater filtration exhibit				Designated clean water swimming area - like this idea, but concerned about cost and whether it will take away park land.	
Gates of Heaven in current location				New shelter	
Swimming area				Shared dockage for rentals and boathouse	
Combined rental and boathouse docks Long term costs and maintenance of natural stormwater filtration				Relocated Gates of Heaven	
Capitol lake view corridor swimming pier Beach without a zero-entry condition (prefer sand beach up to water) Removing the park shetter silos Combined rental and boathouse docks				Relocated Gates of Heaven	
Boathouse surroundings				Shoreline changes that increase distance between boathouse & water	
				Missing bathrooms on west end (active area)	
				Missing community gardens	
				Basketball court location	
				Long term costs and maintenance of a filtered swimming area Beach without a zero-entry condition (prefer sand beach up to water)	
				beauti without a zero-entry condition (prefer sand beach up to water)	

Draft Master Plan

Key Elements

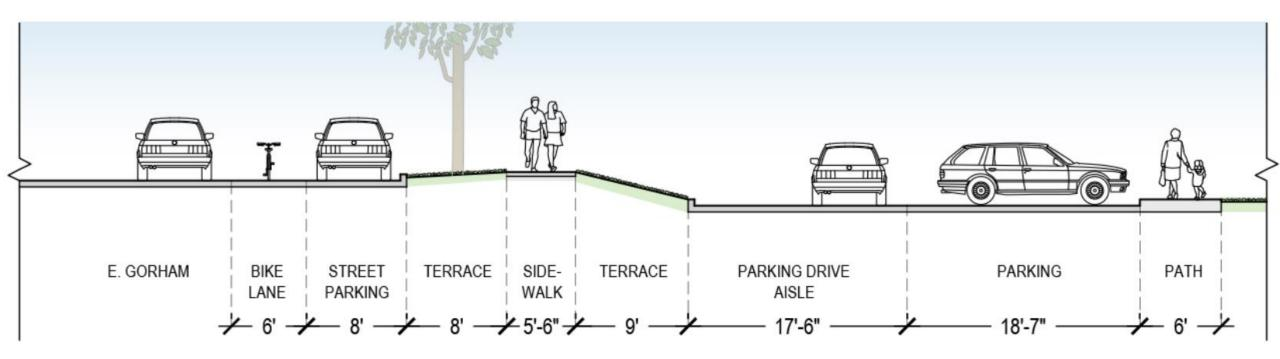
+ Land+ Shoreline+ Shelter





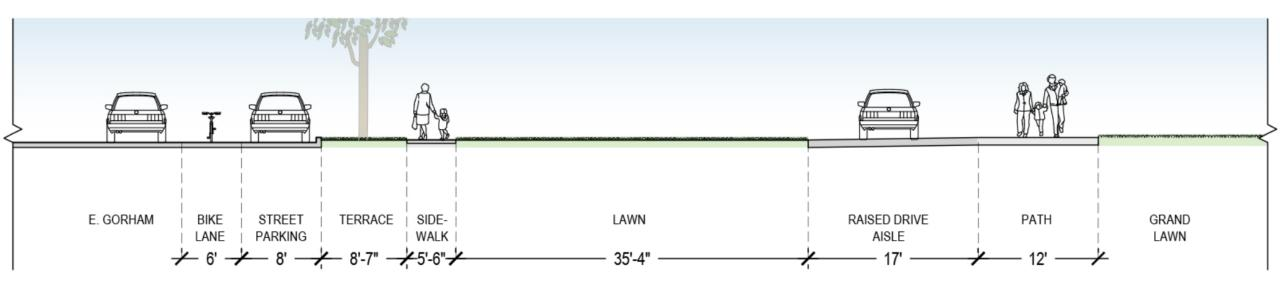
SCALE: 1" = 80'-0" DATE: September 24, 2018 0 80' 160' NORTH 1' = 80' NORTH (22' x 34' SHEET SIZE) 44' ROTATION

Typical Parking Section



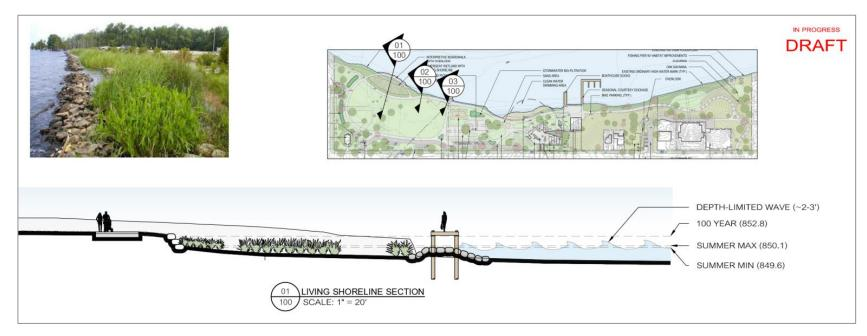


Capitol/Hamilton/Lakeview Corridor Parking Section





Living Shoreline

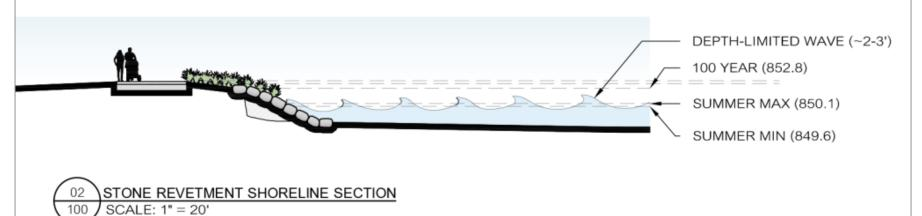


Baird.





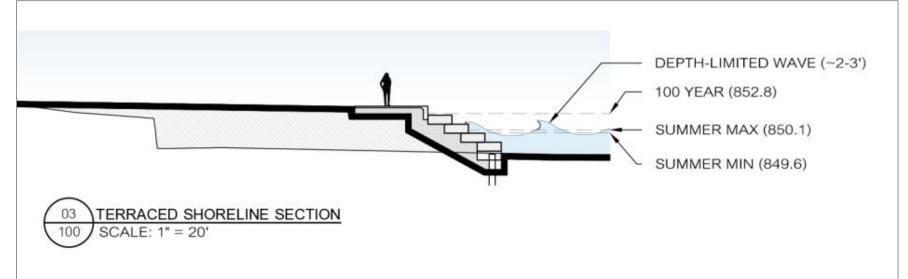
Stone Revetment Shoreline








Terraced Shoreline











SCALE: 1" = 80'-0" DATE: September 24, 2018 0 80' 160' NORTH 1' = 80' NORTH (22' x 34' SHEET SIZE) 44' ROTATION

Group Workshop Discussion

Small Group Discussion (25 min)

- Identify likes with green dots.
- 2. Identify areas of mixed-reception with yellow dots.

3. Identify areas of **concern** with red dots.

Large Group Report-Out (15 min)

 Share the top 2-3 things that your group **liked**.

2. Share the top 2-3 **concerns** your group had.

Wrapping Up

Next Steps

- + Final updates based on feedback from public, staff and regulatory agencies
- + Landmarks Commission informational review (10/1)
- + Urban Design Commission informational review (10/3)
- + Final review and approval by Board of Park Commissioners (11/7)

Stay Connected!

Project Website:

www.cityofmadison.com/parks/projects/jamesmadison-park-master-plan

Project Contact: Sarah Lerner, (608) 261-4281, slerner@cityofmadison.com

