### WHILE YOU ARE WAITING FOR THE MEETING TO START

- Check to see your name is correct.
  - The name must match the name you used to register for this meeting.
  - You can edit it if needed



### **Meeting Logistics**

- All participants will be <u>muted</u> during the presentation and unmuted for the discussion sessions.
- Please use the "Raise Hand" button if you have a question. We will take questions during discussion sessions.
- This meeting will be recorded and available online to view later.



### FAR WEST MASTER PLANNING EFFORT ACACIA RIDGE, ACER, BIRCHWOOD SOUTH PARKS



Public Meeting #2 Zoom 8/11/2022

# INTRODUCTION

Sarah Close, City of Madison Parks Division Adam Kaniewski, City of Madison Parks Division Ann Freiwald, City of Madison Parks Division



# WELCOME

Thanks for coming, we're looking forward to working with you to plan the far west parks, including Acer, Acacia Ridge, and Birchwood South! We want to hear your thoughts and ideas, so to make sure everyone has an equal chance to speak...

- We address all comments/questions during discussion periods and at the end of the presentation. Please use the "Raise Hand" reaction if you have a question so staff can unmute you.

- No disparaging remarks about others' comments.
- If you are not comfortable speaking tonight, please call or email.

# TONIGHT'S GOALS

Park naming process review

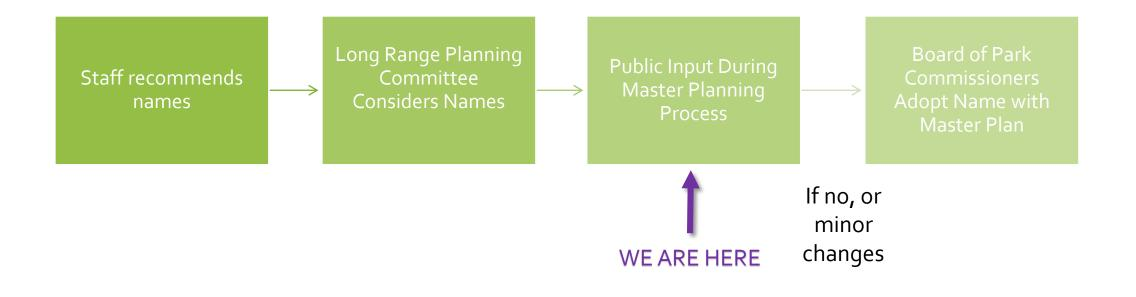
Recap of the previous meeting -Master planning process and site inventory and analysis

What did we hear? -Summary of public input

Review and discuss master plan concepts

Now what?

### MASTER PLAN PROCESS: OFFICIALLY NAMING THE PARKS





### POLLS ON ALTERNATIVE PARK NAMES- BIRCHWOOD S. AND ACER

## MASTER PLAN PROCESS



# MASTER PLANNING

What is it?

A master plan:

ols a forum for public input

 Provides a common vision for future management/development of a property through a public consensus building process

• Analyzes site inventory and suitability (What is there now and what can we do with it?)

 Provides programming (aka activities), development, and resource protection recommendations

Questions answered by a master plan: What is going to happen, where-ish, when-ish, and about how much will it cost?

A 10,000 foot view!

# MASTER PLANNING

A master plan does NOT:

oSpecify specific materials or finishes

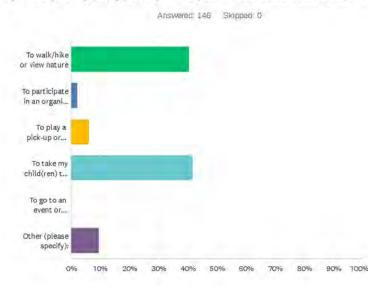
oDesignate exact locations

Contain construction drawings (which include information like dimensions, colors, products, quality requirements, etc.)

Questions NOT answered by a master plan: Who is going to build it, when (exact date), and how much will it really cost?

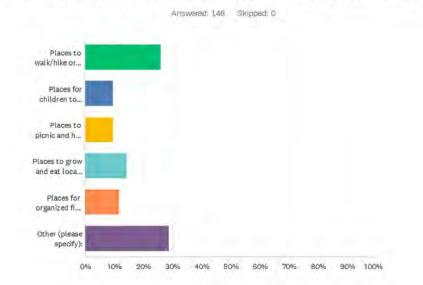
## COMMUNITY SURVEY

Q2 Why do you typically visit parks/outdoor recreation areas?



ANSWER CHOICES	RESPONSES	
To walk/hike or view nature	40.41%	
To participate in an organized field sport match or practice	2.05%	
To play a pick-up or Improvised game/field sport	6.16%	
To take my child(ren) to a playground	41,78%	
To go to an event or festival	0.00%	
Other (please specify):	9.59%	

#### Q6 What do you feel is most lacking in your local public community areas?

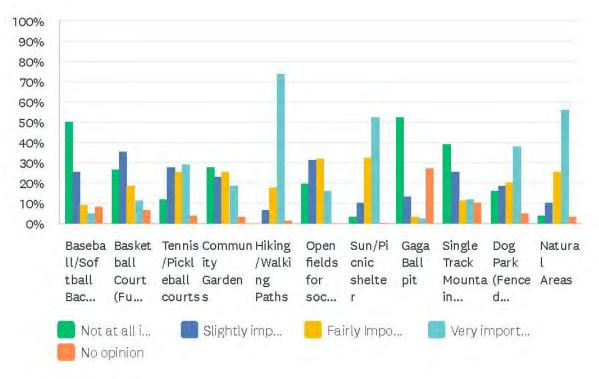


ANSWER CHOICES	RESPONSES	
Places to walk/hike or view nature	26.03%	38
Places for children to play	9.59%	14
Places to picnic and have gatherings	9.59%	14
Places to grow and eat local food	14,38%	21
Places for organized field sport matches or practices	11,64%	17
Other (please specify):	28.77%	42
TOTAL		146

"Other" included dog-related amenities, pickleball/tennis, trail connectivity, or combo of the other options.

### COMMUNITY SURVEY

Q7 Please rank the amenities below based on how important you feel it is that they are included in the master plans for Acacia Ridge, Acer, and Birchwood South Parks.



	NOT AT ALL IMPORTANT	SLIGHTLY IMPORTANT	FAIRLY IMPORTANT	VERY IMPORTANT	NO OPINION	TOTAL
Baseball/Softball Backstop	50.68% 74	26.03% 38	9.59% 14	.5.48% 8	8.22% 12	146
Basketball Court (Full or half court)	26.71% 39	35.62% 52	19.18% 28	11.64% 17	6.85% 10	146
Tennis/Pickleball courts	12.33% 18	28.08% 41	26.03% 38	29,45% 43	4.11% 6	146
Community Gardens	28,08% 41	23.29% 34	26.03% 38	19.18% 28	3,42% 5	146
liking/Walking Paths	0.00% 0	6.85% 10	17.81% 26	73.97% 108	1.37% 2	146
open fields for soccer, frisbee, botball, catch, etc.	19.86% 29	31.51% 46	32.19% 47	16,44% 24	0,00% 0	146
Sun/Picnic shelter	3.42% 5	10.27% 15	32.88% 48	52.74% 77	0.68% 1	146
aga Ball pit	52.74% 77	13.70% 20	3.42% 5	2.74% 4	27.40% 40	146
ingle Track Mountain Bike Trails	39.73% 58	26.03% 38	11.64% 17	12,33% 18	10.27% 15	146
log Park (Fenced off-leash)	16.44% 24	19.18% 28	20.55% 30	38.36% 56	5,48% 8	146
latural Areas	4.11% 6	10.27% 15	26.03% 38	56.16% 82	3.42% 5	146

# ADDITIONAL INPUT

Birchwood South:

- PICKLEBALL
- Shade option
- Replace youth soccer with ?

Acer

- Dog park ASAP
- Preserve nature
- Single track vs hiking?

Acacia Ridge

- Soccer fields = boring
- Other options?

General themes: nature, shade, connectivity, areas to socialize, variety, dogs

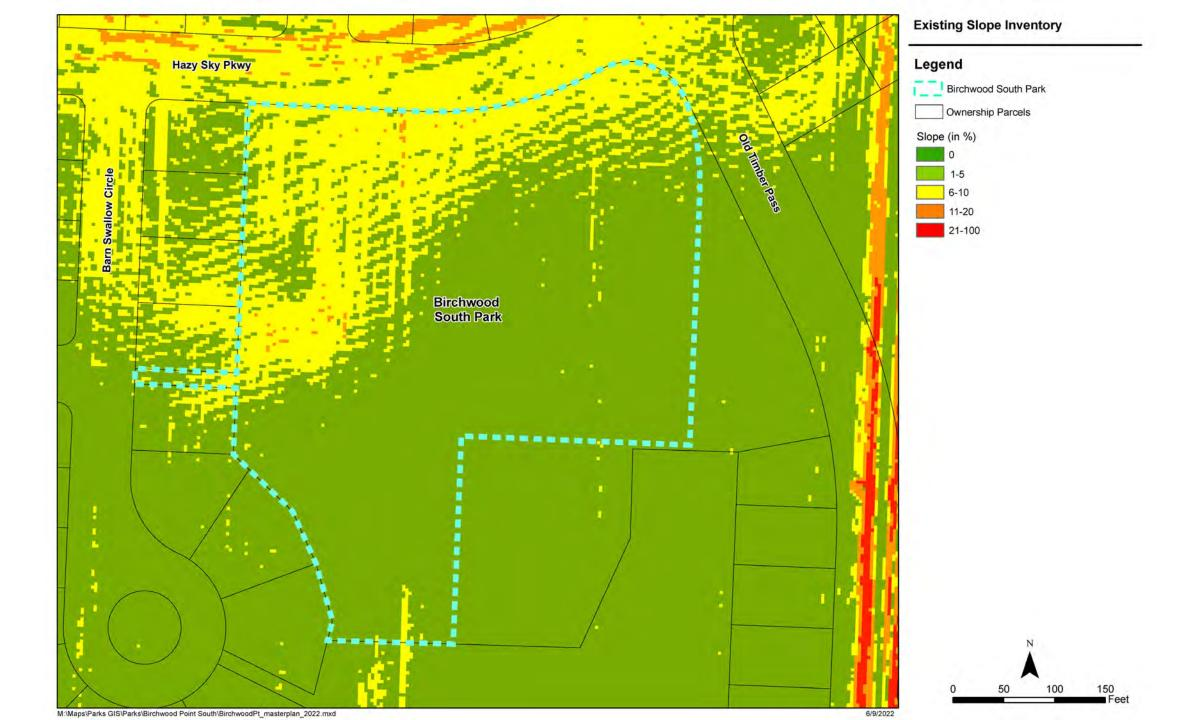
### BIRCHWOOD SOUTH PARK

#### oHistory

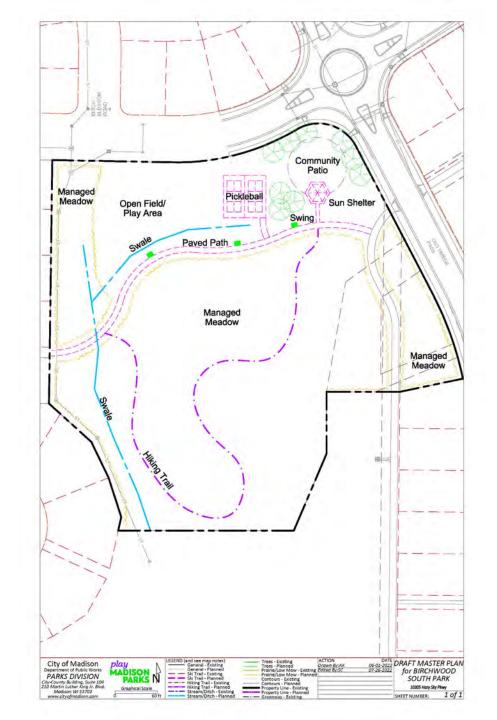
#### •Existing Conditions

- o Aerial
- Site Photos
- Topography and Slope
- o Soils





#### DRAFT MASTER PLAN - DISCUSS



#### Vision - Community Patio





play MADISON PARKS











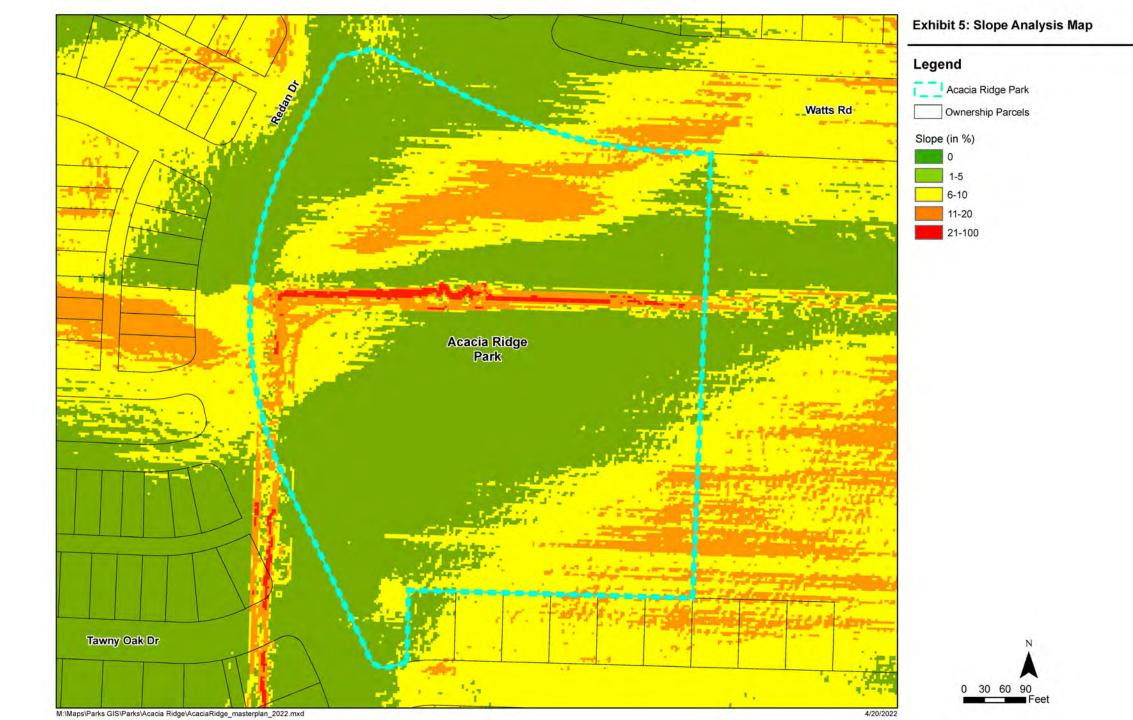
### ACACIA RIDGE PARK

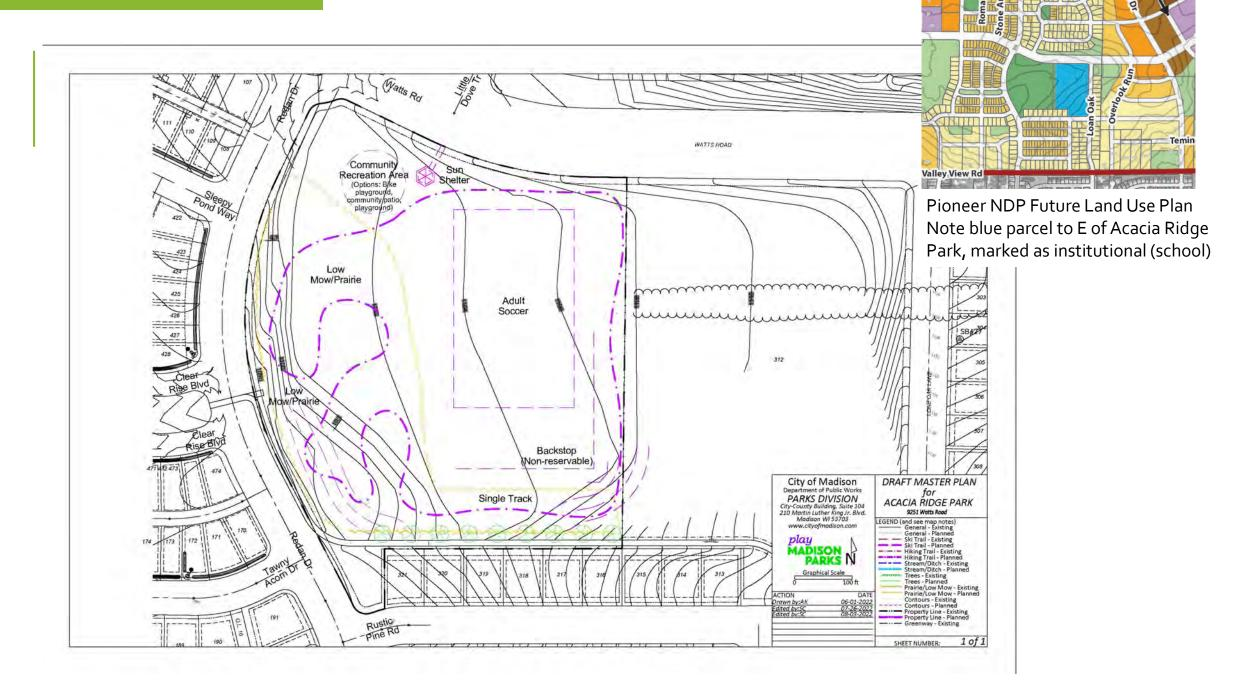
oHistory

#### •Existing Conditions

- o Aerial
- Site Photos
- Topography and Slope
- o Soils

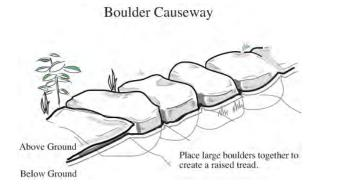


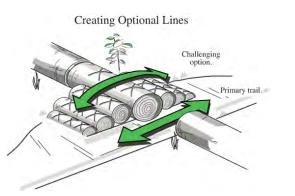


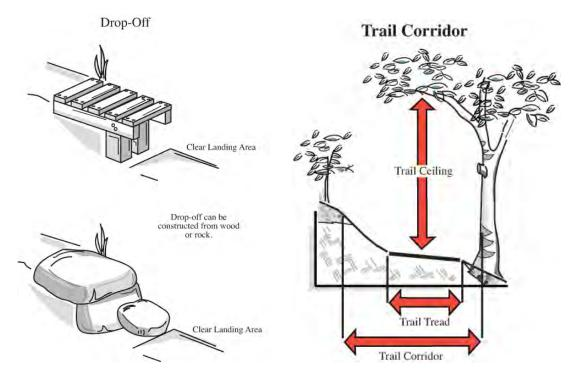


# Singletrack Bike Trails

Singletrack has a width that varies from just a little wider than your shoulders on up to a track that's just wide enough for two bikes to pass. Many singletrack trails are open to one-way travel and wind their way through the best terrain that the landscape offers. Some singletrack trails also offer challenge elements as seen below.













#### **Vision - Bicycle Playground**





















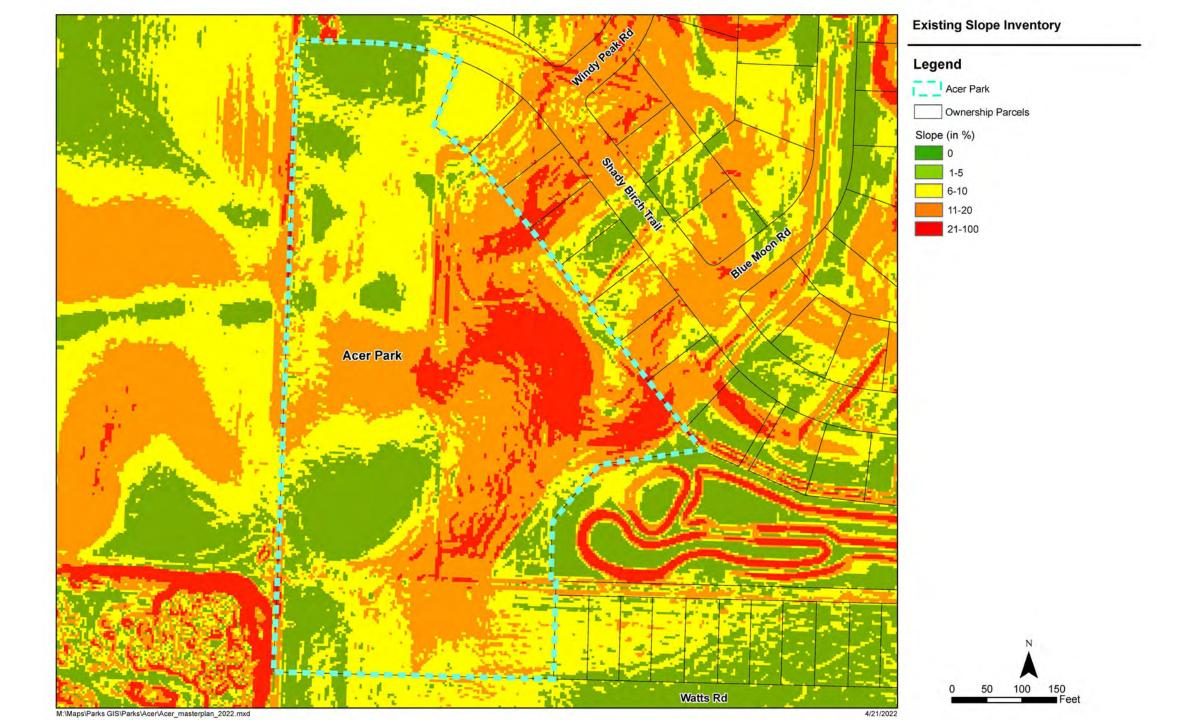
### ACER PARK

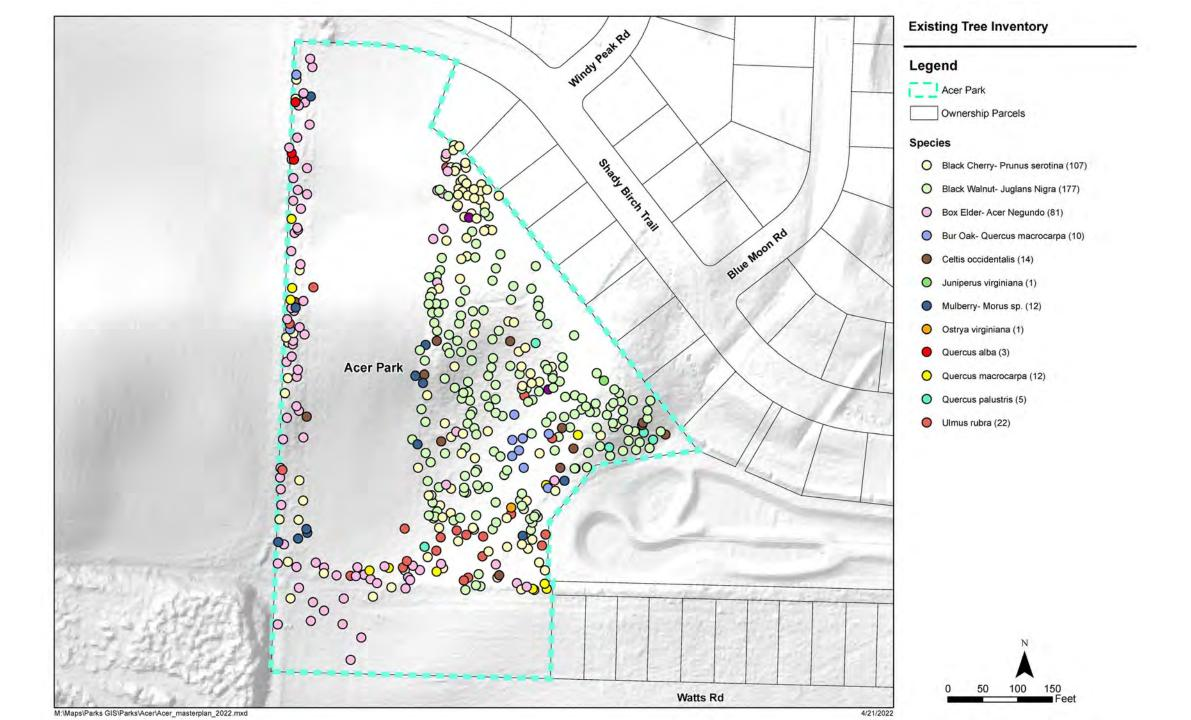
oHistory

### •Existing Conditions

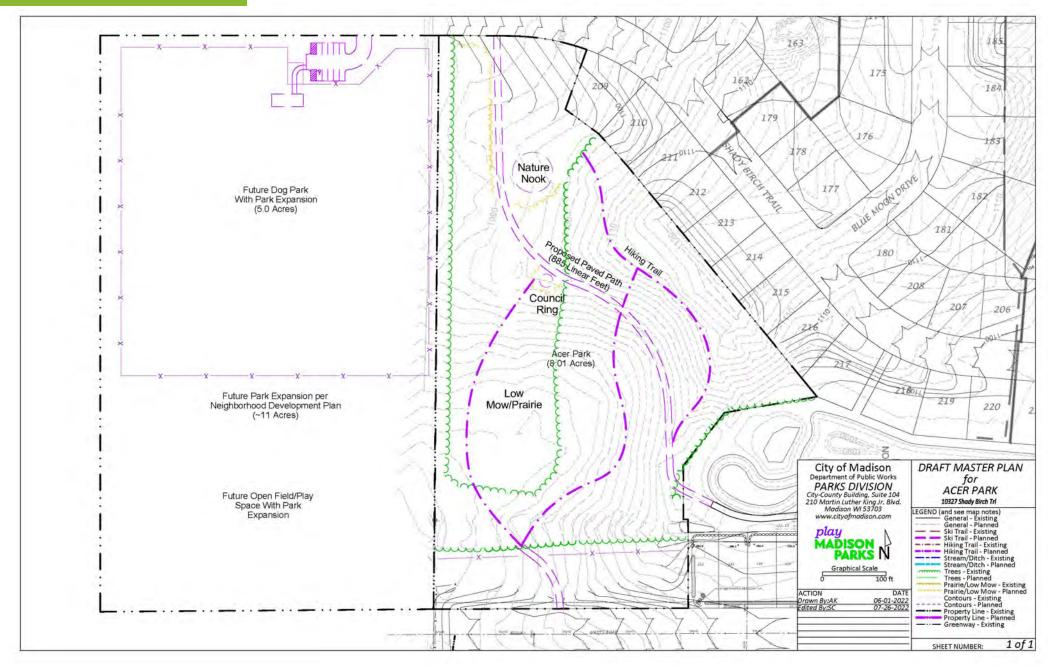
- o Aerial
- o Site Photos
- Topography and Slope
- o Soils
- Vegetation







#### DRAFT MASTER PLAN - DISCUSS







Nature Nook examples- Slater and Paunack Parks





Council Ring examples



Neighborhood Circulation Routes

Red = Existing Ped/Bike Routes Yellow = Proposed/Future Ped/Bike Routes

# NEXT STEPS

- Board of Park Commissioners 12/14/22
  - Approval of Master Plans
- Funding
  - 2023 & 2024 requests for Birchwood
  - Acacia Ridge & Acer 5-10 years out
  - Pending Common Council approval

Watch the City Parks "Project Portal" website for project updates! www.cityofmadison.com/parks/projects/acacia-ridge-park-master-plan www.cityofmadison.com/parks/projects/acer-park-master-plan www.cityofmadison.com/parks/projects/birchwood-south-park-master-plan



# COMMENTS?

CONTACT US: SARAH CLOSE OFFICE: (608) 263-6850 EMAIL: SCLOSE@CITYOFMADISON.COM

