

Vilas Park Master Plan

Resident Resource Group/ Community Partner Advisory Group Meeting #3 April 22, 2020



Vilas Park Master Plan – RRG/CPAG Meeting #3 Project Schedule – Phase II



Vilas Park Master Plan – RRG/CPAG Meeting #3 Project Schedule – Phase III





Themes from Public Engagement

MOBILITY AND SAFETY

- Improve pedestrian safety along Vilas Park Drive corridor
- Consider accessibility in design of new trails and park features

ENVIRONMENT

- Improve lagoon water quality and shoreline access and aesthetics
- Increase quality and size of natural areas within the park
- Address stormwater issues in pedestrian areas



Themes from Public Engagement

COMMUNITY

- Continued engagement with neighborhoods and park users for improvements and programming
- Provide space for local concerts or community events
- Incorporate park's history into design and programming

CONNECTIVITY

- Improve physical connection to Madison through multimodal options (i.e. public transit, bike rental, canoe/kayak)
- Expand pedestrian connections within park
- Wayfinding improvements could alleviate traffic congestion during heavy visitation times




Themes from Public Engagement

A PARK FOR EVERYONE

- Offer programmed active spaces for adults
- Consider allowing dogs in some areas of park
- Continue to offer amenities and activities that can be enjoyed year round



Vilas Park Master Plan – RRG/CPAG Meeting #3 Historic Site Character



NEWST VILLE PART NEW ADDITION

Lagoon 1913



Vilas Park Master Plan – RRG/CPAG Meeting #3 Historic Site Character



HENRY VILAS PARK

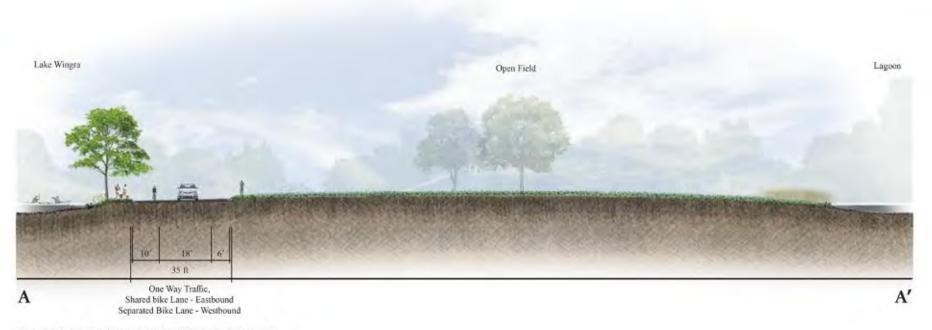
Wingra Meadow



Vilas Park Master Plan – RRG/CPAG Meeting #3 Existing Conditions



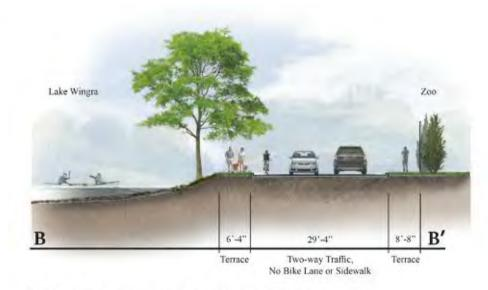
Vilas Park Master Plan – RRG/CPAG Meeting #3 Existing Conditions



VILAS PARK DRIVE EXISTING CROSS-SECTION - WEST BOUND



Vilas Park Master Plan – RRG/CPAG Meeting #3 Existing Conditions



VILAS PARK DRIVE EXISTING CROSS-SECTION - EAST BOUND



Vilas Park Master Plan – RRG/CPAG Meeting #3 Proposed Site Character – Lagoons and Wetlands







LIBERTY PARK Clarksburg, TN



Vilas Park Master Plan – RRG/CPAG Meeting #3 Proposed Site Character – Shelter



ELVER PARK SHELTER (~ 6,000 SF)

- Covered Shelter
- Meeting Room
- Restrooms
- Storage



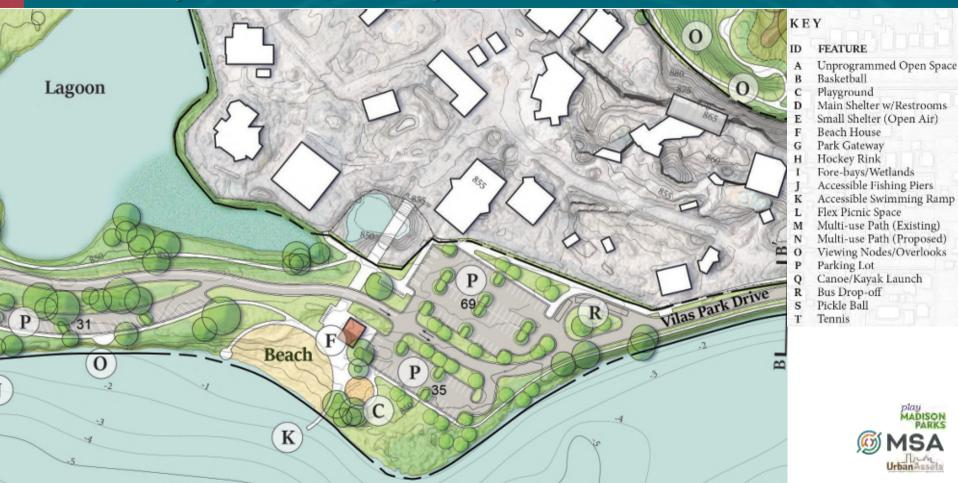






PARKS







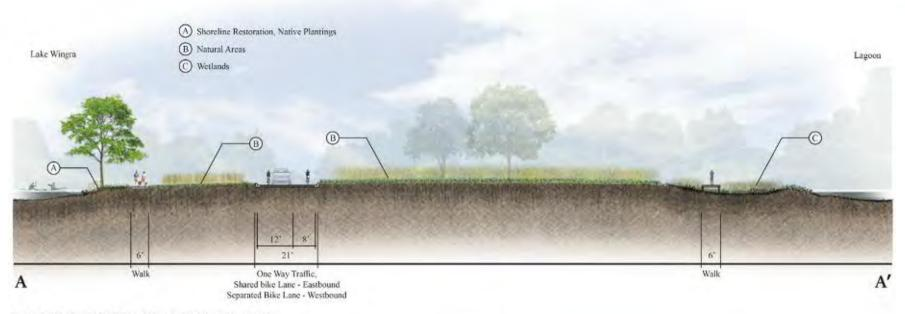
E	Y
	a series of a series of the se
	Unprogrammed Open Space Basketball
	Playground
Ì.,	Main Shelter w/Restrooms
	Small Shelter (Open Air)
	Beach House
	Park Gateway
	Hockey Rink
	Fore-bays/Wetlands
	Accessible Fishing Piers
	Accessible Swimming Ramp
	Flex Picnic Space
I	Multi-use Path (Existing)
	Multi-use Path (Proposed)
	Viewing Nodes/Overlooks
	Parking Lot
	Canoe/Kayak Launch
	Bus Drop-off

S Pickle Ball

K

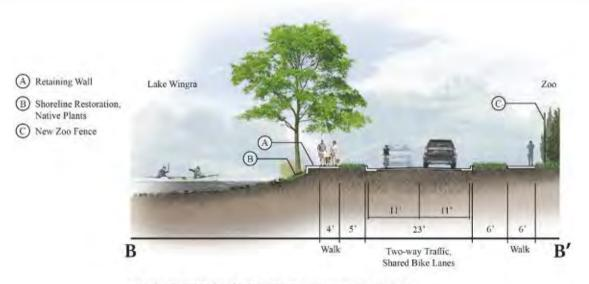
T Tennis





VILAS PARK DRIVE CONCEPT A CROSS-SECTION - WEST BOUND





VILAS PARK DRIVE CONCEPT A CROSS-SECTION - EAST BOUND









play MADISON





FEATURE

- Unprogrammed Open Space
- Basketball
- Playground
- Main Shelter w/Restrooms
- Small Shelter (Open Air)
- **Beach House**
- Park Gateway
- Hockey Rink
- Fore-bays/Wetlands
- Accessible Fishing Piers
- Accessible Swimming Ramp
- Flex Picnic Space
- Multi-use Path (Existing)
- Multi-use Path (Proposed)
- Viewing Nodes/Overlooks
- Parking Lot
- Canoe/Kayak Launch
- Bus Drop-off
- Pickle Ball
- Tennis

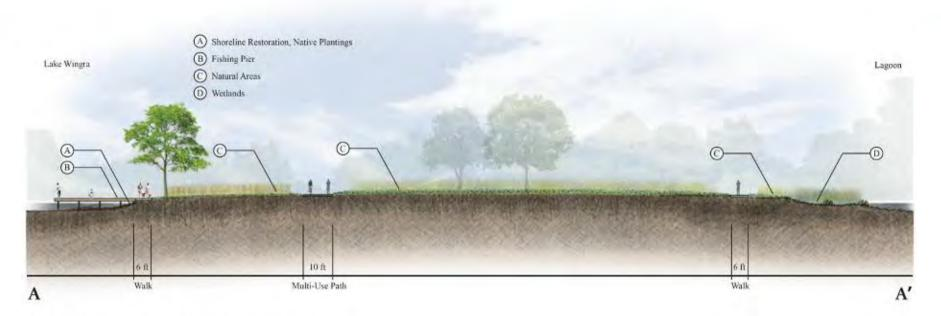




EY		
)	FEATURE	
1	Unprogrammed Open Space Basketball	
	Playground	
	Main Shelter w/Restrooms Small Shelter (Open Air)	
2	Beach House	
1	Park Gateway Hockey Rink	
	Fore-bays/Wetlands	
	Accessible Fishing Piers	
-	Accessible Swimming Ramp Flex Picnic Space	
1	Multi-use Path (Existing)	
J	Multi-use Path (Proposed)	
)	Viewing Nodes/Overlooks Parking Lot	
2	Canoe/Kayak Launch	
2	Bus Drop-off	
5	Pickle Ball	

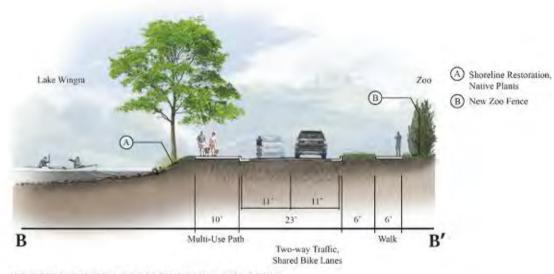
T Tennis





VILAS PARK DRIVE CONCEPT B CROSS-SECTION - WEST BOUND





VILAS PARK DRIVE CONCEPT B CROSS-SECTION - EAST BOUND









play MADISON PARKS



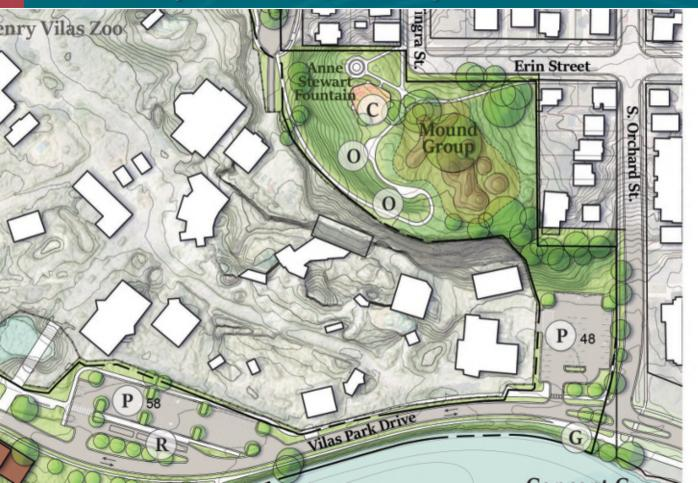


play MADISON PARKS

MSA

Urban Assol

Ø



E	EY		
(FEATURE		
	Unprogrammed Open Space		
	Basketball		
	Playground		
Ì.	Main Shelter w/Restrooms		
	Small Shelter (Open Air)		
	Beach House		
	Park Gateway		
	Hockey Rink		
	Fore-bays/Wetlands		
	Accessible Fishing Piers		
	Accessible Swimming Ramp		
	Flex Picnic Space		
l	Multi-use Path (Existing)		
r.	Multi-use Path (Proposed)		
	Viewing Nodes/Overlooks		
ξ.	Parking Lot		
	Canoe/Kayak Launch		
	Bus Drop-off		
	Pickle Ball		

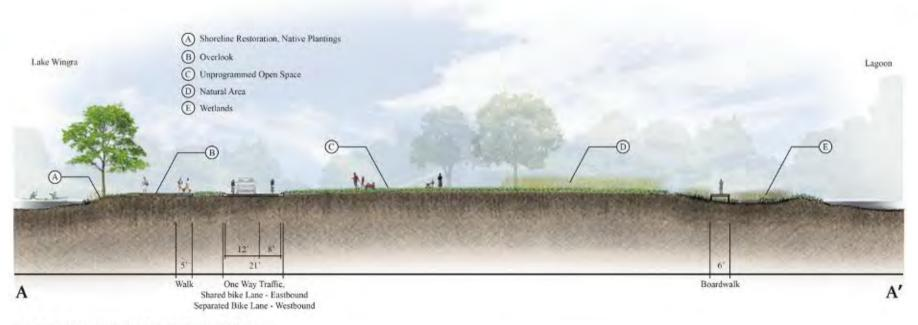
K

RS

T

Tennis

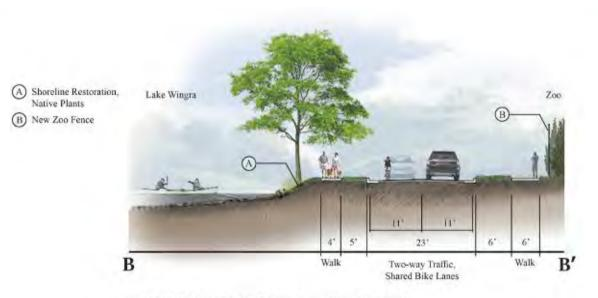




VILAS PARK DRIVE CONCEPT C CROSS-SECTION - WEST BOUND



Vilas Park Master Plan – RRG/CPAG Meeting #3 Concept Plans – Parking and Pavement Comparison



VILAS PARK DRIVE CONCEPT C CROSS-SECTION - EAST BOUND



Poll Questions

- 1. Do you have a favorite concept? Concept A, B or C
- 2. Which main shelter location do you prefer? Concept A, B, or C
- 3. Should Vilas Park Drive be closed to through traffic? Y/N
- 4. Which concept provides the best parking distribution? Concept A, B, or C
- 5. Which concept has the best playground location? Concept A, B, or C



