Madison Ordinance Changes in Response to Flooding City of Madison, WI



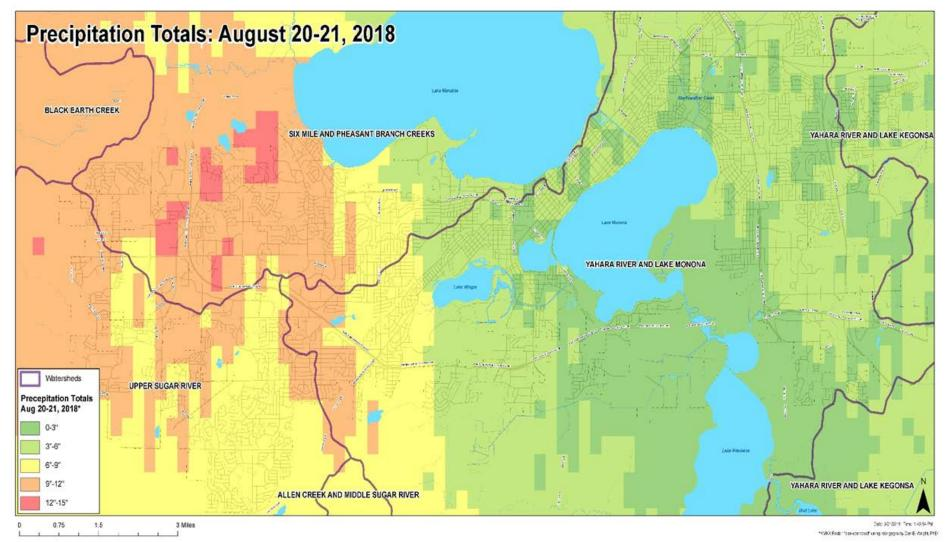
City Engineering Greg Fries P.E. Janet Schmidt, P.E.

Presentation Overview BRIEF FLOODING REVIEW - AUGUST 2018/19 • Flash Flooding (2018) Lake Level Flooding (2018/19) > WHAT DOES THE FUTURE HOLD Climate Change Concerns Changing Rainfall Patterns CITY OF MADISON ORDINANCES Design Changes Existing Stormwater Ordinance Proposed Ordinance Modifications Examples

Flooding in Madison as a result of August 20, 2018 storm event had two parts:

Urban Flash Flooding
 Lake Level Flooding

Flash Flooding Rainfall August 20/21, 2018



KMKX Radar that was "bias corrected" using rain gauges by UW Professor Dan Wright

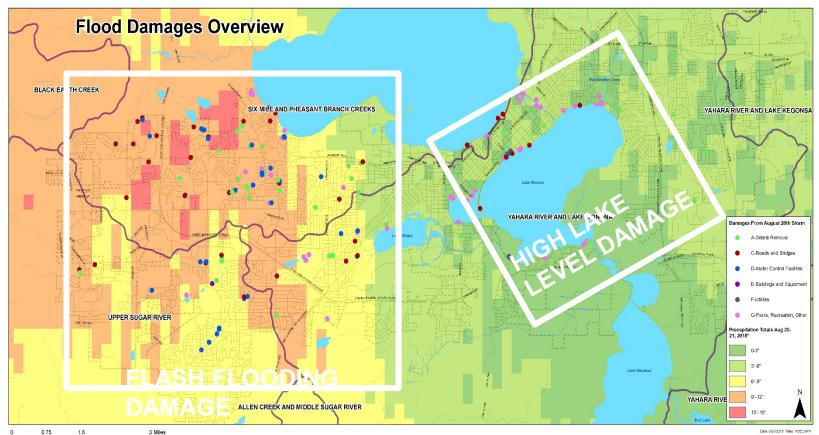
Historic Flooding: Flash Flooding



Recurrence Interval

PDS-based precipitation frequency estimates with 90% confidence intervals (in inches) ¹										
Duration	Average recurrence interval (years)									
	1	2	5	10	25	50	100	200	500	1000
5-min	0.381	0.437	0.531	0.613	0.732	0.829	0.929	1.04	1.18	1.30
	(0.327-0.447)	(0.373-0.511)	(0.453-0.623)	(0.520-0.722)	(0.605-0.889)	(0.670-1.02)	(0.728-1.16)	(0.782-1.32)	(0.861-1.54)	(0.922-1.71)
10-min	0.559	0.639	0.777	0.898	1.07	1.21	1.36	1.52	1.73	1.90
	(0.478-0.654)	(0.547-0.749)	(0.663-0.912)	(0.761-1.06)	(0.886-1.30)	(0.981-1.49)	(1.07-1.70)	(1.14-1.93)	(1.26-2.25)	(1.35-2.50)
15-min	0.681	0.780	0.948	1.10	1.31	1.48	1.66	1.85	2.11	2.32
	(0.583-0.798)	(0.667-0.913)	(0.808-1.11)	(0.928-1.29)	(1.08-1.59)	(1.20-1.81)	(1.30-2.07)	(1.40-2.36)	(1.54-2.75)	(1.65-3.05)
30-min	0.939	1.08	1.31	1.52	1.82	2.06	2.30	2.57	2.93	3.21
	(0.804-1.10)	(0.921-1.26)	(1.12-1.54)	(1.29-1.79)	(1.50-2.20)	(1.66-2.52)	(1.81-2.88)	(1.94-3.27)	(2.13-3.81)	(2.28-4.22)
60-min	1.19	1.38	1.71	1.99	2.40	2.74	3.09	3.45	3.96	4.36
	(1.02-1.40)	(1.18-1.62)	(1.46-2.01)	(1.69-2.35)	(1.99-2.92)	(2.21-3.36)	(2.42-3.85)	(2.60-4.40)	(2.88-5.15)	(3.09-5.72)
2-hr	1.45	1.69	2.11	2.47	2.99	3.42	3.87	4.34	4.99	5.51
	(1.25-1.69)	(1.46-1.97)	(1.81-2.45)	(2.11-2.88)	(2.49-3.61)	(2.78-4.17)	(3.05-4.80)	(3.30-5.49)	(3.66-6.46)	(3.94-7.18)
3-hr	1.60	1.88	2.35	2.77	3.38	3.88	4.41	4.97	5.75	6.37
	(1.39-1.86)	(1.62-2.17)	(2.03-2.73)	(2.37-3.22)	(2.83-4.07)	(3.17-4.72)	(3.49-5.46)	(3.79-6.28)	(4.24-7.42)	(4 57.8 28)
6-hr	1.89	2.20	2.75	3.24	3.98	4.60	5.26	5.97	6.98	7.79
	(1.65-2.17)	(1.91-2.53)	(2.38-3.16)	(2.79-3.74)	(3.36-4.78)	(3.79-5.56)	(4.20-6.48)	(4.60-7.51)	(5.18-8.96)	(5.62-10.1)
12-hr	2.20	2.52	3.10	3.64	4.47	5.19	5.96	6.81	8.02	9.02
	(1.93-2.51)	(2.21-2.87)	(2.71-3.54)	(3.16-4.18)	(3.82-5.36)	(4.32-6.25)	(4.81-7.31)	(5.28-8.52)	(6.01-10.3)	(6.55-11.6)
24-hr	2.51	2.87	3.53	4.14	5.08	5.88	6.76	7.71	9.08	10.2
	(2.21-2.84)	(2.53-3.25)	(3.10-4.00)	(3.62-4.71)	(4.36-6.03)	(4.93-7.03)	(5.48-8.23)	(6.02-9.58)	(6.84-11.5)	(7.46-13.0)

Historic Flooding: 1- FLASH FLOOD 2- LAKE LEVEL FLOODING



"KMKX Radar "plas-corrected" using rain gages by Dan B. Whon

Historic Flooding: Flash Flooding

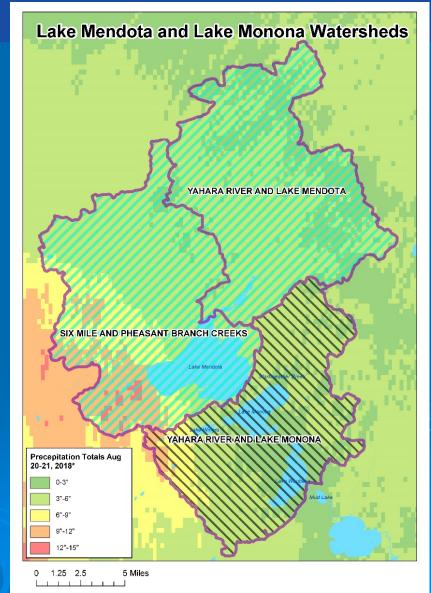


Odana Golf Course, Madison, WI



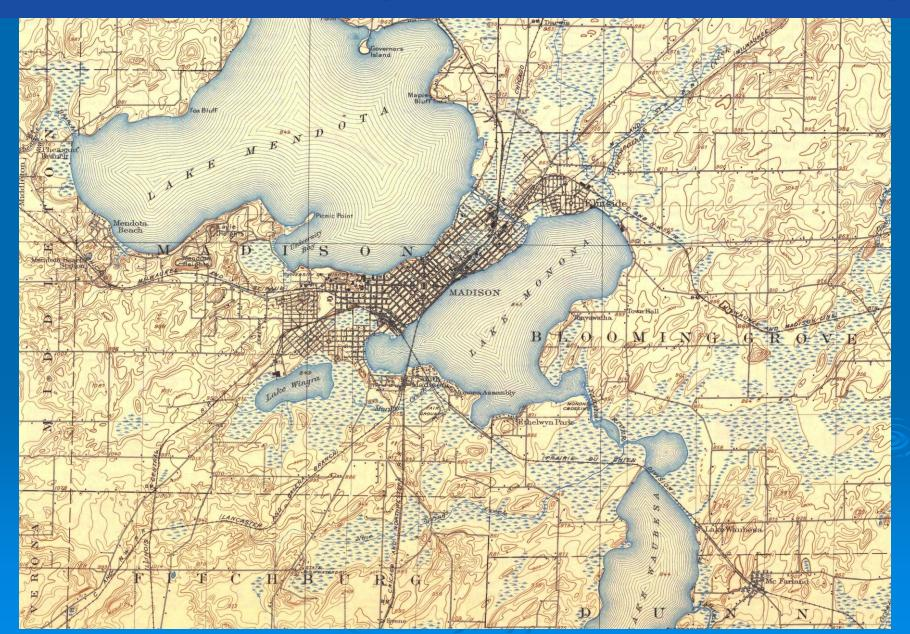
Commerce Dr, Madison, WI

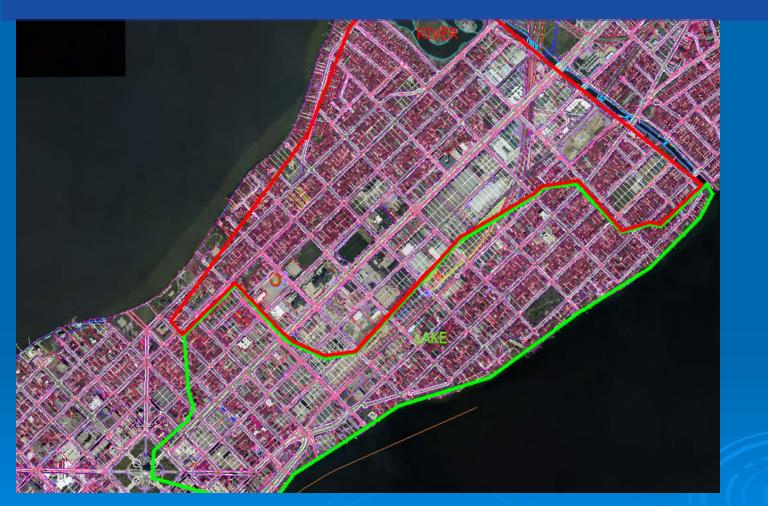
- It typically takes about 2-3 days for water from the watershed to get to Lake Mendota.
- This storm hit mostly the urbanized area so lake response was faster.
- Caution look at the limited watershed area hit by this storm.



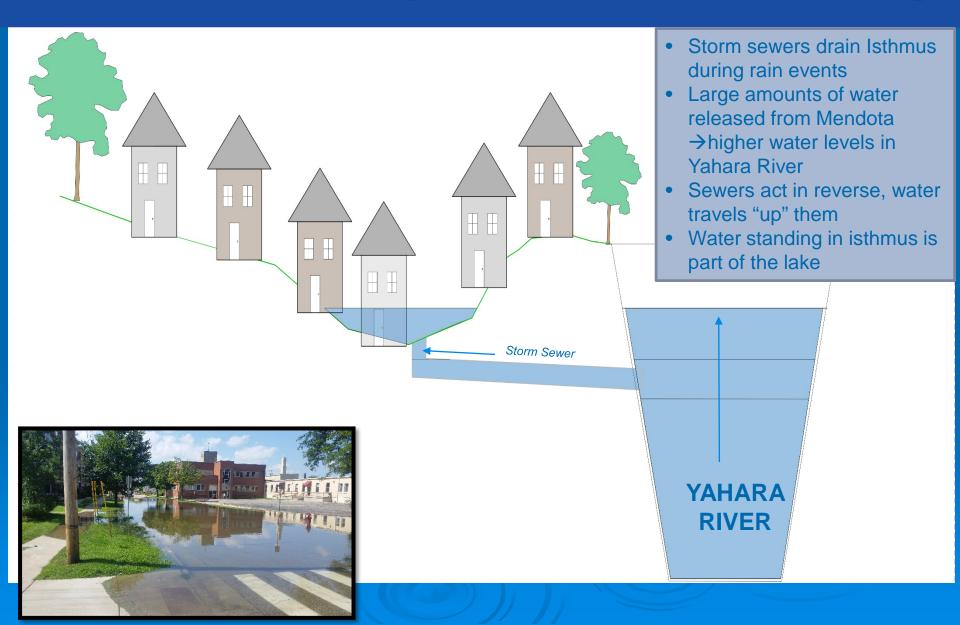
The Issues:

- Low and Enclosed Areas
- Submerged Storm Sewer System
- > Historic Wetlands





These low areas became a backwater of Lake Monona and the Yahara River





Lake Level Flooding – what are we doing?

- Lake Level Management Look at ways to move the water out of Monona, Waubesa and Kegonsa <u>faster</u>.
- Dane County is proceeding with the following:
 - Dredging Monona to Waubesa (to start spring of 2020)
 - Aggressive Aquatic Plant
 Management
 - Structural changes at Tenney Lock house allowing water elevation to reach regulatory 100 year elevation.



Tenney Locks

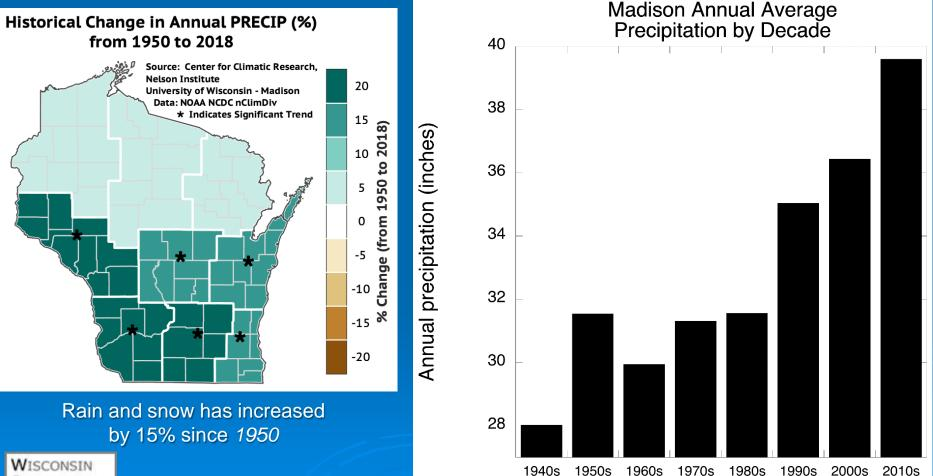
What Does the Future Hold

The Westside of Madison experienced flash flooding events in 2016, 2017 & 2018

The isthmus area flooded in 2018 and was very close to flooding again in 2019.

Where does the data indicate rainfalls are headed in the future?

What Does the Future Hold? Climate Change Concerns



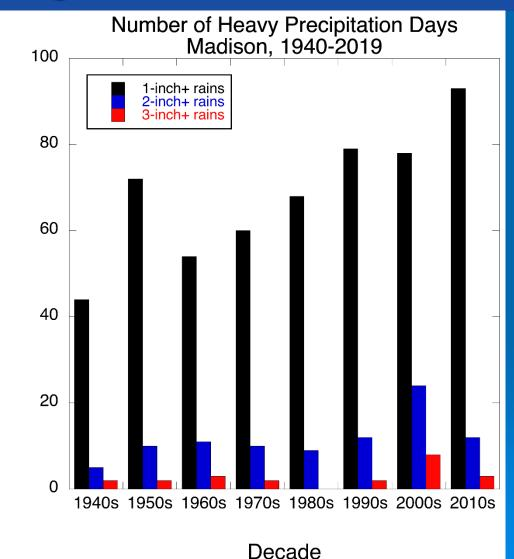


Decade

What Does the Future Hold? Climate Change Concerns

Number of events per decade

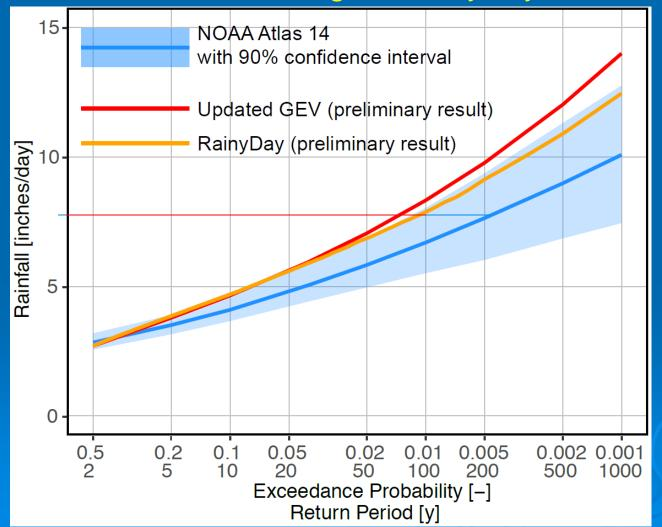
- More rain
- More significant rain events.



Wisconsin's Changing Climate: Impacts and Adaptation. 2011. Wisconsin Initiative on Climate Change Impacts. Nelson Institute for Environmental Studies, University of Wisconsin-Madison and the Wisconsin Department of Natural Resources, Madison, Wisconsin.

What Does the Future Hold? Changing Rainfall Patterns

Professor Dan Wright - RainyDay



24-hour rainfall return periods:

Blue = NOAA Atlas 14

Orange from RainyDay

Red is based on our analysis of roughly 60 years of data from the "Charmany Farm" rain gage, which is off Mineral Point near S. Rosa Rd. City of Madison Ordinances: Existing MGO– New Development

Existing QUANTITY Madison Design Standards for New Development (prior to last August):

- Storm Sewer Pipes 10 Year Event
- Culverts under a road 25 or 50-Year Event
- Drainage of enclosed depressions 25 Year Event
- Roads are expected to act as overflow during extreme events – not modeled in a rigorous manner.
- Detention basins designed to detain the 100-yr event.

City of Madison Ordinances: Existing MGO- New Development

- Existing QUALITY New Development standards:
 - Reduce Total Suspended Solids from new development by 80%
 - Treat Oil & Grease from parking lots
 - Infiltrate 90% of predevelopment infiltration (average annual basis not event driven)
 - Detention of the 1,2,10 & 100 year events to predevelopment levels

City of Madison Ordinances: Proposed MGO– New Development

- Culverts under a road <u>100 Year</u> event
- Storm Sewer Pipes 10 Year event
- Drainage of enclosed depressions <u>100 Year</u> event
- Roads are expected to act as overflow during extreme events – elevations are be modeled
- Public outlots dedicated at low points draining to ponds or greenways. <u>Easements not allowed</u>.
- Lots with prior approved detention at the plat level meeting the 10 year event <u>no longer grandfathered</u> – lots requiring detention (over 20K SF impervious) meet current 100-year detention standard.
- PROPOSED ORD CHANGE Detention for new development to include the design for the <u>200-year event</u>.

City of Madison Ordinances: Proposed MGO– New Development

Proposed Madison Design Standards for New Development:

- No water leaves ROW or public property in <u>100 Year</u> <u>event.</u>
- <u>500-year event</u> is routed through the development water may leave ROW or public lands but no structural flooding.
- <u>Deed restrict properties for minimum opening</u> elevation on buildings where critical (next to ponds/greenways).

City of Madison Ordinances: Proposed MGO– New Development

- NEW DEVELOPMENT what do these changes mean:
- 1) More work by staff to review and design systems
- More dedication of land by developers for overflows
- 3) More dedication of land for additional detention
- 4) Potentially larger pipes
- Increase in volume needed for detention approximately 10-15% - that does not necessarily translate to area directly.

City of Madison Ordinances: Existing MGO– Re-Development

- Existing Re-development QUALITY standards:
 - Reduce Total Suspended Solids from new pavement by 60%
 - Treat Oil & Grease from parking lots
- Existing Re-development QUANTITY standards:
 - NONE

City of Madison Ordinances: Proposed MGO– Re-Development

Madison Design Standards for Re-development:

If re-development has proposed impervious cover <u>that exceeds</u> <u>80%</u> of the existing site impervious cover, the site shall meet the following criteria:

- <u>Reduce peak runoff rates</u> from the site by <u>15%</u> compared to existing conditions during a 10-year design storm.
- <u>Reduce runoff volumes</u> from the site by <u>5%</u> compared to existing conditions during a 10-year design storm.
- The required rate and volume reductions using green infrastructure for at least the first 1/2 inch of rainfall.

City of Madison Ordinances: Proposed MGO– Re-Development

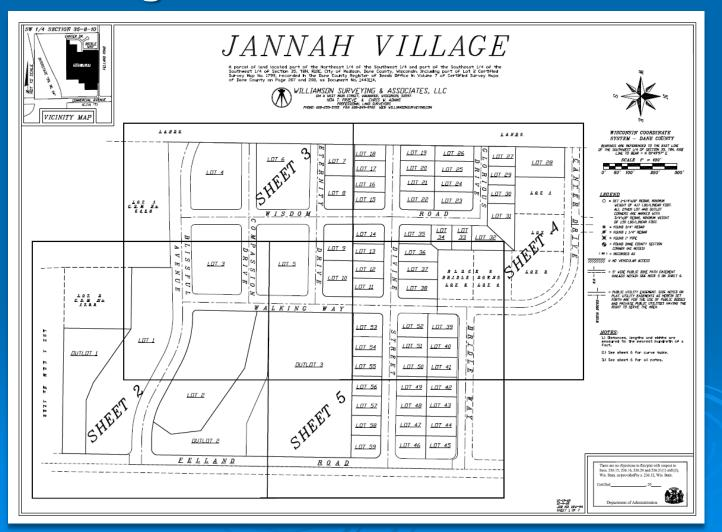
- RE-DEVELOPMENT what do these changes mean:
- 1) Re-development has never had a detention or volume reduction requirement.
- 2) The requirement may be difficult to meet and add expense to projects.
- Requirement to treat with Green Infrastructure (GI) will push new buildings towards the use of green roofs.

City of Madison Ordinances: What did we not propose??

- Considered the use of a Madison specific Intensity-Duration-Frequency curve (IDF curve)
 - We opted to go to detention of the 200year in new development using the NOAA Atlas 14.

EXAMPLES: New Development

Jannah Village - New Subdivision



EXAMPLES: New Development

Jannah Village - New Subdivision

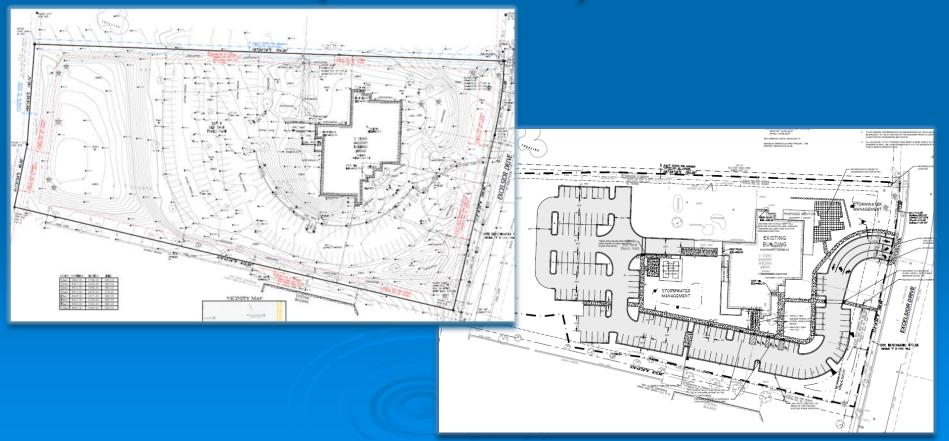
 > 200-year storm was run through HydroCAD models
 > The required storage went from 322,277 cubic feet (100 yr storm) to 353,342 cubic feet (200 yr storm). An increase of 31,065 cubic feet or ~10%.

The additional water wasn't causing the ponds to overtop so <u>they wouldn't have had to</u> <u>change the design</u>.

EXAMPLES:

New Development and Redevelopment

Case #1 Old Sauk Trails Business Park – Building additions and minor exterior modifications (Excelsior Dr)



EXAMPLES:

New Development and Redevelopment

- Case #1 Old Sauk Trails Business Park (cont.)
- This is considered both new development and redevelopment
- New Development portion:
- > Adding 130,800+/- impervious
 - Added impervious area <u>exceeds 20,000 sf</u>
 - NEW REQUIREMENTS WOULD APPLY
- > Ex. ordinance 100-yr rate control req'd.
 - PROPOSED ordinance <u>200-yr rate control is req'd</u>. The increase in volume from the 10-yr to 200-yr is 61,000 cf (19%).

EXAMPLES:

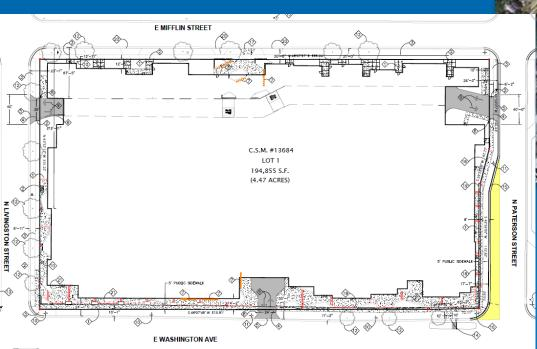
New Development and Redevelopment Case #1 Old Sauk Trails Business Park (cont.)

Redevelopment portion:

- Impervious area <u>exceeds 80%</u> of the existing site impervious area
 - NEW REQUIREMENTS WOULD APPLY
 - Reduce the 10-year storm event peak discharge rate by 15% compared to existing conditions
 - Reduce the 10-year storm event site runoff volume by
 5% compared to existing conditions
 - Green infrastructure req'd for the first 0.5" of rain over the total site impervious area.

EXAMPLES: Redevelopment

Case #2 Galaxie on E. Washington – full demolition and construction of new building





EXAMPLES: Redevelopment

Case #2 Galaxie on E. Washington (cont.)

Existing ordinance – site was fully impervious – no Stormwater requirements.

Impervious area <u>exceeds 80%</u> of the existing site impervious area

 \Rightarrow NEW REQUIREMENTS WOULD APPLY

EXAMPLES: Redevelopment

Case #2 Galaxie on E. Washington (cont.)

- Reduce the 10-year storm event peak discharge rate by 15% compared to existing conditions
- Reduce the 10-year storm event site runoff volume by 5% compared to existing conditions
- Green infrastructure required that captures at least the first 0.5" of rain over the total site impervious area.
- LIKELY BEST WAY TO COMPLY IS GREEN ROOF OR WATER REUSE

Questions and Discussion

