

Public Involvement Meeting #1 Autumn Ridge Path

(Milwaukee Street – Ziegler Road)



Introductions & Project Contacts

Chris Dawson

City of Madison Engineering
(608) 266-4093

cdawson@cityofmadison.com

Chris Petykowski, P.E.
City of Madison Engineering
(608) 267-8678
cpetykowski@cityofmadison.com

Darren Fortney, AICP, LEED-GA
SEH Inc.
(608) 620-6191
dfortney@sehinc.com

Hannah Mohelnitzky
City of Madison Engineering
Public Information Officer
(608) 242-6003

hmohelnitzky@cityofmadison.com

Alder Grant Foster
City of Madison Common Council
district15@cityofmadison.com





Meeting Outline & Expectations

6:00 - 6:15	Open House
6:15 – 6:30	Welcome & Project Presentation
6:30 – 6:45	Q & A / Comments
6:45 - 8:00	Open House









Meeting Goals

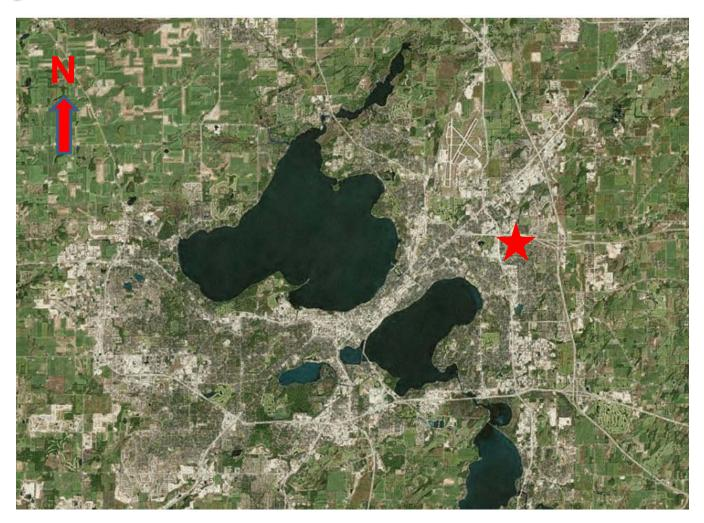


- Purpose & Need of the Project
 - Benefits to the Community
- Preliminary Design Features
 - Pathway & Structures
 - Aesthetics & Lighting
- Project Schedule
 - Design and Construction
- Provide Feedback & Ask Questions





Project Overview







Project Overview – "Concept"







Project Purpose & Need



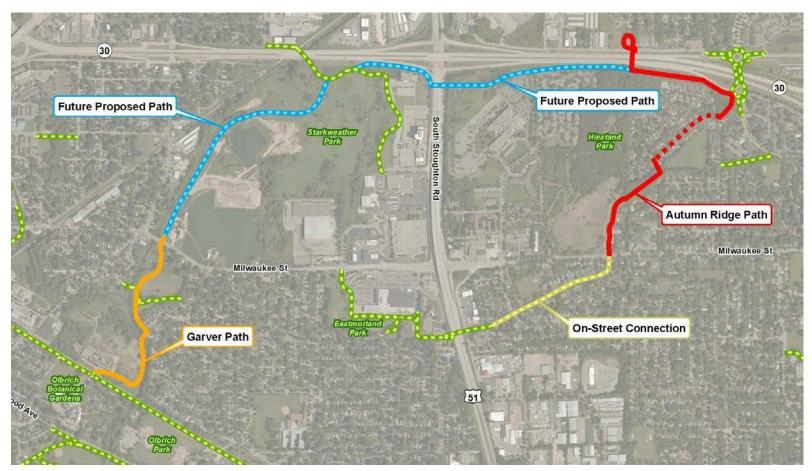
- System Connectivity Through Series of Paths and Low Volume Streets
- Link Eastside Neighborhoods,
 Parks and Commercial Areas to
 Capitol City Path and Downtown
- Remove Barriers (Hwy 30 Crossing)







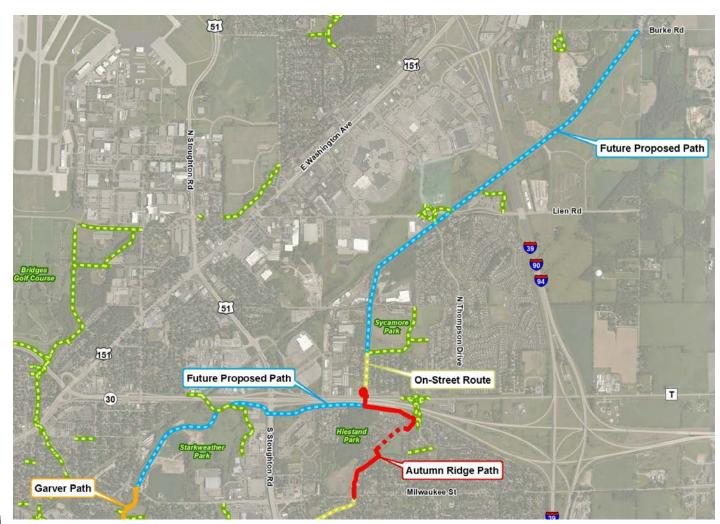
Future Pathway Network







Future Pathway Network







Proposed Improvements - Path



Typical Section

- 10-ft Wide Asphalt Path
- 14-ft Clear Width Across Structures, With Vertical Protection



Use Path









Hiestand Park: 4(f) Resource Evaluation & Documentation:

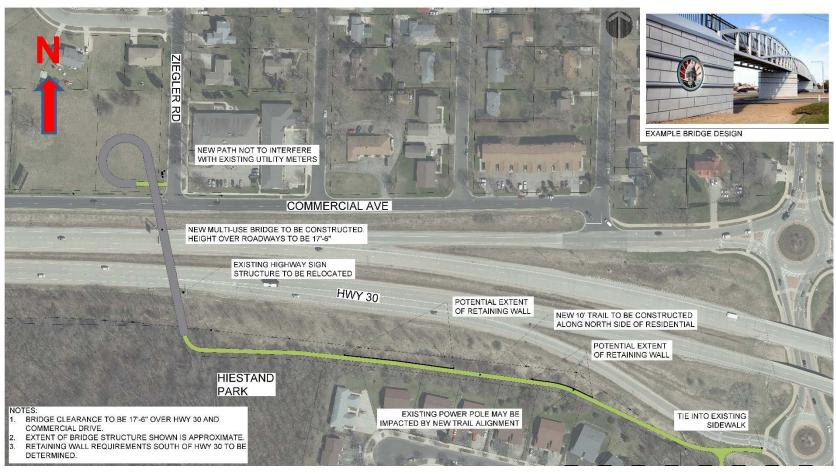
Special consideration given to certain park lands and conservation areas as well as to National Register or Register eligible historic sites.
















Proposed Improvements - Structure









Pathway Lighting

- Along Path
 - User Safety & Security
 - On "All" Night
- LED Fixtures with Spill Control Feature
 - 3000K Color Temperature
 - 20-ft Poles
- Shielded Lighting







Project Schedule & Costs

Fall 2019 - Winter 2020

- Preliminary Design
- Environmental Document

Spring 2020

2nd Public Involvement Meeting

Spring 2021

Final Design

Spring 2023

Construction (Dependent on budgeting and/or grant award)

Anticipated Construction Costs

OF MADIO

- \$4.2 Million
 - \$1.0 M (Path)
 - \$3.2 M (Structure)



Project Information & Website

https://www.cityofmadison.com/engineering/projects/autumn-ridge-path

City of Madison / Engineering / Projects / Autumn Ridge Path

Autumn Ridge Path



Last Updated: 10/10/2019

Project Details

The Autumn Ridge Path is a proposed multi-use path that will connect users between Milwaukee Street and Commercial Avenue north of Highway 30. The proposed path will include a bridge overpass of Highway 30.

Public Information Meetings, discussions with Alders, and input from various committees and boards will be utilized to determine a preferred alternative for construction. More information regarding the first Public Information Meeting will be provided as the date approaches.

Tentative Project Schedule

First Public Information Meeting - Fall 2019 Preliminary Design - Winter/Spring 2020 Second Public Information Meeting - Spring 2020 Final Design - Spring 2021 Construction - Spring 2023

Project Details

- Project Type: Bike
- 4302 Milwaukee Street Madison, VM 53714
- Area: East
- ## Aldermanic District(s): District 3, District 15
- Project Status: Planning

Project Contact:

Chris Dawson 608-261-5537

cdawson@cityofmadison.com

I≡ Active Project List

Subscribe to Email List:

Subscribe to the Bike Madison Updates email list

Email: * required





Please Return by November 22, 2019



Subscribe

for Email

Updates

Additional Input Requested: "Potential American Family Connector"







Comments or Questions?



