7:00 - 7:15	Welcome	
7:15 - 8:15	Presentation	
8:15 - 8:30	Presentation Q & A	
8:30 - 9:00	Small Group	
	Discussions	

Watershed Studies 2019

City of Madison Engineering Division



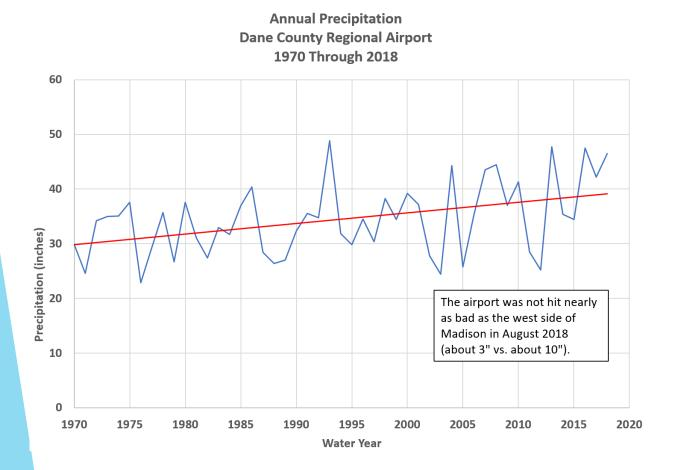
Evening Overview

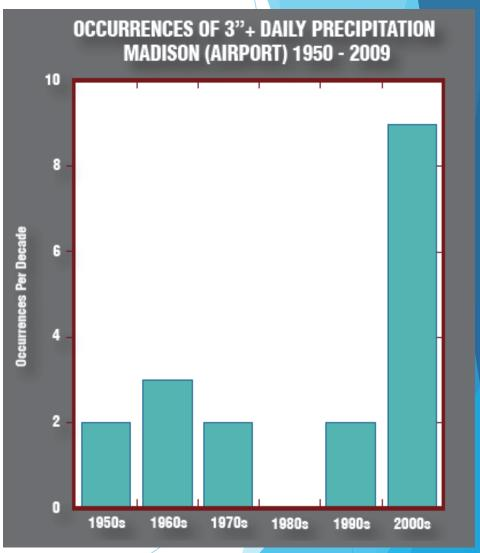
- Welcome (Hannah Mohelnitzky, City of Madison)
- Presentation (Aaron Volkening, Stantec)
- Q&A (facilitated by Hannah Mohelnitzky, City of Madison)
- Wrap Up (Hannah Mohelnitzky, City of Madison)
- Breakout to Small Groups (City of Madison Staff, Stantec Staff)

Presentation Overview

- 1. Why We Are Here
- 2. 100-Yr Storm Definition
- 3. Where the Water Goes
- 4. Reasons for Flooding Issues
- 5. Watershed Study Goals
- 6. Next Steps
- 7. Property Owner Responsibilities
- 8. How to Stay Involved

- More rain
- More rain events greater than 3"






Wisconsin's Changing Climate: Impacts and Adaptation. 2011. Wisconsin Initiative on Climate Change Impacts. Nelson Institute for Environmental Studies, University of Wisconsin-Madison and the Wisconsin Department of Natural Resources, Madison, Wisconsin.

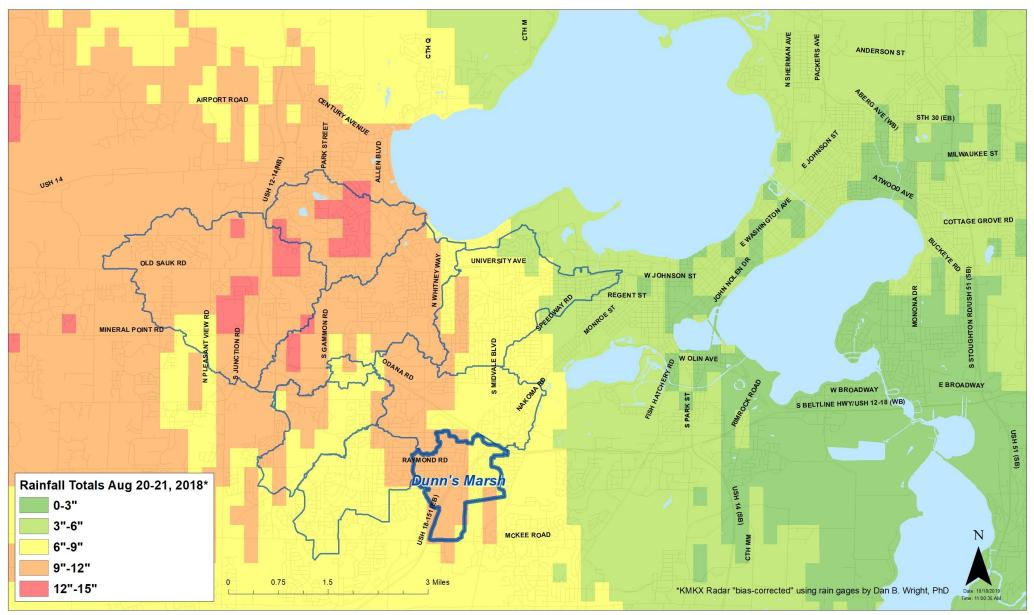
Recent Rain Events

- July 21, 2016: 2.41" in 2 hours
- June 16, 2018: 1.54" in 2 hours
- August 20, 2018: 6.72" in 14 hours




E Johnson Street, Madison, WI

Rainfall Totals August 20-21, 2018



KMKX Radar that was "bias corrected" using rain gauges by UW Professor Dan Wright

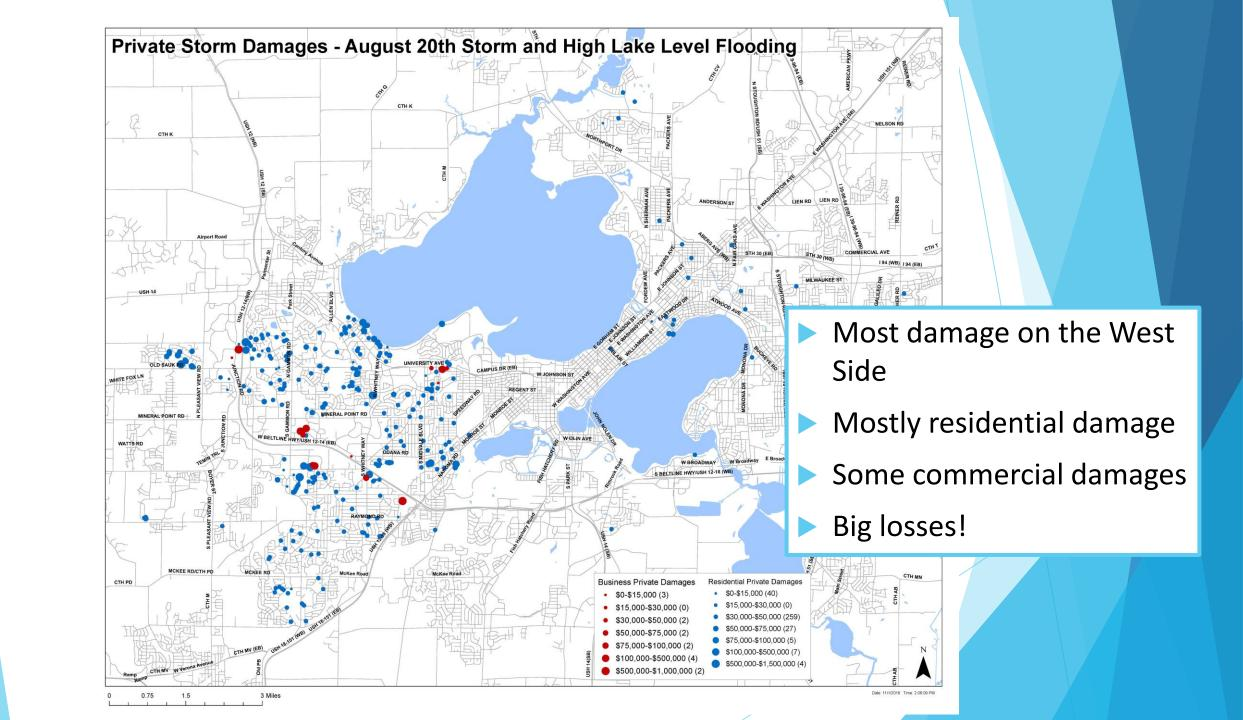
- Recent storms have amplified known inadequacies
- Recent storms have revealed new storm sewer deficiencies
- ⇒ Result: flood damage



Deming Way, Madison, WI

- August 20th event: substantial damage
 - Public infrastructure: \$4 million
 - Private property: reported \$17.5 million, estimated \$30 million





- Recent storms have amplified known inadequacies
- Recent storms have revealed new storm sewer deficiencies
- ⇒ Result: flood damage

- City's plan
 - Complete watershed studies of impacted areas
 - Develop solutions from watershed studies



Deming Way, Madison, WI

100-Year Storm Definition

The "100-Year" Storm

- Annual exceedance probability (AEP): chance that a rainfall event will occur in one year.
- > 100-yr storm = 1/100 (1%) AEP
 - Does NOT mean that a storm will only occur once in 100 years.
 - During a 30-year mortgage, there's a 26% chance of experiencing a 100-year (1%) event.

Annual		Return Period or
Exceedance	Chance of	Average
Probability	occurring in 1	Recurrence
(AEP)	Year	Interval (ARI)
100%	1 in 1	1-year
50%	1 in 2	2-year
10%	1 in 10	10-year
4%	1 in 25	25-year
1%	1 in 100	100-year
0.10%	1 in 1000	1000-year

Historic Rain Events: In Context

Recent Rain Events

- > July 21, 2016: 2.41" in 2 hours
 - ▶ 10% chance of occurring each year
- June 16, 2018: 1.54" in 2 hours
 - > 75% chance of occurring each year
- August 20, 2018: 6.72" in 14 hours
 - Less than a 1.0% chance of occurring each year



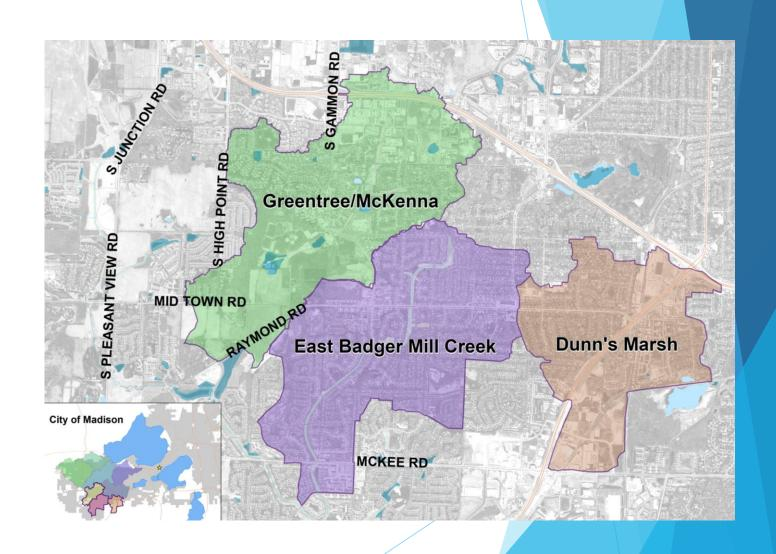
All rainfall totals taken from the Weather Underground Camelot Dr station (KWIMADIS87) in Madison, WI.

E Johnson Street, Madison, WI

Where the Water Goes

What's a watershed?

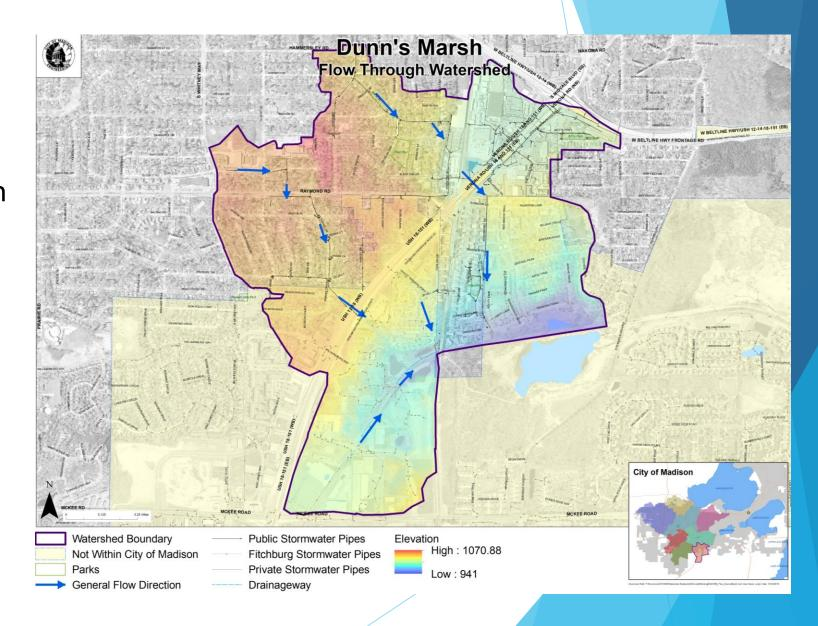
- A watershed is the area of land that drains precipitation (rain, snow, etc.) to a common low point, such as an inlet, stream, or lake.
- Determined by surface terrain and underground pipe system.



Where the Water Goes

Dunn's Marsh Watershed

- Dunn's Marsh watershed includes portions of Madison and Fitchburg.
- Approximately 3/5 of the watershed is in the City of Madison.



Where the Water Goes: Sewer Systems

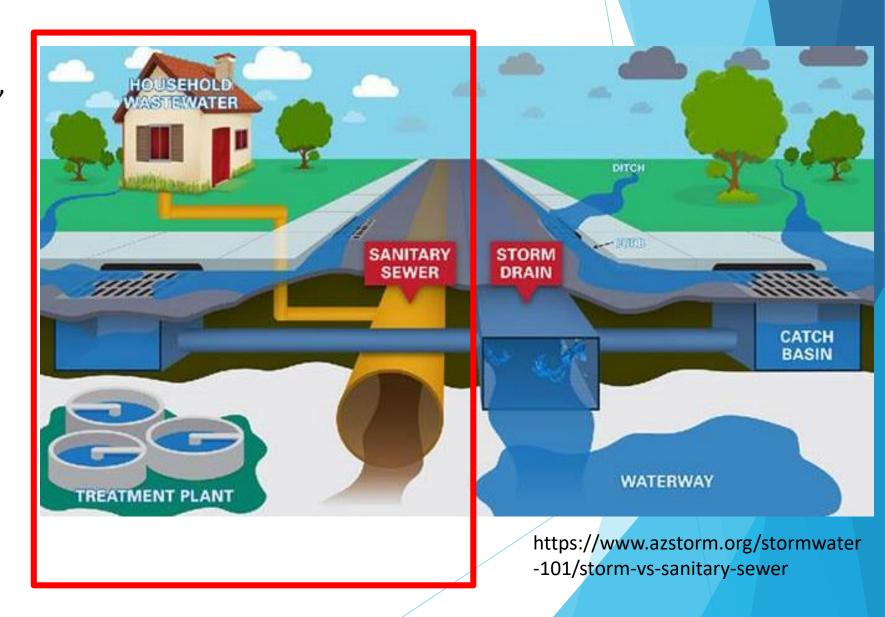
- Madison has separate storm and sanitary sewers
- Storm sewer system is NOT the same as the sanitary sewer system



https://www.azstorm.org/stormwater -101/storm-vs-sanitary-sewer

Where the Water Goes: Sanitary Sewer

- Sanitary sewer drains residential (toilets, showers, kitchen sinks, etc.), commercial and industrial wastewater streams
- Sanitary sewer transports wastewater to Madison Metropolitan Sewerage District (MMSD) treatment plant
- Sanitary infrastructure includes:
 - Manholes
 - Household lateral pipes
 - Main collector pipes



Where the Water Goes: Storm System

- Our stormwater drains to local surface waters
- We try to treat for nutrients and sediment
- Storm infrastructure includes:
 - Curbs and gutters
 - Inlets
 - Pipes
 - Channels (greenways)
 - Ponds





Where the Water Goes: Storm System in Madison



Greenway at Owen Conservation Park



Above: 96" pipe on University Ave (2013) Below: storm sewer inlet on W Doty St



Reasons for Flooding Issues

- In Spring Harbor Watershed, flooding is mostly not driven by Lake Mendota level
- Lake Mendota level: controlled by Dane County
 - ► Tenney Lock
- Yahara Lakes function as a system
 - Solution to problems is increased conveyance through lake chain
- Website: https://lwrd.countyofdane.com/Yah ara-Chain-of-Lakes-Lake-Levels-Task-Force



https://www.wiscontext.org/yahara-watershed

Reasons for Flooding Issues

- ► Flash flooding: when storm sewer system cannot handle high amounts of rain
- Comparative example: a traffic jam
 - ► Too many cars of the Beltline during rush hour → backups happen
- During a storm, more water tries to move through the storm sewer system → backups happen



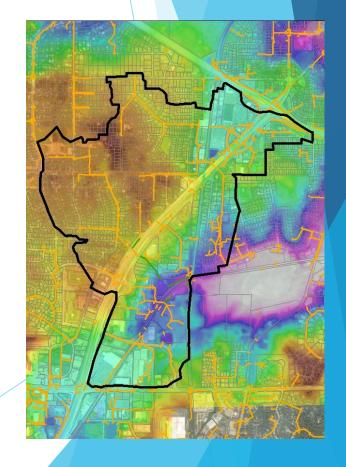
Beltline, looking west from Park Street, WisDOT

Reasons for Flooding Issues

- ▶ Tools have changed in the last five decades.
- Old tools made data gathering and stormwater modeling difficult.



VS.

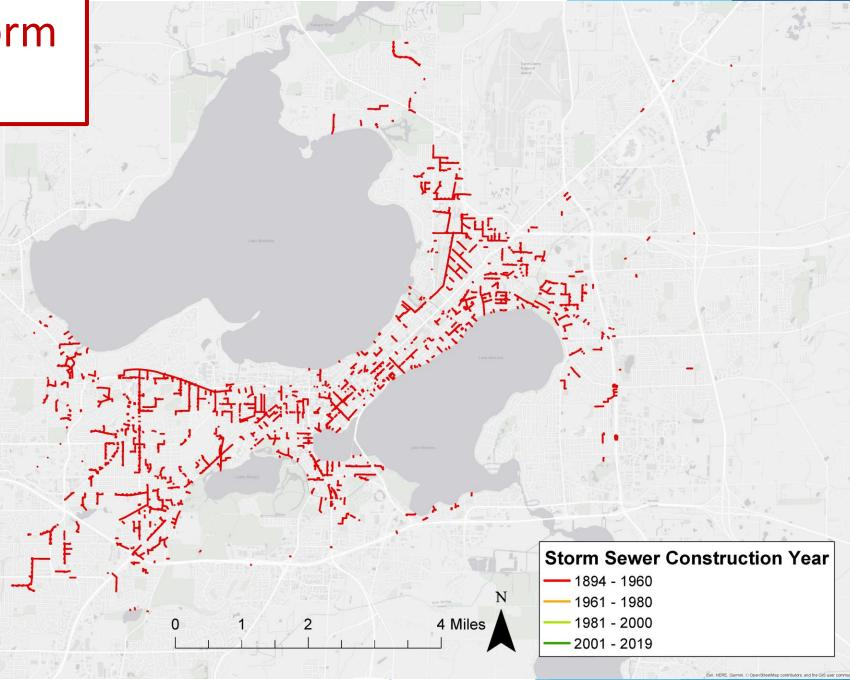


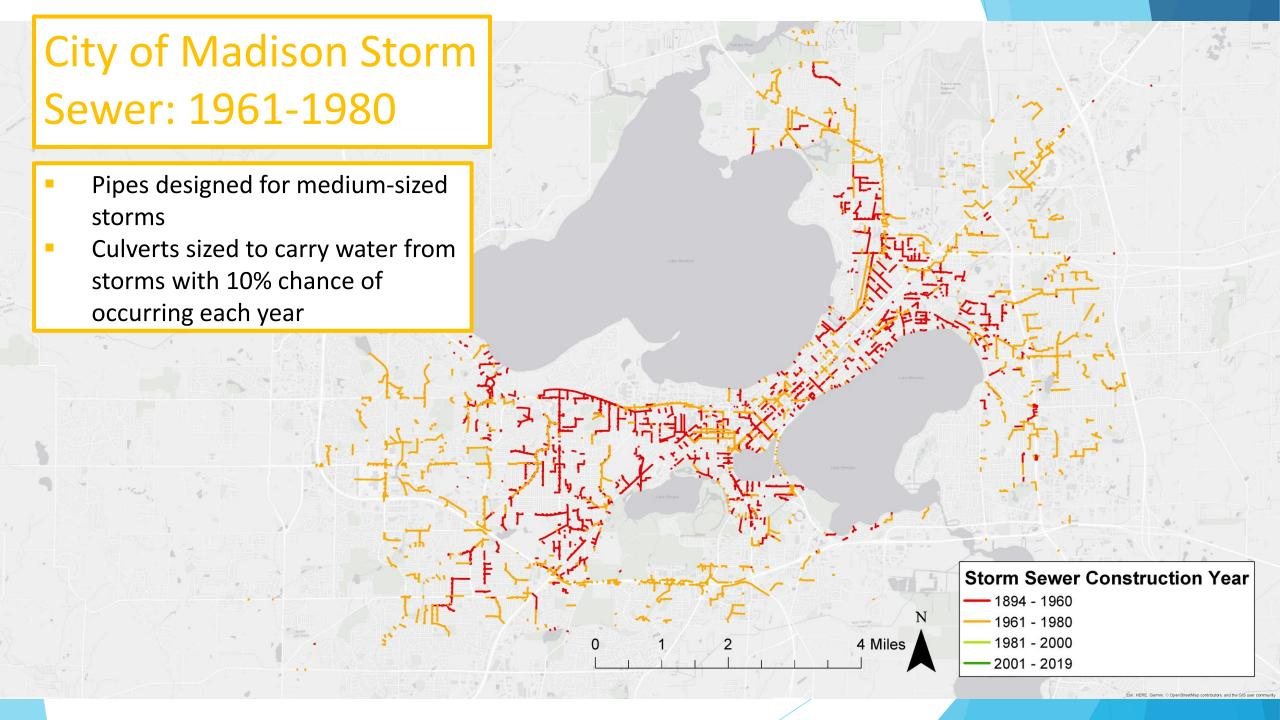
Reasons for Flooding Issues: Changing Design Standards

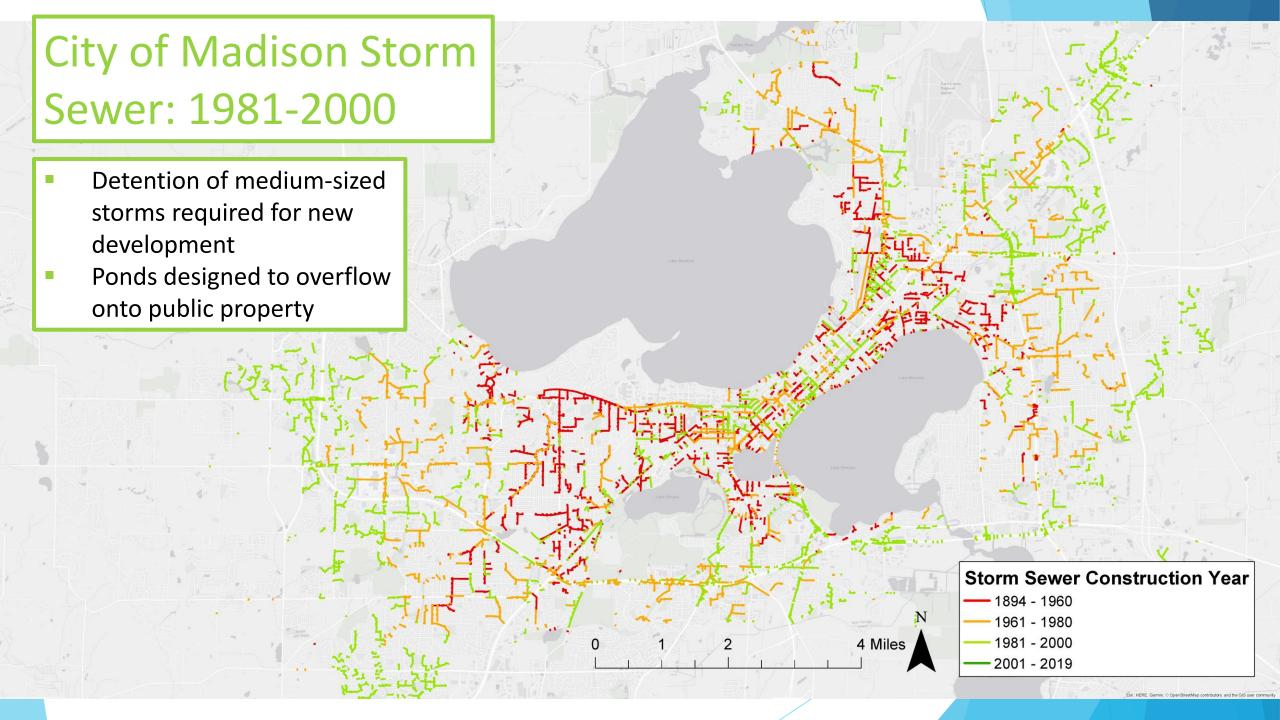
- Changing public design standards and past limited private design standards have led to flash flooding.
- Lax historical building requirements created hard-to-solve flooding problems on private property which cannot be easily corrected.

City of Madison Storm Sewer: 1894-1960

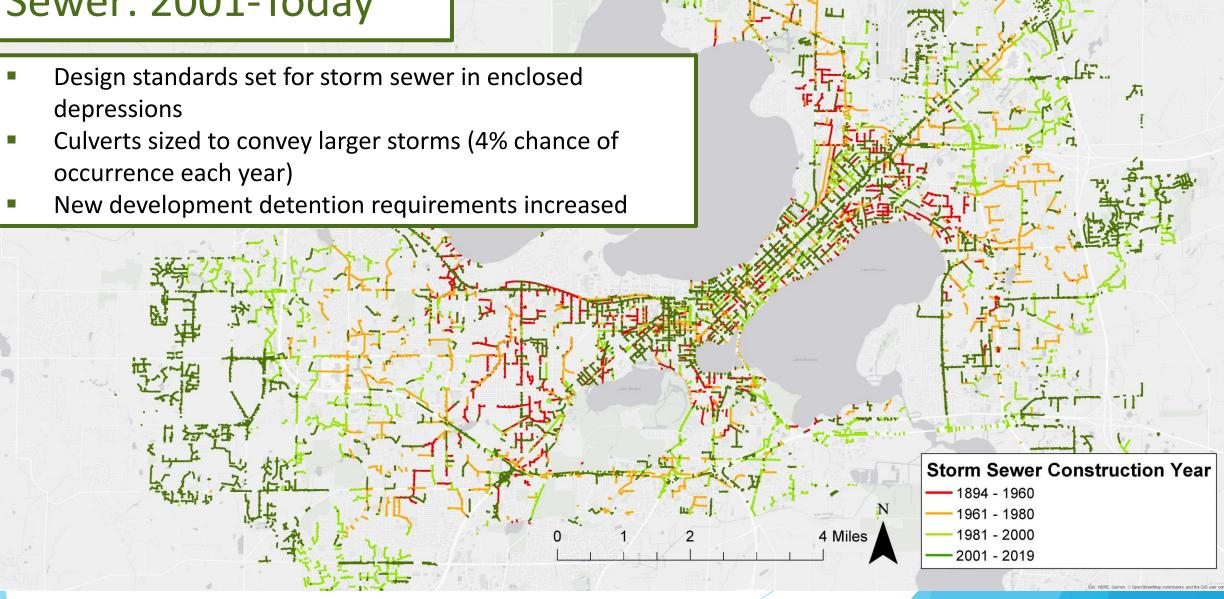
- Rule of thumb design
- No flood control







City of Madison Storm Sewer: 2001-Today



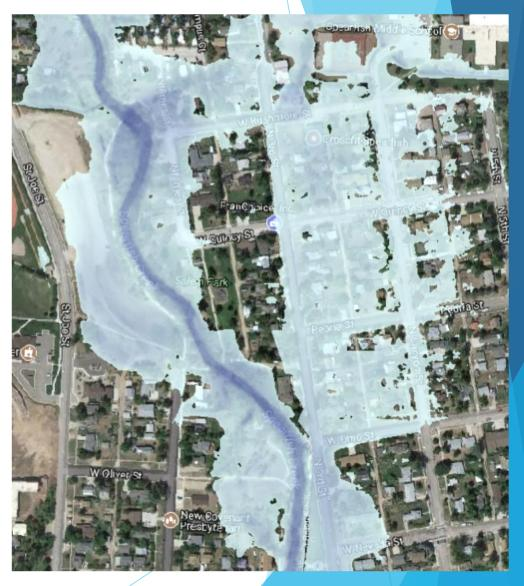
Why Replacement Takes Time

- Road reconstruction, storm sewer is expensive but long-lasting
 - Road reconstruction cost = approximately \$500-\$2,000/ft
 - 2% City infrastructure is upgraded annually
 - Average life:
 - ➤ Street=30-50 years
 - ▶ Pipes=50-100 years
- Storm Water Utility bill
 - ▶ 2018 increased 2.3% (avg. residential increase of \$2.15/year)
 - > 2019 increased 10.1% (avg. residential increase of \$9.60/year)



96" pipe tunneling on University Ave, Madison, WI (2013)

► Find out why flooding happens in certain locations.



Example output from watershed modeling

- ► Find out why flooding happens in certain locations
- System goals
 - ► Eliminate flooding from storm sewer during storms with a 10% chance of occurring each year (4" in a day)



N. High Point Road at Old Sauk Road, Madison, WI

- Find out why flooding happens in certain locations
- System goals
 - ► Eliminate flooding from storm sewer during storms with a 10% chance of occurring each year (4" of rain in a day)
 - ► Cars can pass down the middle (highest) part of the street during a storm with a 4% chance of occurring each year (~5" of rain in a day)



Winding Way, Madison, WI

- ► Find out why flooding happens in certain locations
- System goals
 - ► Eliminate flooding from storm sewer during storms with a 10% chance of occurring each year (4" of rain in a day)
 - ➤ Cars can pass down the middle (highest) part of the street during a storm with a 4% chance of occurring each year (~5" of rain in a day)
 - Structure (buildings, infrastructure and homes) and major roadway damage is eliminated for storms with a 1% chance of occurring each year (6.5" of rain in a day)



Regent St at Kenosha Ave, Madison, WI

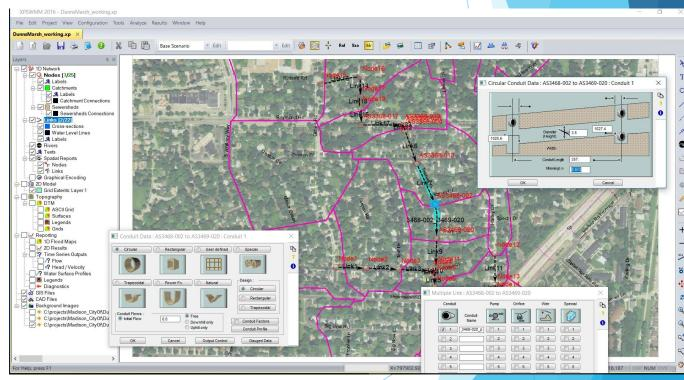
- Find out why flooding happens in certain locations
- System goals
 - ► Eliminate flooding from storm sewer during storms with a 10% chance of occurring each year (4" of rain in a day)
 - ➤ Cars can pass down the middle (highest) part of the street during a storm with a 4% chance of occurring each year (~5" of rain in a day)
 - Structure and major roadway damage is eliminated for storms with a 1% chance of occurring each year (6.5" of rain in a day)
 - ► Flooding extents known during storms with a 0.2% chance of occurring each year (8.96" of rain in a day)



Tenney Park, Madison, WI

► Find out why flooding happens in certain locations

- System goals
- Test solutions
 - Lots more detail gets added in final design
 - Will help prioritize and budget future projects



Initial Dunn's Marsh XP-SWMM Model

Watershed Study Limitations

- ► Retrofitting infrastructure takes time and money
- Repairs are not always easy, popular, or cheap
- Not always a good solution
- Property owners will need to create solutions too
- Solutions will need broad community cooperation
- Groundwater problems not easily addressed by watershed modeling and surface infrastructure

Next Steps

Model Existing Conditions & Predict Future Flood Risk

Analyze Solutions on Watershed Scale, Rank & Budget

Create
Drainage
Model

Identify Flooding Impacts Develop Engineering Solutions

Prioritize & Budget

Create
Drainage
Model

Identify Flooding Impacts Develop
Engineering
Solutions

- Gather model input data
- ► Install equipment and measure rainfall and channel flow
- Build computer models to represent rainfall-runoff-routing
- Compare model to data
- Determine extent of past flooding

Create Drainage Model

- What does modeling the Dunn's Marsh watershed involve?
 - ▶ Watershed area: 760 acres (~1.2 square miles); Madison (441 ac); Fitchburg (319 ac)
 - ▶ 17.9 miles of City-owned storm sewer
 - 2,337 feet of City-owned major drainage-ways (open channels)
 - 6 stormwater detention basins / ponds
 - ► About 160 commercial/industrial lots, ~1,000 residential lots
 - ~297 City-owned inlets

Create Drainage Model

What you might see in the watershed





USGS station (left) and stage gauge (above). Photos courtesy of Bill Selbig (USGS).



Above: surveyor in the field. Photo courtesy of Amber Lefers (AE2S).

Create
Drainage
Model

Identify Flooding Impacts Develop
Engineering
Solutions

Prioritize & Budget

See how well existing storm sewer system meets goals



Commerce Drive near Plaza Drive, Madison, WI

Create
Drainage
Model

Identify Flooding Impacts Develop
Engineering
Solutions

- Must be holistic
- ► Not "move the problem elsewhere"
- ► Account for climate change
 - Look at **trending increases** in storm frequency and intensity
- Consider long term maintenance needs
- Provide benefits relative to cost

Create
Drainage
Model

Identify Flooding Impacts Develop
Engineering
Solutions

- Must be holistic
- ▶ Not "move the problem elsewhere"
- ► Account for climate change
 - Look at **trending increases** in storm frequency and intensity
- Consider long term maintenance needs
- Provide benefits relative to cost

Create
Drainage
Model

Identify Flooding Impacts Develop
Engineering
Solutions

- Must be holistic
- ► Not "move the problem elsewhere"
- Account for climate change
 - Look at trending increases in storm frequency and intensity
- Consider long term maintenance needs
- Provide benefits relative to cost

Create
Drainage
Model

Identify Flooding Impacts Develop
Engineering
Solutions

- Must be holistic
- ► Not "move the problem elsewhere"
- ► Account for climate change
 - Look at **trending increases** in storm frequency and intensity
- Consider long term maintenance needs
- Provide benefits relative to cost

Create
Drainage
Model

Identify
Flooding
Impacts

Develop Engineering Solutions

- Must be holistic
- ► Not "move the problem elsewhere"
- ► Account for climate change
 - Look at **trending increases** in storm frequency and intensity
- Consider long term maintenance needs
- Provide benefits relative to cost

Create
Drainage
Model

Identify Flooding Impacts

Develop Engineering Solutions

Prioritize & Budget

What are some general options?

- Improve pipe and/or inlet capacity
- Safe overflow paths
- Reroute flow
- Increase storage / detention
- Flood-proof buildings
- Local landscaping / grading
- Solutions on private property to structures or land



Create
Drainage
Model

Identify
Flooding
Impacts

Develop
Engineering
Solutions

- Improvements require time and money
 - Some solutions are long-term, sustained community efforts (green infrastructure)
 - Some solutions are discrete, high capital-cost projects (box culverts, pond, etc.)
- Solutions prioritized based on:
 - Frequency, severity and damage (cost-benefit)
 - Emergency response routes
 - Areas with other projects scheduled (road repair, etc.)
 - Within a Neighborhood Resource Team area

Winter – Spring 2020:

Create and Calibrate Model

Spring – Summer 2020:

2nd Public Meeting Fall 2020: 3rd

Public Meeting













Spring 2020:

Identify Flood Impacts Summer – Fall 2020:

Evaluate Solutions

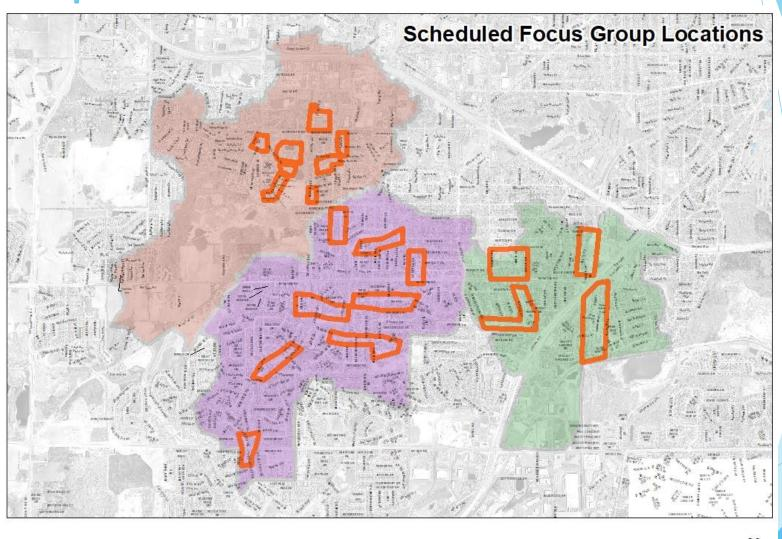
End of 2020: Complete Watershed Study

Focus Groups

- Here's why you should come:
 - We hosted nearly 30 focus groups in the past two months
 - Our engineers come out to you, in your neighborhood
 - Walk and talk
 - Get questions answered
 - Residents shared:
 - ▶ 1) Flooding experiences
 - > 2) Maintenance concerns
 - ▶ 3) Feelings on potential solutions



Focus Groups







- ► Self-report Online Survey: document and share data during rain events
 - www.cityofmadison.com/flooding

WE NEED YOU TO REPORT ON-LINE TO **INFORM OUR STUDY!**

- ► Understand local drainage and how to protect your property
- ► Install backflow preventers and sump pumps
- Consider supplemental insurance
- ► Focus group participation

Report Flooding & Damage

please use this form to report Non-Emergency issues only.

- Emergencies: If you or someone else is at risk or needs help, or if the maintenance item is an
- Stormwater Emergencies: If clogged grates or blocked waterways are causing an imminent threat to your property, please call (608) 266-4430

Please use this form to report flooding and damage to private property or public lands, including City parks. This form is for reporting flooding in the City of Madison only.

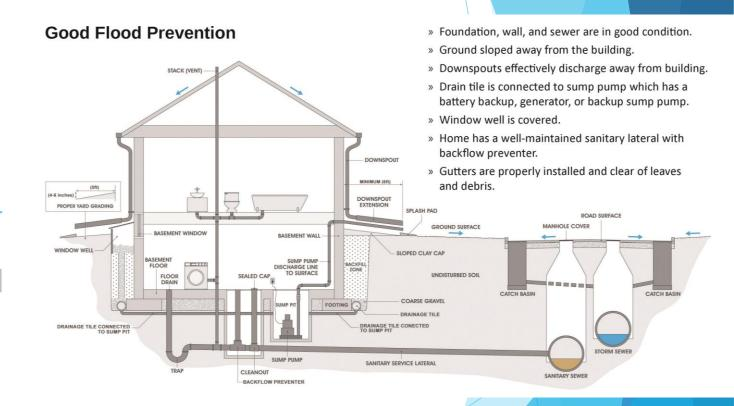
We will use this information to prioritize repairs and to plan for upgrades to our City stormwater infrastructure to reduce flooding damage in the future. Thank you for your time.

Flooding Type

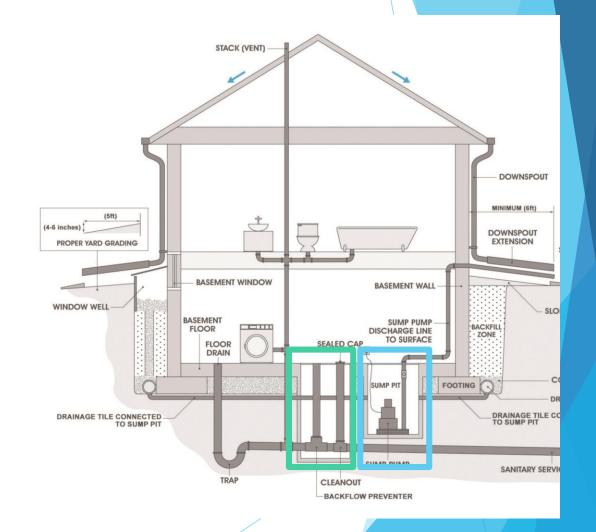
Flooding Type * required

- O Home or Building (Private Property)
- O Street Flooding
- O Park, Bike Path, Pond or Greenway, or Other

- ► Self-report Online Survey
- Understand local drainage and how to protect your property
 - www.cityofmadison.com/flood protection
- Install backflow preventers and sump pumps
- Consider supplemental insurance
- ► Focus group participation



- ➤ Self-report Online Survey
- Understand local drainage and how to protect your property
- Install backflow preventers and sump pumps
- Consider supplemental insurance
- ► Focus group participation



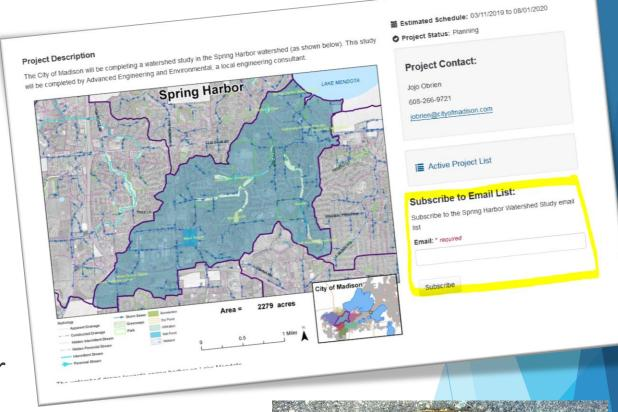
- ➤ Self-report Online Survey
- ► Understand local drainage and how to protect your property
- Install backflow preventers and sump pumps
- Consider supplemental insurance contact your private insurance agent for more information
- ► Focus group participation

- ➤ Self-report Online Survey
- ► Understand local drainage and how to protect your property
- Install backflow preventers and sump pumps
- ► Consider supplemental insurance
- ► Focus group participation: for regional issues that affect more than one person

- ▶ Be a good neighbor! Understand how your water could have negative impacts on your neighbor's property.
- Install rain gardens and/or rain barrels etc.
- ► Have a plan to protect yourself during a flash flood warning.
- ▶ Become a better steward of your watershed.
 - ► Adopt an Inlet
 - Remove leaves from the street
 - http://www.ripple-effects.com/

How to Stay Involved

- www.cityofmadison.com/flooding
 - Report Flooding Survey
 - ► Individual Watershed Studies Pages
 - ➤ Sign up for updates!
 - How you can prevent flooding at your home
 - Everyday Engineering Podcast
 - ► Historic Flooding and Basement Drainage episodes
 - Focus Groups





Project Recovery

- A community-based program providing outreach, crisis counseling, and support to communities impacted by severe storms, flooding, landslides, straight-line winds, and tornadoes in the summer of 2018.
- Contact Project Recovery
 - By phone: 1-844-260-7029 (toll free)
 - By email: ProjectRecovery@couleecap.org



A Resource for Wisconsin Flood and Severe Storm Victims

Next PIM

- ➤ Spring Summer of 2020
 - Present stormwater and flood model findings
 - Specific to the watershed
 - Refine data and model
 - Use as a 'fact check' with residents

Contact Information

City Contact Info:

Dunn's Marsh:	Caroline Burger	<u>cburger@cityofmadison.com</u>	(608) 266-9721
East Badger Mill Creek:	Matt Allie	mallie@cityofmadison.com	(608) 266-4058
Greentree/McKenna:	Matt Allie	mallie@cityofmadison.com	(608) 266-4058



Questions and Answers