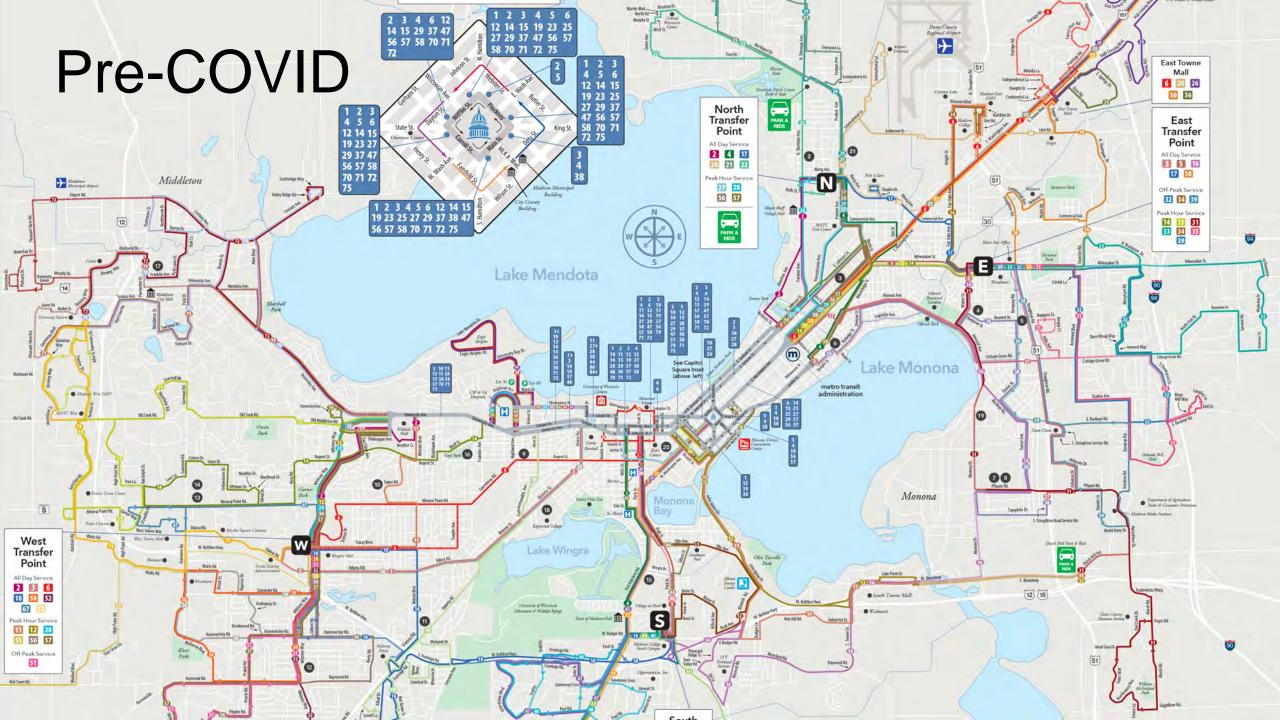


Walnut Grove – Tamarack Trails Neighborhood Association April 6, 2022

 The Metro Transit Network Redesign will design a route system that will better meet the needs of Madison area residents and businesses.



www.MyMetroBus.com/Redesign



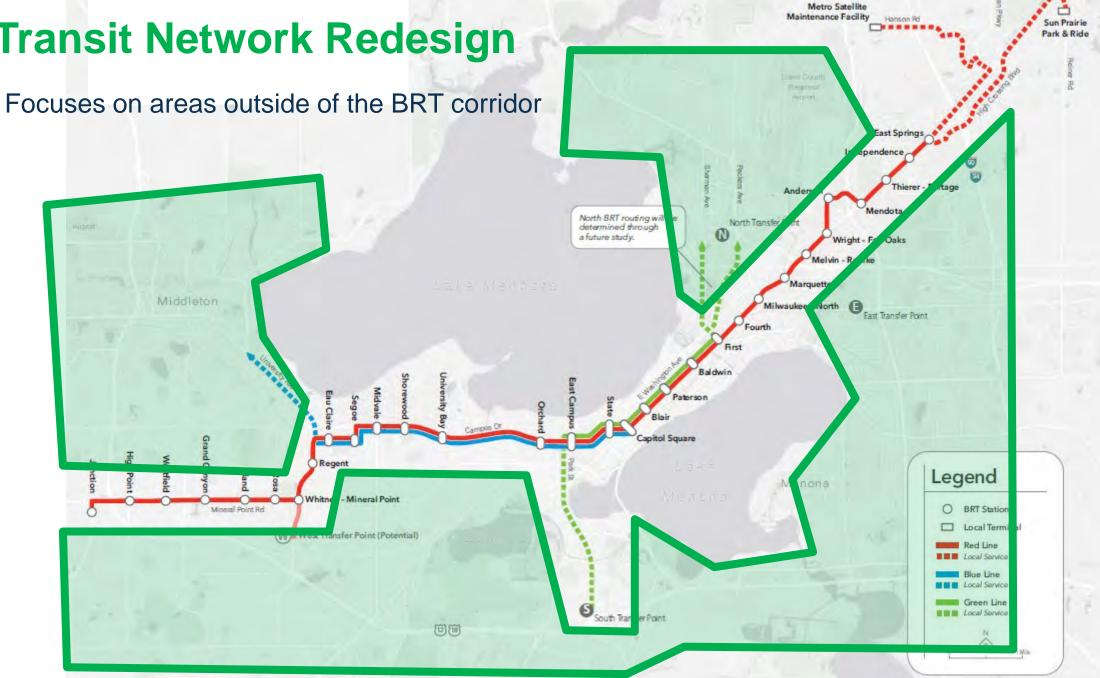
## Why now?

 Address long-standing issues and discrepancies

 Recover from COVID-19 in a way that reflects future needs

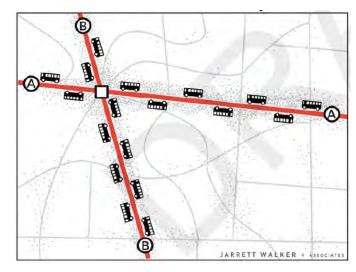
 Compliments BRT and brings some of those benefits to more neighborhoods



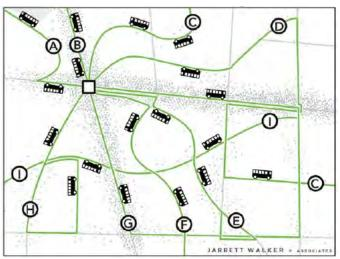


#### Basic Goals for Public Transportation

• Ridership concentrates transit service onto fewer routes with more frequent service, ultimately increasing ridership

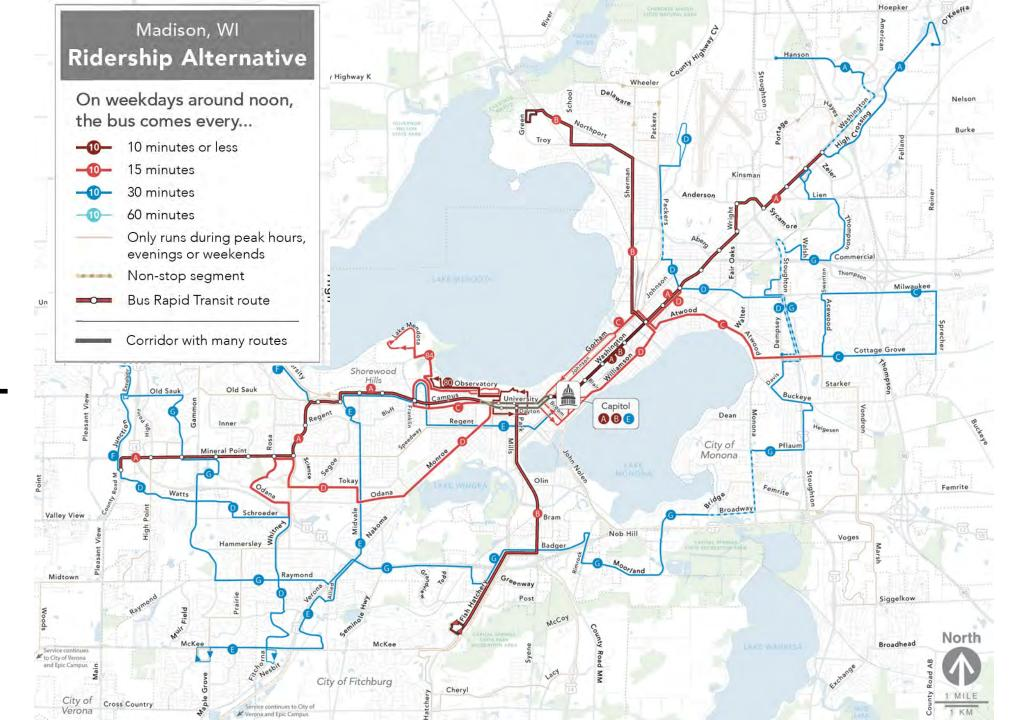


 Coverage extends transit service to as many people as possible regardless of frequency

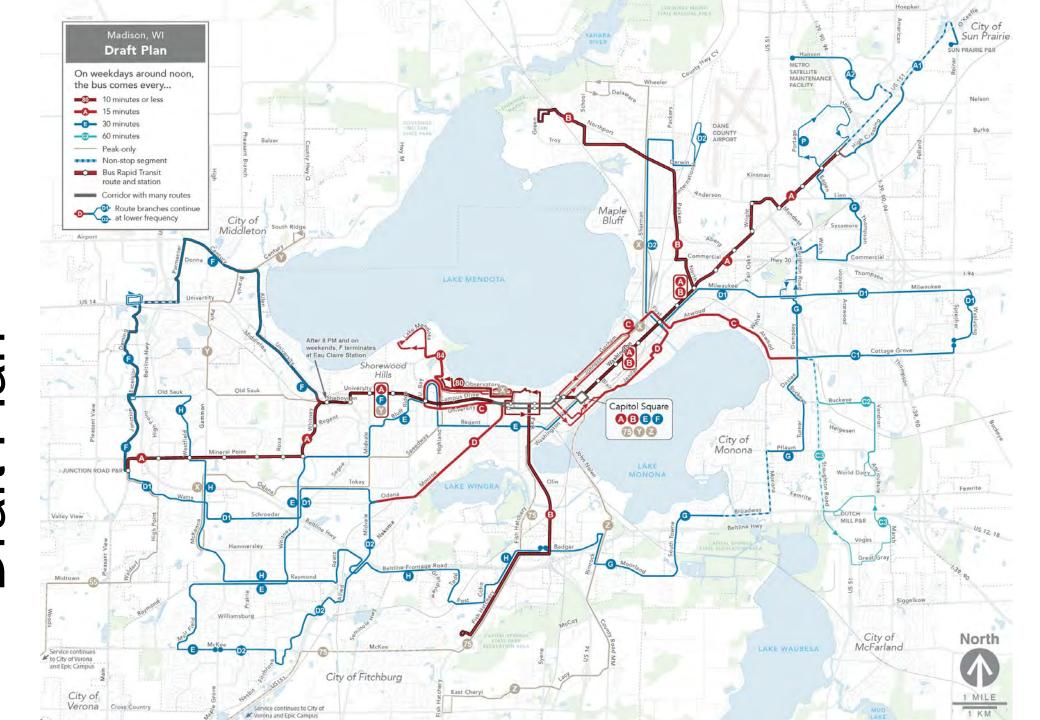


### Policy Direction

- 1. Ridership, definitely. Minor corrections only.
- 2. Ridership, mostly. Some lower frequencies to reach a few more places.
- 3. Coverage, mostly. Just a little less coverage to so we can get a few higher frequencies.
- 4. Coverage, definitely. Minor corrections only.



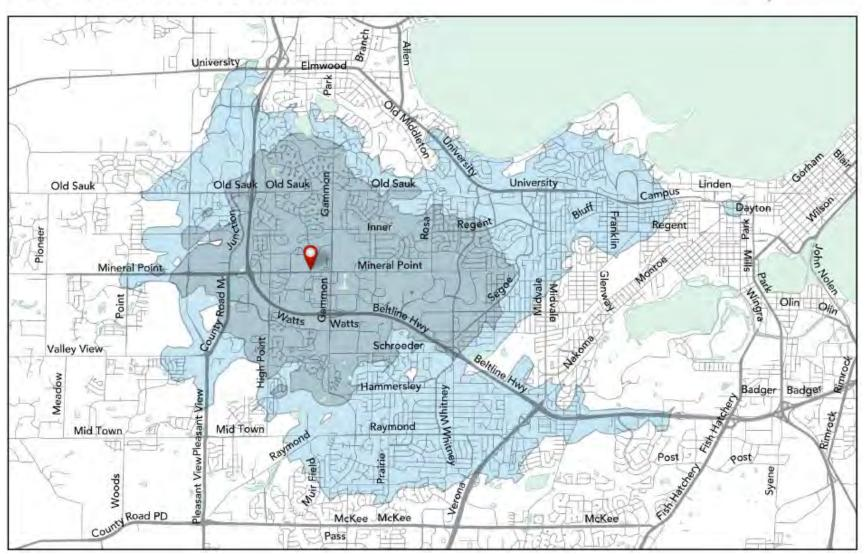
Major focus areas for design of draft network Wheeler Nelson University Cottage Grove Old Sauk City of Monona Nob Hill City of Fitchburg City of Cross Country

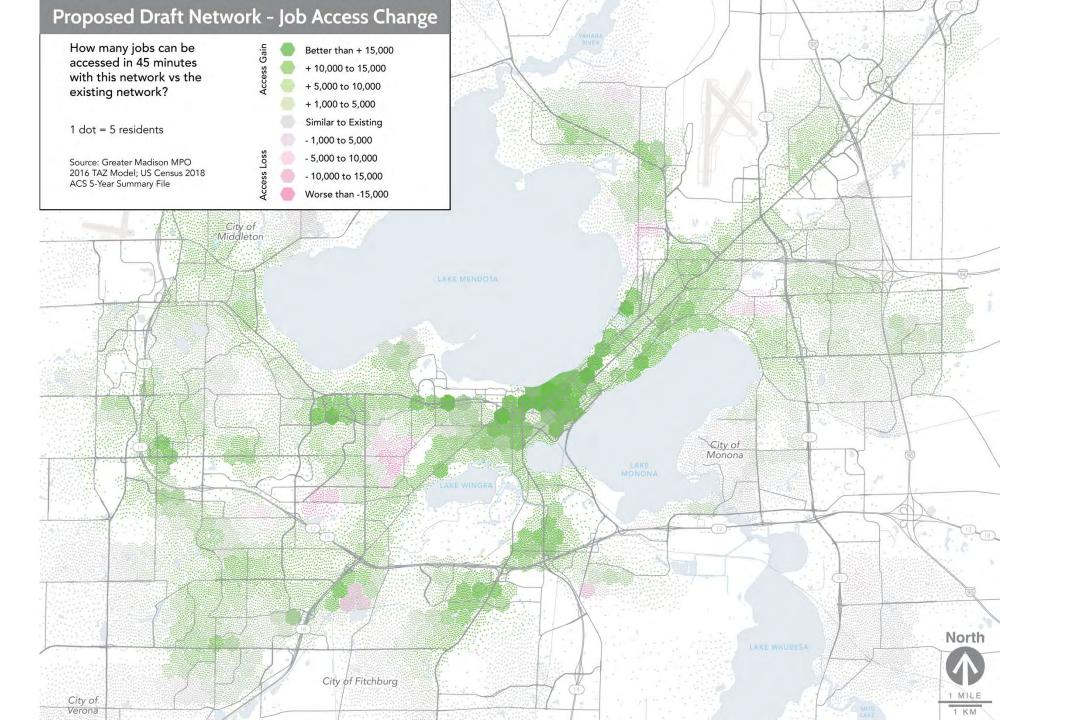


Mineral Point at Westfield on weekdays at noon using:

#### the Draft Plan Network?







#### **Amendment Process**

Metro will lay out plausible amendments to the draft plan.

 City of Madison Policy Makers will decide which ones to include



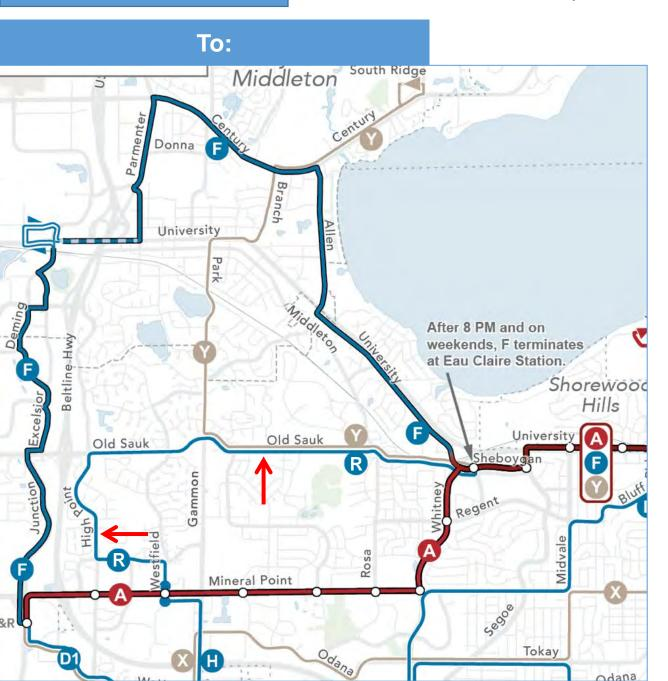
- Draft plan map shows peak-only service on Old Sauk east of Gammon, and all-day Route H west of Westfield with a connection to BRT at Westfield Station.
- There is a desire for continuous all-day service on Old Sauk that is more direct to downtown Madison.



- Route R acts as an extension of the BRT system weekdays during the day. It would use 60-foot BRT buses and continue in to Madison via University Avenue. On evenings and weekends, it may end at Eau Claire Station.
- Route R would run hourly throughout the day.
- Route Y in Middleton would work in a similar way, and these routes may depend on each other for scheduling purposes.



- Draft plan map shows peak-only service on Old Sauk east of Gammon, and all-day Route H west of Westfield with a connection to BRT at Westfield Station.
- There is a desire for continuous all-day service on Old Sauk that is more direct to downtown Madison.



- Route R acts as an extension of Route H, providing service between Westfield Station and Eau Claire Station.
- Route R provides continuous service along Old Sauk ever 30 minutes with a connection to frequent BRT service for people continuing to downtown Madison.

# Next Steps

Please fill out survey – MyMetroBus.com/Redesign

Plan with amendments adopted summer 2022

New network implemented in summer 2023



Walnut Grove – Tamarack Trails Neighborhood Association www.MyMetroBus.com/Redesign MetroRedesign@cityofmadison.com