

Master Plan Refinement (Draft)

Design Draft Discussion with Ad-Hoc Committee


SASAKI

Agenda

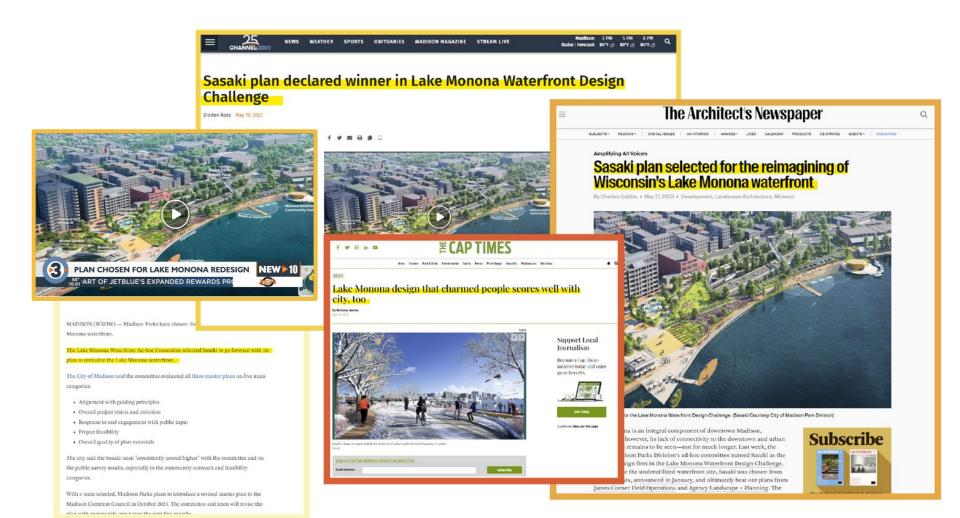
- What we proposed
- What we've heard
- Goals for Tonight's Engagement
- Master Plan Refinement Updates
- Q & A

A once-in-a-generation opportunity to shape the future of Madison's urban waterfront.









Our Team



Anna Cawrse, PLA, ASLA Principal in Charge SASAKI



Zach Chrisco, PE, Honorary ASLA Civil Engineer Principal SASAKI



Ann Tai, ASLA, PLA, LEED Green Associate Project Manager SASAKI



Ashley Pelletier, PLA, ASLA Senior Landscape Architect SASAKI



Steve Walz, PLA, ASLA Technical Lead SASAKI



Lan Yang, ASLA, PLA, LEED AP ND Maternity Leave! SASAKI



Lucca Townsend, AIA
Architect
SASAKI



Andrew Sell, ASLA, PLA Senior Landscape Architect, Ecologist SASAKI



Pete Ogonek, PE Civil Engineer SASAKI



Andy McClurg, AICP
Planner
SASAKI



Cy Zhang Landscape Designer SASAKI



Fanke Su, LEED Green Associate Landscape Designer SASAKI



Mark Schmitz
Project Naming
ZEBRADOG



Chloris Lowe Ho-Chunk Relations Advisor



Eduard Freer, PLA
Local Waterfront Designer
& Planner
GRAEF

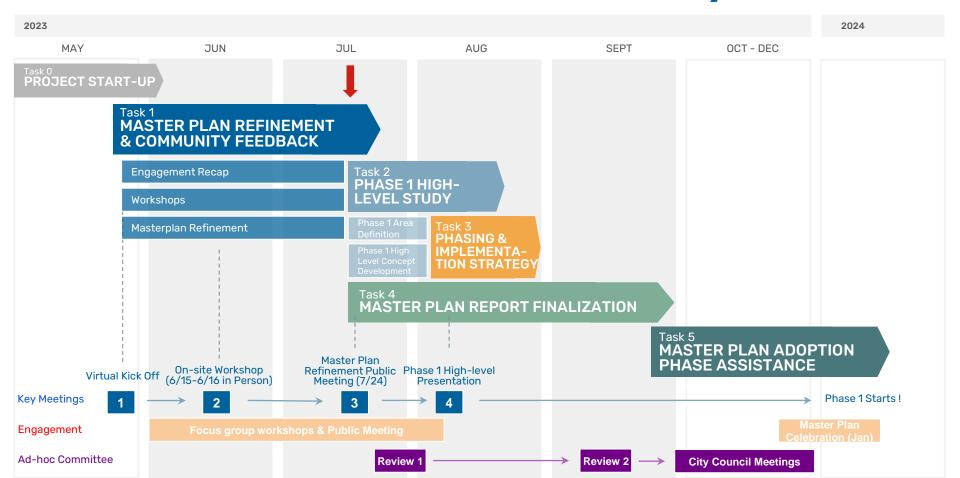


Fred Groth, PE, SE Senior Structural Engineer GRAEF



Margaret Boshek, PE Senior Coastal Engineer MOFFATT & NICHOL

Master Plan Refinement Schedule & Key Milestones





Voices of the Lake Monona's Waterfront Guiding Principles



Water Dialogue
Create a Living
Edge along
Lake Monona's
Shoreline



Inspire
Generational
Stewards



City Dialogue

A Place for All
to Connect &
Be Connected



Community Dialogue
Enhance Equitable
Access to Parks



Culture Dialogue
Starting with
the Sacred
Voices

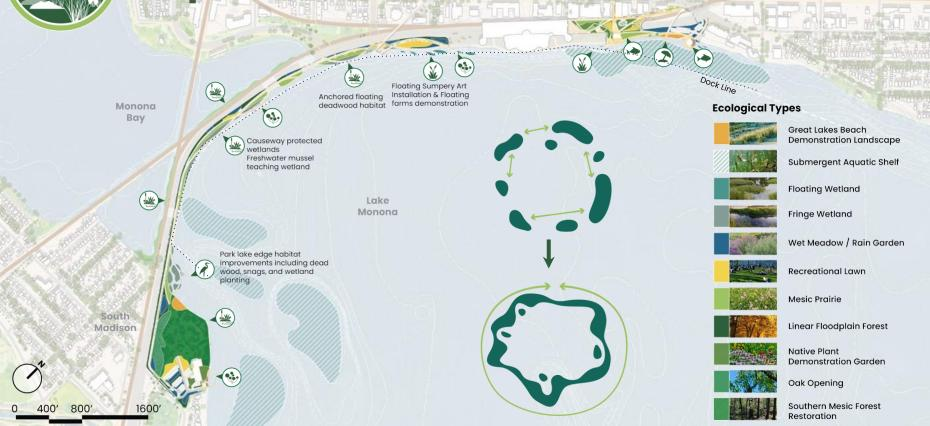


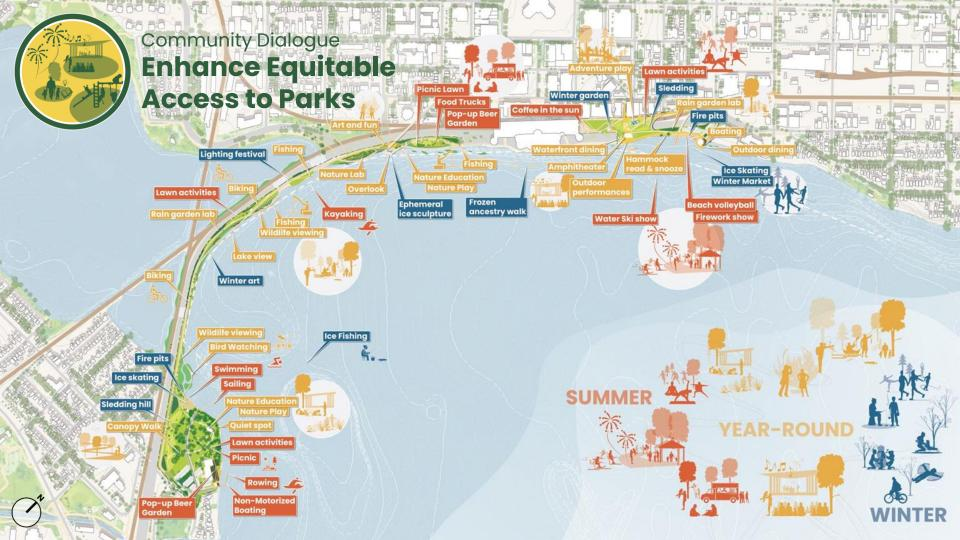
Architecture Dialogue
A Balanced
Perspective





Inspire Generational Stewards

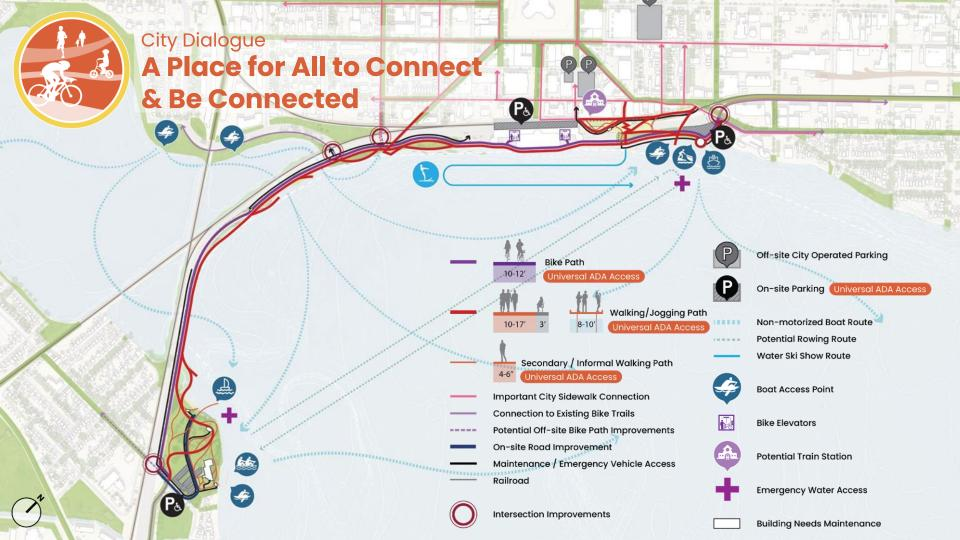














- Truman Lowe



What we heard

Lake Monona Ad-hoc committee Input + 2,472 +

Survey Responses







Be On Oderfront Public Survey Comments LMW City 6 Contract Team comments (3/15/23)





Design Challenge Input (12/6/22)



ADVANCING THE WAY WE BUILD AND LIVE Sasak Letter (1/30/23)

Thank you for your responses! Text contains "pier" A1:E8054 Lake Monona Waterfront Text contains "boat The Agency boardwalk, the Agency nature space. Please no trees or buildings in launch" 4697 The war graph we have whose they the to destroy the more stand year will be a Law Park or Olin Park - keep it as open and natural as possible A1:E8054 " I dis every enemy at the state propers expense. The of as went the shoreline standed that is enably what with hyper to our take it my increase necessarilly, the market and 4698 a book horses. There are too many backs on the lake an any given day we wi rain garden and native planting, Text contains recally on weekends ! I know many dishorm that have been hit by large was shown "ecosystem" 732 l like the focus on water all year round. Nature-focused. I really like the story walk 4699 of society, and some how here swamped and shown over-board! Here brokening recovers The proposed master plan works with existing Monona A1:E8054 to the stratific on our lakes and more pollution at my water by graphic and allow Terrace and accommodates the future expansion zone race are the purview of the pulses I off substitute on we should become the lakes are the core which with The gathering spaces in Agency's plan & the diverse waterfront environments for All three have 9 4700 ent team. The Monona recreating in James' plans stand out the most positively to me. clearly done a l structure, and propose Text contains a banking on one lakes they will bell you the built, and have their started 8005 tion. Any changes will "restoration" Easy access to the lake from All locations, including the capital and the full Vright Foundation in showing as an arranged take smally and incidents with other broading l like them all, 4701 A1:E8054 akeshore. Loved the multi-use thoughts for traffic of all kinds. Love the green space and a beach! which is the end your ar year proposel ? That is a quebra about one should giving you. It is about securing business and many worked people into prediction. Netland and lakefront restoration, allows for the building of a healthy ecosystem Three really 14 4702 123 Text contains "Path" G & money making opportunity day a small from the most perfe into MATOM horeline improvements and sustainability along all the B1:88054 Amphitheater, community space, and building community space above John Nolen removes ampedition here, a ski show there, Concert of Ohn park, State of so that space can be used. Creating separate walking and cycling paths. Agency has et the first floor of the se event or shall a say pathon the like event running or - 200 y centry 8048 1147 and sandbags were placed a Teve JCFO: Monona Fishing Pier, Tamarack Marsh, greater, separation of biking and foot traffic, sandy qual & peakers and exceptive gettings at the phoness Therrical Convention winds Better than t or from entering the facility. great spectures and the collection greating at the reasons were and great of will above as the Base Co. Collection, without theory Conday the Spirite The Register. beach areas. Greater opportunity for variable use of the 4704 Text contains "Bike" 8049 All decent. I will share as the Bone Co. (Copenia, Allindo Broog Cabo, the Spree, The Mysolic Street, Allindon, Art Carlons, Street, The Mysolic Street, S shoreline, waterways, and for events 1149 If feasible, 8050 B1:C8054 The overall emphasis on sustainability, health, honoring the past, creating spaces this would 4705 for people to with a wide-range of interests to feel a sense of belonging, and the inclusion of art. the other c when a your stand they beare and register of my street with the stiff the filly the first good Text contains "Canopy from Right this own type, a factor of the and will restrict to a street with the below the total factor of the and white to the graph of the factor of the analysis will be set and the street of the analysis will be set and the street of the analysis of t (over-desi Woodland play structure for kids. Pedestrian/cycle access to the lakefront from multiple That said 4706 streets/locations. Increased space for bikes/transit_reduced space for cars. Spirits of the Wileyan Shortford by his player and O'cod 7 and 1970 to B1:C8054 "nathway landscap 4707 740 Access to the lake, seating by the water and Bahermen on the level, protected path account moments, greet is women). WFO's must grandione improvements near Law Fark could Text contains "seating" our city: 4708 741 hill, raised park from sasaki These P 4709 A1:E8054 a parking circle creates a new path/car ATTACHMENT A - Lake Monona Waterfront Design Challenge Huge fan of John Nolan becoming a tunne Public Online Survey Results, Write-In Responses heautifu erian only and ususable by bikes. impress 4710 thou was both practical and aesthetically Text contains "beach" a great design around the terrace...it feels very he ch JND crossing, highlighting safety caminating dip lanes. They offered inner stive Which plan best understands and responds to the priorities of Instead So many! the walkways over and through Madison residents? Please provide comments on your ranking A1:E8054 beautif 4711 dissigns help proble Pr connections to other parts of the city, all the maze All 3 firms listened to Madison responses, but Sasaki did so in real time access. These most stood out to me in F Waterfront Design Challenge Text contains "overlook" Noien good all on the The walk on water plan in the Agency do really like an increased green space. I thought the James Corner field operations also did that, and I n March 27, 2023, and as part of our regular Brittir 4712 liked the inclusion of a boat house and the depiction and specificity of natural shoreline. The Sasaki three final proposals for the Lake Monora walking to use the path. The current com-A1:E8054 proposal did a beautiful job, emphasizing the environmental impact, and would also be wonderful, but JCFO better work traditions of the party of the northern portion of Oln Park, Members space Connect Lake Monona with traffic is moving and their inability to shar in the northern portion of Olin Park, Members of the three final designs, and made suggestions I would've like to see them do more to connect Lake Monona with the downtown thes 4713 746 Community usefulness is gc 4714 Text contains "Sasaki" 747 I really like the hill over Monona Terrace I think all three did a nice job of analyzing what Madisonians are looking for. I just think the James 748 I like the multiple paths for activity. I also B1:C8054 Corner proposal is more designed for residents than tourists. ped 4715 event of families and beach space love Saski's take on the waterfront restoration. They seem to really understand the idea of making WOL l like the water access in the Sasaki he lake healthier while still making a nice place for people to enjoy. Agency seemed more about best space while many proposal Monona seems environmental activities Agency's 4716 we need to support that. naking it look nice and that's great but making the lake healthy should be the priority. MOTORIA seéms evocoment activité Aproximent de la laction de laction de la laction de laction de laction de la laction de laction 4717 750 Preservation of wildlife habitat and natu like Sasaki plan if only it could include the green paths that go through the city. that lead to the water in James corner field plan 4718 A waterfront concert venue - equal a I prefer the nature based approach of the James Corner Field design plan paths that go through the city that lead to 752 action - re-use the Developing in Olin Park would be an ecological tragedy vildlife. Making better use of all the lar Overdoughing in commands would use an econogram in agroup.


The lates fast has been in prefly temble for a white-revery summer the eighes takes over and the smell. These algaes takes over and the smell. 4719 sing existing former 1151 Adding a beach. And the boathouse a 8052 of dead rotting fish overwhelms the senses, so any project really prontizing the health of the lake and rotting fish sidents other along people park JCFO matery traffic path design plans waterfront great design plans waterfront great design plans waterfront great plans waterfront great design plans waterfront great path design plans waterfront great path design plans waterfront great great plans waterfront great plans waterfront great great plans waterfront great g I like the split paths for walking and bik they impact location and 4720 Don't want anything to change the lake. Any design should on be done on existing 8053 The canopy skywalk is seriously be All are good, I think Sasaki does a great job of blending function with a feel that Landscape Agency natural well instead walking paths are expanded a the idea of a kayak course built into the waterfront.



The team collected more feedback during our workshops June 14-17













Focus group workshops: RECREATION, PLANNING and ARTS & CULTURE, as well as Unity Picnic this past Saturday



RECREATION Meeting feedback

PLANNING Meeting feedback

ARTS & CULTURE Meeting feedback

What we've heard since June Workshop?

Sasaki shall provide insights on alignment of the separated bike and pedestrian paths

The proposed area **stormwater treatment** has **educational/visual importance** near John Nolen Drive

Floating elements near JND a challenge due to ice and wave movements.

Overpass might not be useful as bikers will want to **stay on grade.**

Please have **separate lanes** for bikes/pedestrian/runners (if space allowed, e-scooters)

If we potentially can have a place to **dock** near downtown, that will be great!

Broom St turnaround area: get a boat into water?

I'd like to know more about potential project timelines

We want to understand how the masterplan treats the capped park and how it affects residents in the area

We'd like to see more **family - oriented programs** at Olin Park that can be accessible to the southern neighborhoods

Excited about the refined plan! Olin Park seems appropriate to **remain natural** than being overly developed

Olin Park and North Shore is perhaps more effective in **treating runoff** than along John Nolen Drive, where it is very tight in space

Underpass is a great idea! Can we make it safe and accessible and to all bikers at night as well?

Yes! More accessible fishing space!

Is there a gateway experience where you can see the Capitol along John Nolen Drive?

Create restaurant/patio/ dock at parks for eating destination!

How we will continue to get feedback tonight!

Tonight's Public Event: Board Mockup

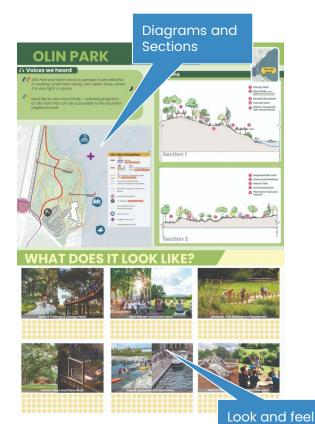


Tonight's Public Event: Board Mockup



July 24th Public Event: Board Content



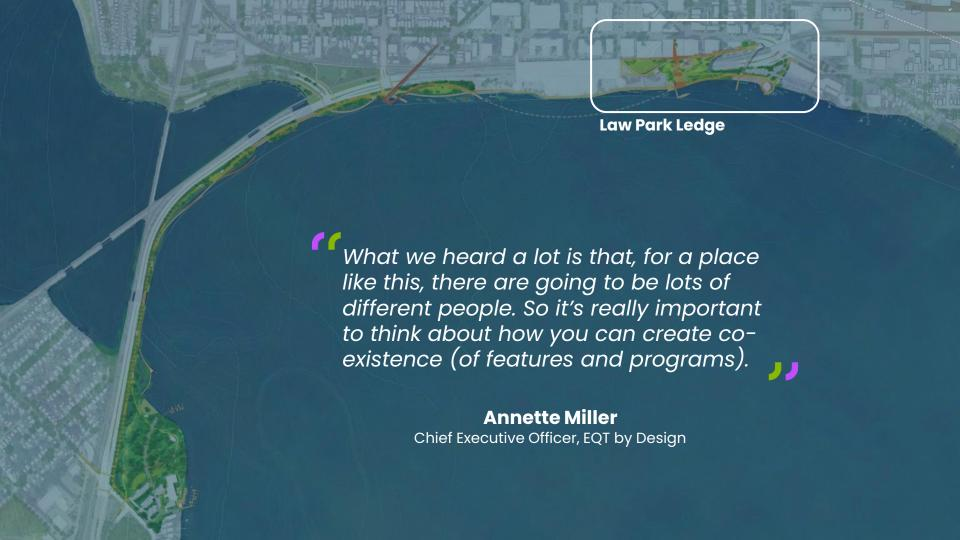


of the park!

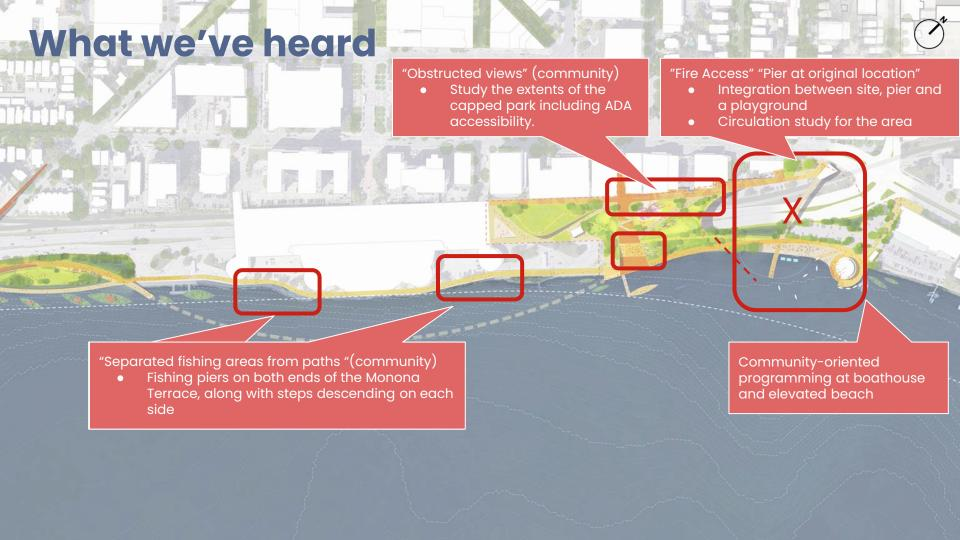


Master Plan Refinement Area Updates









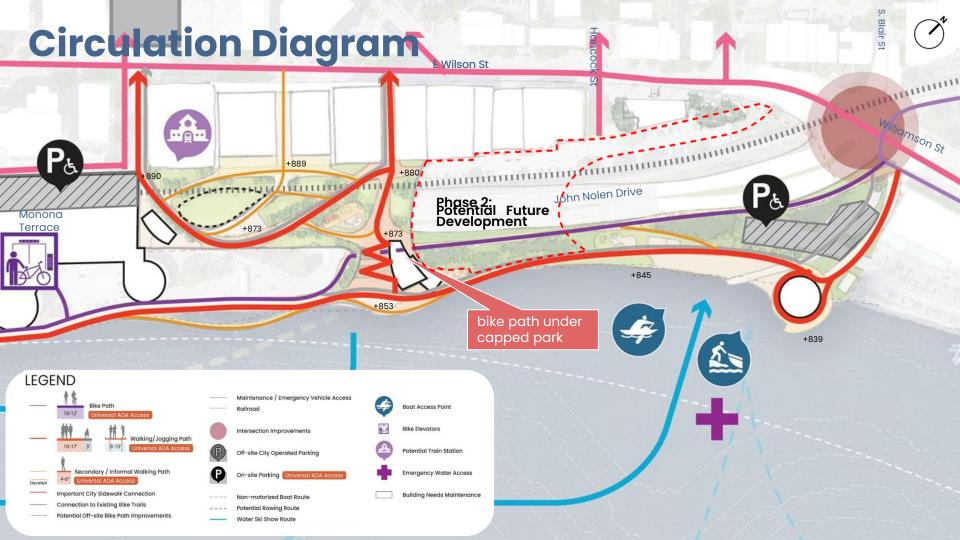


(18)

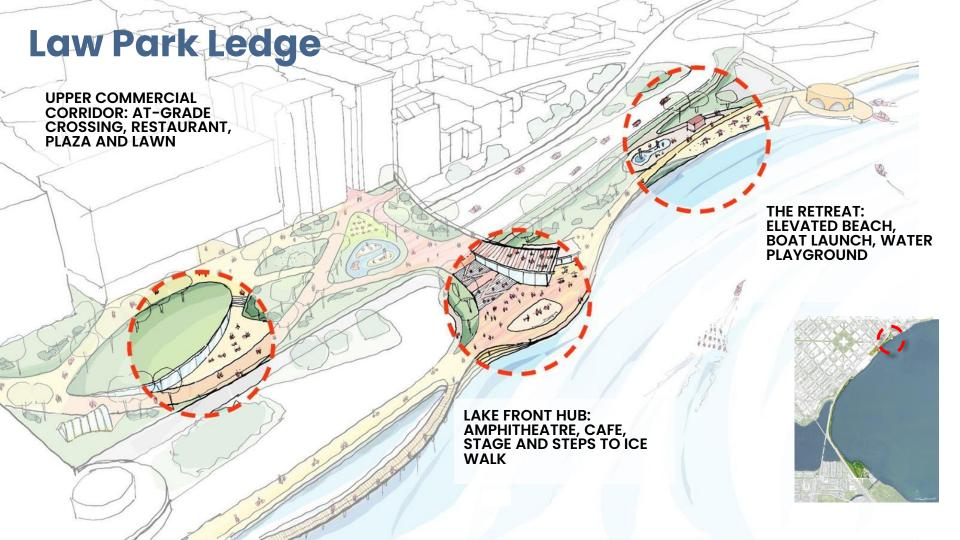
Accessible Ramp

(12)

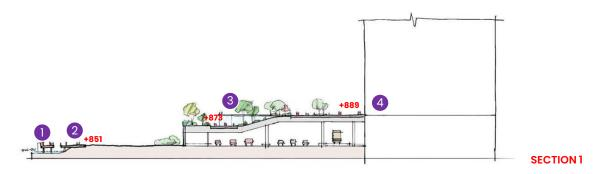
Rain Garden

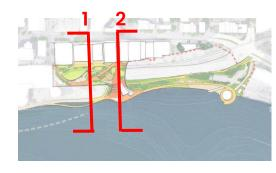






Law Park Ledge (Sketch Section)







- Fishing Pier
- 2 Trail for All Speeds
- Restaurant with Green Roof
 - E Wilson St Connection
- Separated Bike Lane
- 5 Waterfront Cafe
- 6 Waterfront Amphitheater
- Event Stage
- 8













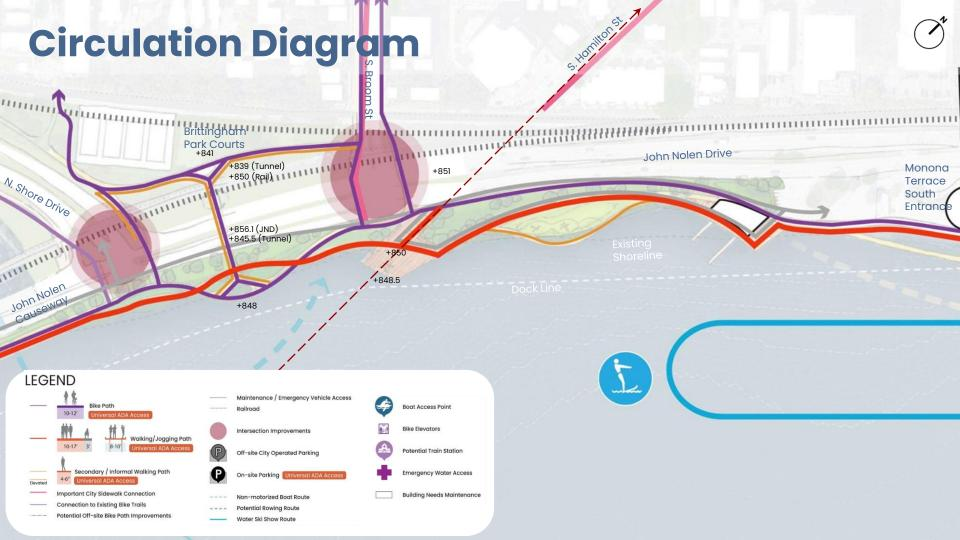


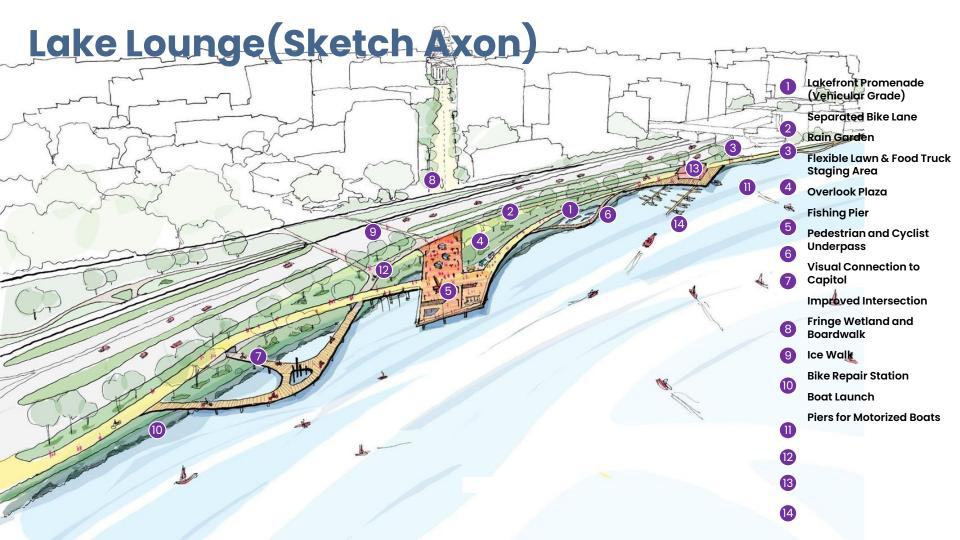


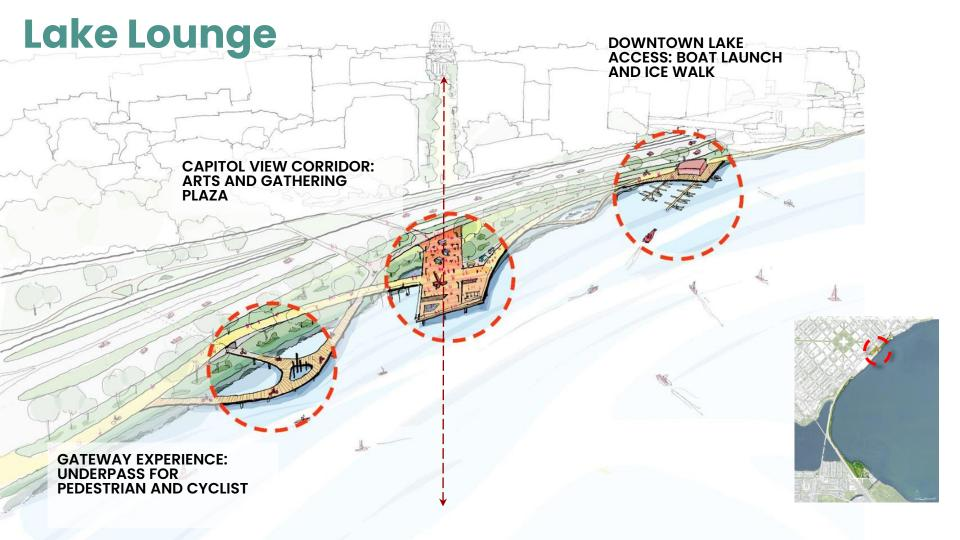












Underpass Study: Raise John Nolen Drive

890-

880-

Elevation 860-

850-

0.27% +851.5

+845

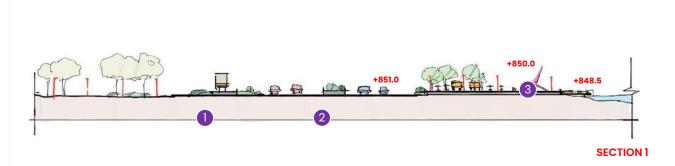


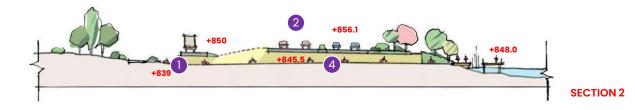
JOHN NOLEN DRIVE BETWEEN NORTH SHORE DRIVE AND SOUTH BROOM STREET

6 +853.5 +845.5 -3.02%

0.03%

Lake Lounge (Sketch Section)







- Railway
- 2 John Nolen Drive
- Overlook Plaza
 - Pedestrian and Cyclist
- 4 Underpass















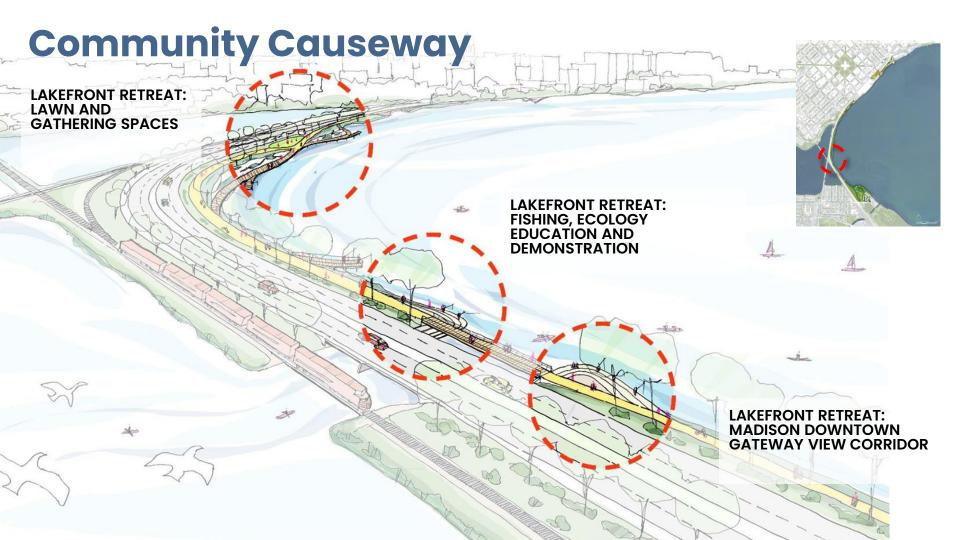




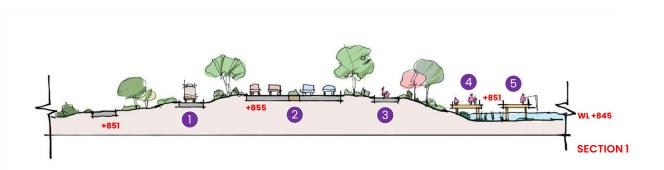





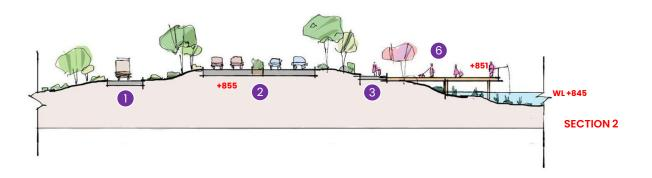




JND Section Studies







- Railway
- 2 John Nolen Drive
- Trail for All Speeds
- Boardwalk
- Fishing Pier
- Seating Area
- 6





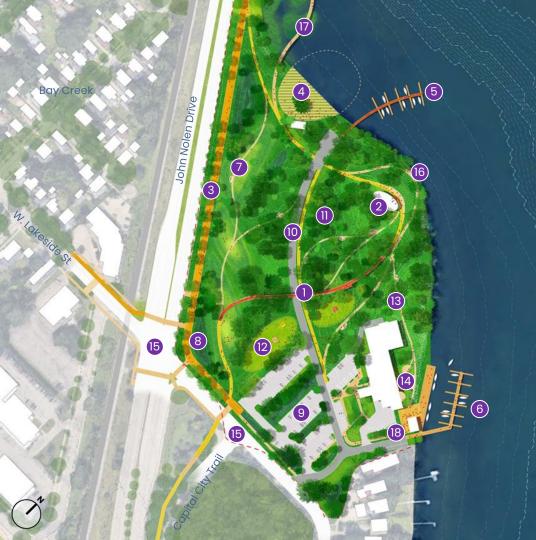












Plan from **Design Challenge**

- Canopy Walk
- **Nature Center**
- **Trail for All Speeds**
- Public Beach, Beach Facility and Restrooms

Friends of Olin-Turville to approve final location

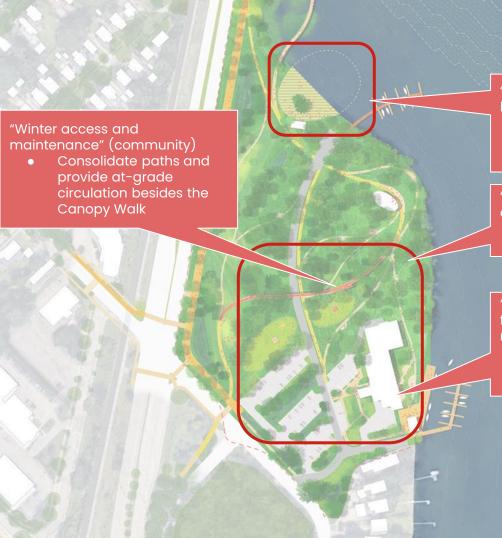
Sailing Dock

- (5) Non-motorized Boat Dock
- Landscape Berm for Noise
- **Protection**

Rain Gardens

- **ADA Permeable Parking with**
- **Stormwater Treatment**

- Parkway to Connect Olin Park and Olin Park Facility
- **Forest Restoration**
- Active Meadow & Flex-use (12)
- **Spaces**
- Immersive Trail
- Pop-up Beer Garden
- Intersection Improvements
- **Timeless Quiet Spot**
- Boardwalk on Shallow Wetland
- Rowing Boat, Canoe and Kayak Launch



What we've heard

"Lack of current in this area, might be a better location for storm water management"(CLA)

- Nature play area instead of a sandy beach Run-off treatment landscape/educational landscape

"More programing to engage south neighborhood, outdoor classroom?" (CLA, community)

paddling, floating wetlands, outdoor classroom, etc

"Take advantage of existing asphalt/building footprint for development, leave the rest of the part more natural" (community)

Clustering buildings and determining additional uses for the community and youth program.

Historic Wetland Map

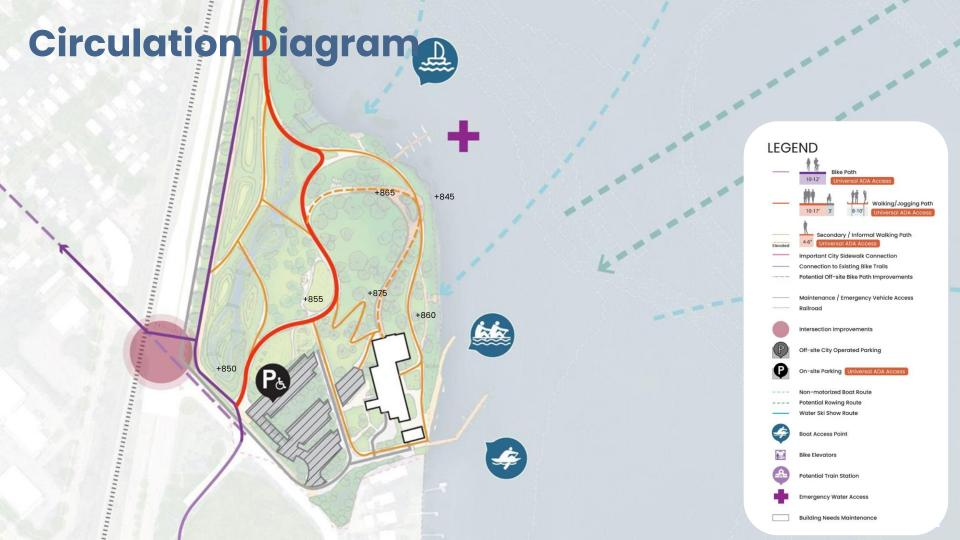




Olin Park (updated)

- (1) Canopy Walk
- 2 Event Lawn
- Separated Bike Lane
 Boat Dock
- Landscape Berm for Noise
 Attenuation
- Constructed Wetland
- Permeable Parking & Stormwater Treatment
- Boardwalk
- (8)

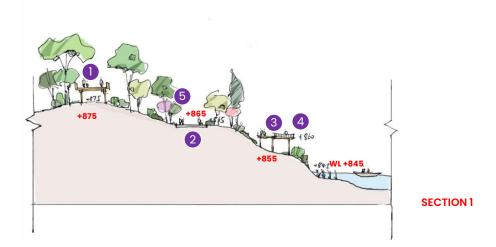
- 9 Forest Restoration
- 10 Pop-up Beer Garden
- Nature Playground
 Picnic Lawn
- Play Feature / Art Installation
- (13) Kayak Launch
- Overlook Deck
 - Nature Center / Café
 - Treehouse
- 6) Boat house
- 17)
- (18)

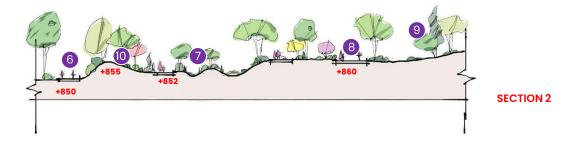






Olin Park (Sketch Section)







- Canopy Walk
- 2 Story Walk Elevated Boardwalk
- 3 Overlook Deck
- Native Tree Species with
- 5 Visual Interest

- 6 Separated Bike Lane
 - Constructed Wetlan
 Nature Trails
- 8 Forest Restoration
- 9 Planting for Seasond Interest
- 10



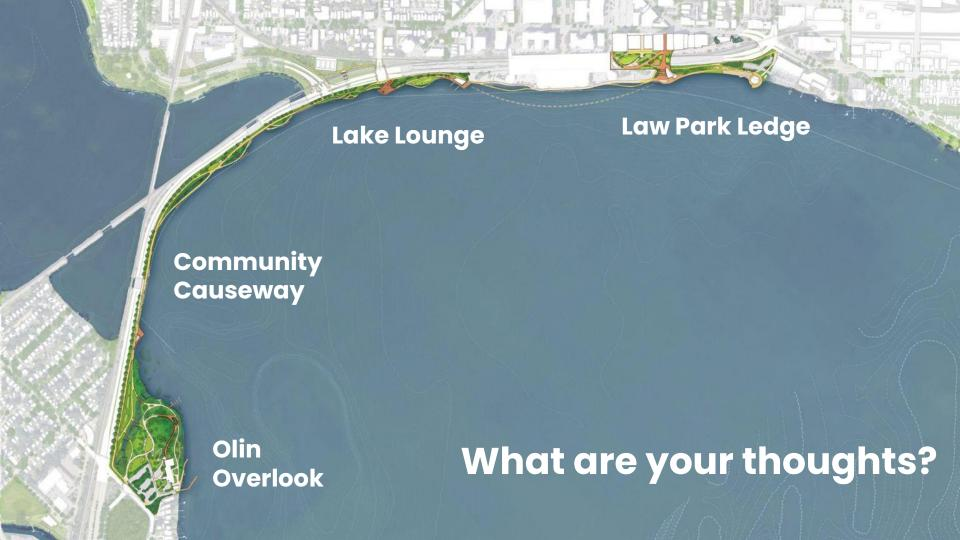














Further Comments?

If you have further comments that we did not get a chance to address, please email **Mike Sturm** (<u>MSturm@cityofmadison.com</u>) and Cc **Ann Tai (Sasaki)** (<u>atai@sasaki.com</u>). Thank you!