
WHILE YOU ARE WAITING FOR THE MEETING TO START

- Check to see your name is correct.
 - The name must match the name you used to register for this meeting.
 - You can edit it if needed



Meeting Logistics

- All participants will be <u>muted</u> during the presentation and unmuted for the discussion sessions.
- Please use the "Raise Hand" button if you have a question. We will take questions during discussion sessions.
- This meeting will be recorded and available online to view later.



DISCLAIMER

This meeting is being recorded.

It is a public record subject to disclosure.

By continuing to be in the meeting, you are consenting to being recorded and consenting to this record being released to public record requestors.



COUNTRY GROVE MASTER PLAN EFFORT



Public Meeting #2 Virtual Meeting 2/16/2023

INTRODUCTION

Adam Kaniewski, City of Madison Parks Division Landscape Architect

Ann Freiwald, City of Madison Parks Division Planning and Development Manager



WELCOME

Thanks for coming, we're looking forward to working with you to plan Country Grove Park! We want to hear your thoughts and ideas, so to make sure everyone has an equal chance to speak...

- We address all comments/questions during discussion periods and at the end of the presentation.
- No disparaging remarks about others' comments.
- If you are not comfortable speaking tonight, please call or email

TONIGHT'S GOALS

What are we talking about?
The master planning process
Site inventory and analysis

Public Input Review Meeting #1
Community Survey

Proposed draft master plan review


Now what?

Gathering public input/comments, preparing plan revisions, follow-up public information meeting

WHY NOW?



WHY NOW?



MASTER PLANNING

What is it?

A master plan:

- ols a forum for public input
- Provides a common vision for future management/development of a property through a public consensus building process
- OAnalyzes site inventory and suitability (What is there now and what can we do with it?)
- Provides programming (aka activities), development, and resource protection recommendations

Questions answered by a master plan: What is going to happen, where-ish, when-ish, and about how much will it cost?

A 10,000 foot view!

MASTER PLANNING

A master plan does NOT:

- Specify specific materials or finishes
- Designate exact locations
- Include a planting plan or tree management plan
- Contain construction drawings (which include information like dimensions, colors, products, quality requirements, etc.)

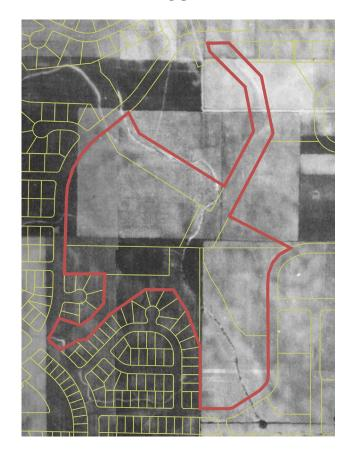
Questions NOT answered by a master plan: Who is going to build it, when (exact date), and how much will it really cost?

MASTER PLAN PROCESS

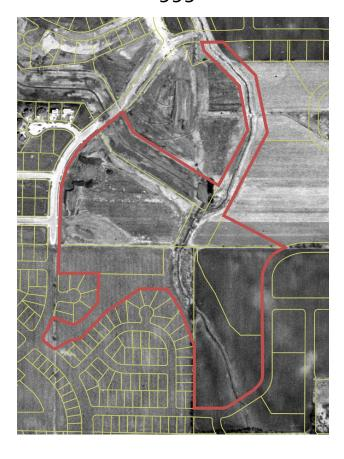


THROUGH THE YEARS...

1937 1968 1995

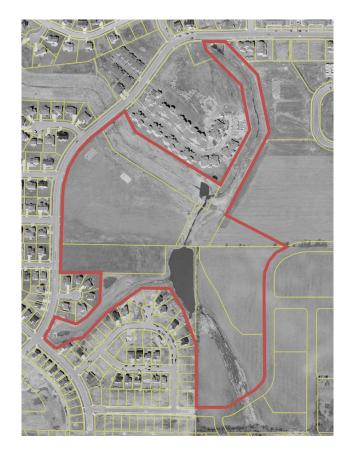






THROUGH THE YEARS...

2000 2010 2014

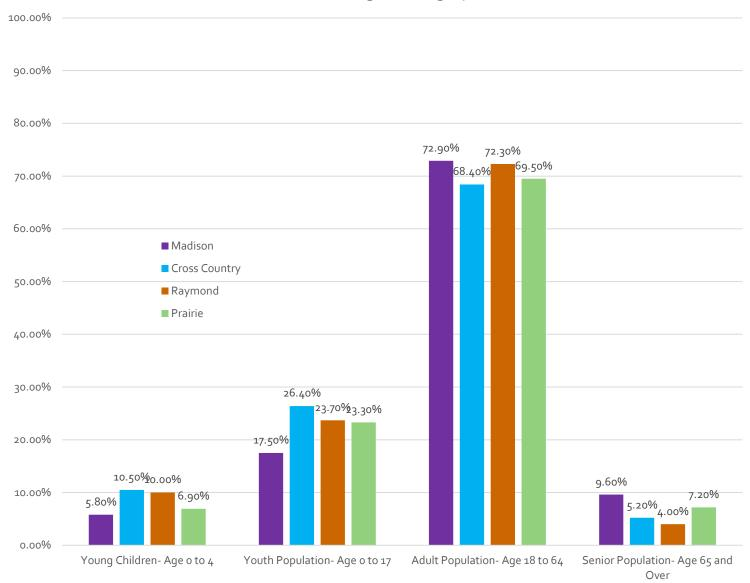






Pioneer Mineral Point Goff Park Midvale Greentree Nakoma Orchard Ridge Marlborough ArborMcKee Cross Country Fitchburg

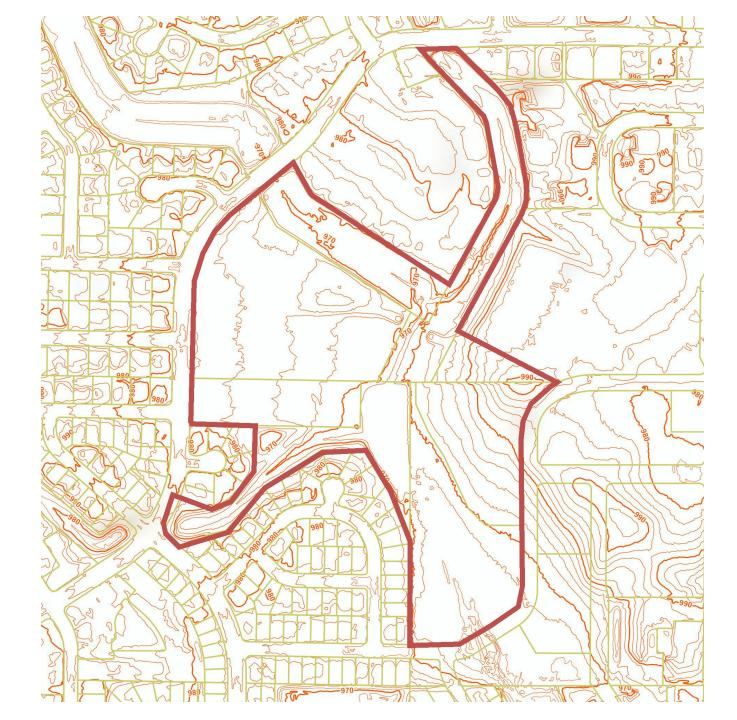
Age Demographics



EXISTING CONDITIONS

- Aerial
- Topography
- Floodplain
- Greenway
- Existing Uses
- Surrounding Area Park Amenities







Legend

1% Annual Flood Chance - BFL Determined

FEMA Floodway

Zone X .2% Annual Flood Chance



City Engineering Greenways

SURROUNDING AREA PARK AMENITIES



PUBLIC INPUT - MEETING #1

Draft Master Plan Proposed Park Amenities/Uses and Comments

oDog Park

• General support. However, some concern about traffic.

oTennis/Pickleball

Happy that tennis courts are being included. Would like to explore dedicated pickleball courts.

Singletrack Bike Trail

- Commenters had numerous concerns, but also are open to the idea of them.
 - Concerns about trails routed behind residential back yards and next to Chavez School.
 - Concerns about noise from the trail and safety.
 - Concerns about intersections of the trail with other uses, such as walking on the existing paved path.

oSoccer

• The existing park works very well for the soccer club. Mini Pitch/Futsal court would be a great addition

oShelter

Full support for a shelter with restrooms.



PUBLIC INPUT - MEETING #1

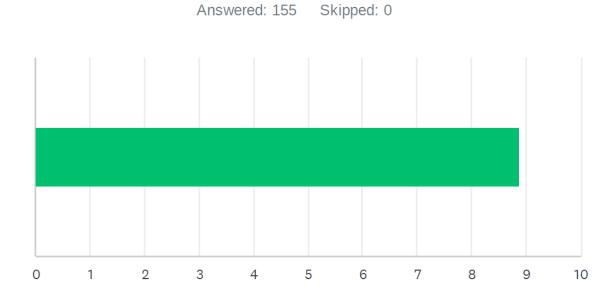
Resident Ideas for Potential Other Park Amenities/Uses

- A few disc golf baskets for practice
- Olnterest in a community garden
- Sand volleyball court
- OWinter ice rink
- oPar-course or outdoor body-weight "gym"
- OSkate park
- Outdoor rigging for yoga silks
- o"American Ninja Warrior" style outdoor course



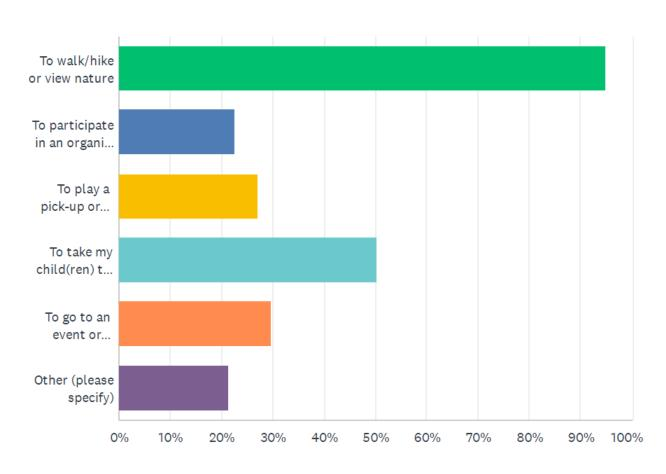
Q1 How important are parks and open spaces to your quality of life?

Provide a number on a sliding scale with 0 = NOT IMPORTANT and 10 = EXTREMELY IMPORTANT.

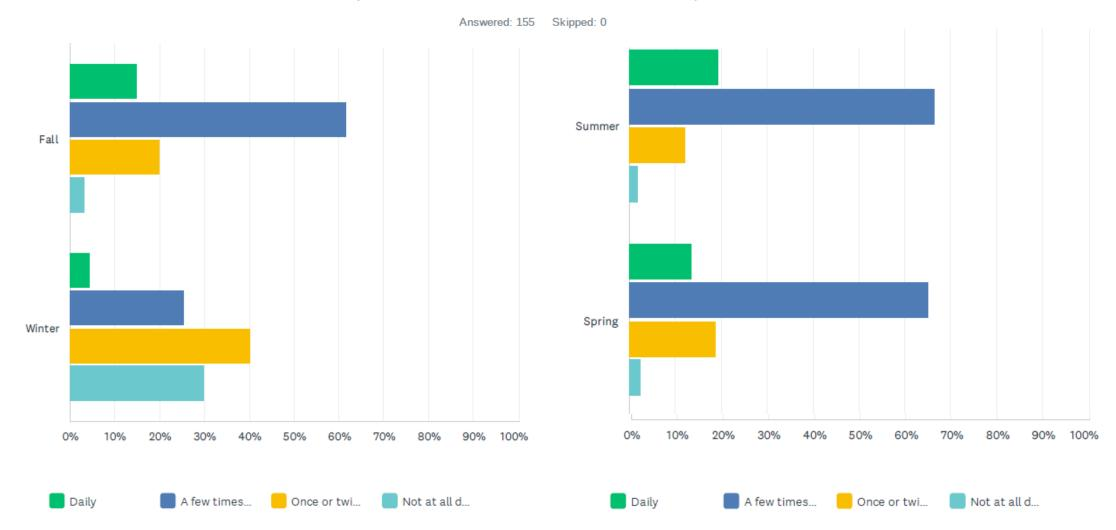


Q2 Why do you typically visit parks/outdoor recreation areas?





Q3 How often do you visit Country Grove Park in the below seasons? (Please check a box for each season)



Q4 What do you feel are the best aspects of Country Grove Park?

wide open space walking biking trail soccer fields elementary school basketball courts

Beautiful kids near school Community open fields stream Lots paved

Walking trail open green space play bridge creek area fields playground

Walking path think space love bridge trail

Open space fields playground soccer park

running nice also path bike path neighborhood big open walk

large open spaces Location open good connecting sports home Large enjoy

close Proximity house nature Central location green space soccer fields playground

playground kids

Q5 What do you feel are the biggest drawbacks of Country Grove Park?

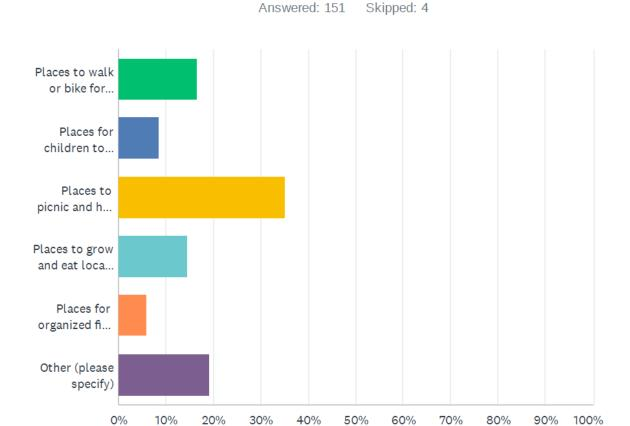
dogs East Pass space kids enough Underutilized lot seating people pickleball courts Limited None area pavilion restrooms

basketball court shade soccer Lack little

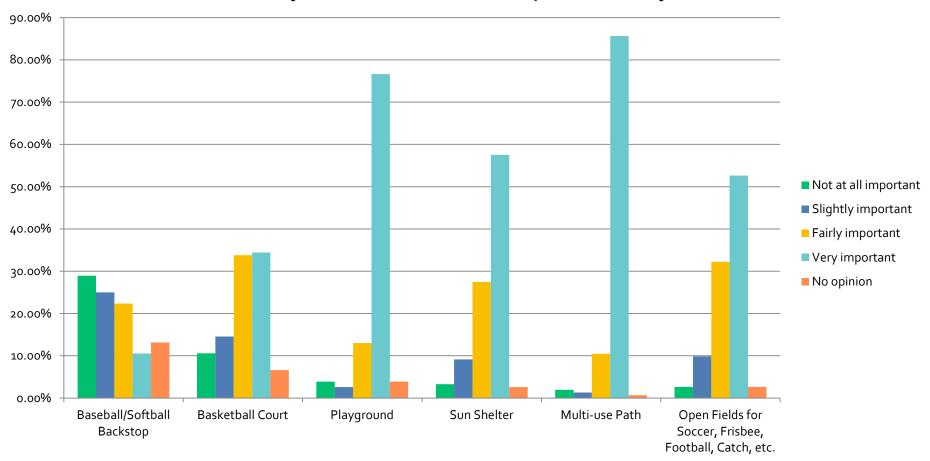
bathrooms facilities park court shelter fields trees

soccer fields much parking soccer needs covered trash street picnic tables Lack lighting activities tennis court playground picnic

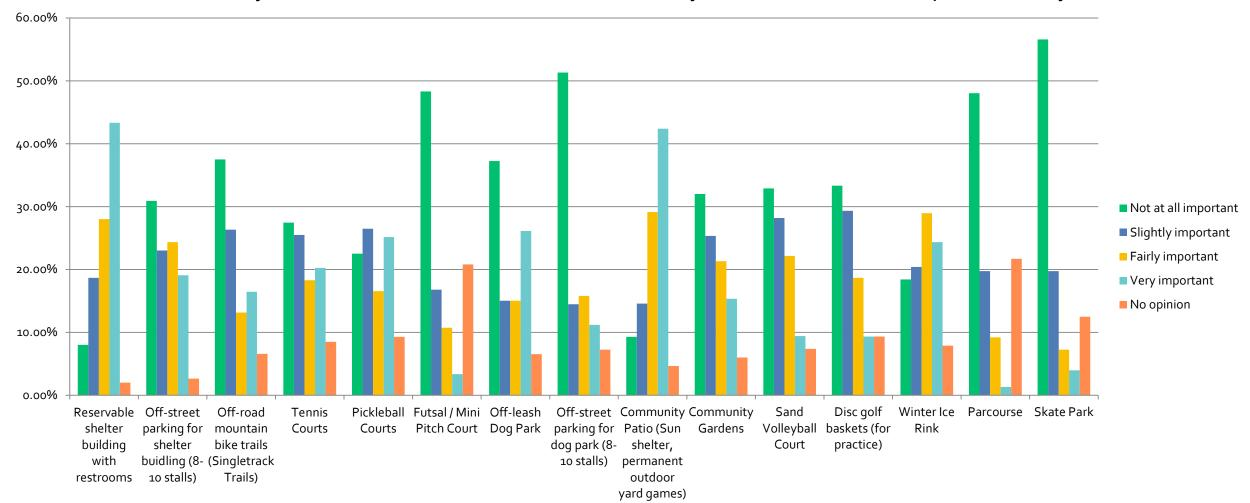
Q6 What do you feel is most lacking in your local public community spaces?



Please rank the amenities below based on how important you feel it is that they remain at Country Grove Park. Please check a box for only one column for each park amenity.

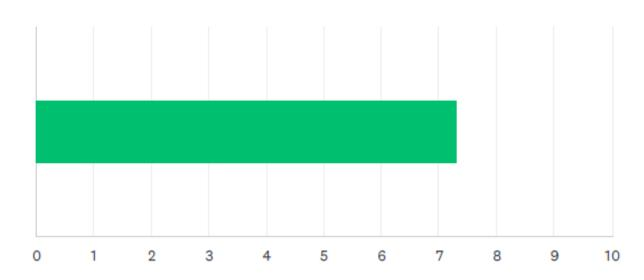


Please rank the amenities below based on how important you feel it is that they are added at Country Grove Park. Please check a box for only one column for each park amenity.



Q9 After reviewing the Draft Master Plan for Country Grove Park, please indicate how you feel about the amenities being proposed. Provide a number on a sliding scale with 0 = DO NOT LIKE AT ALL and 10 = LOVE IT.





Q10 Comments. Please share any additional comments or concerns regarding the Country

Grove Park Master Plan.

proposed Verona Dog parks leash dog park pickleball courts off-leash dog park basketball court people Maybe shelter another Community patio large tennis new trails open tennis court amenities neighborhood nice tennis courts dogs much love see good single track seems put space really will many need

kids use instead dog park near park feel area lot

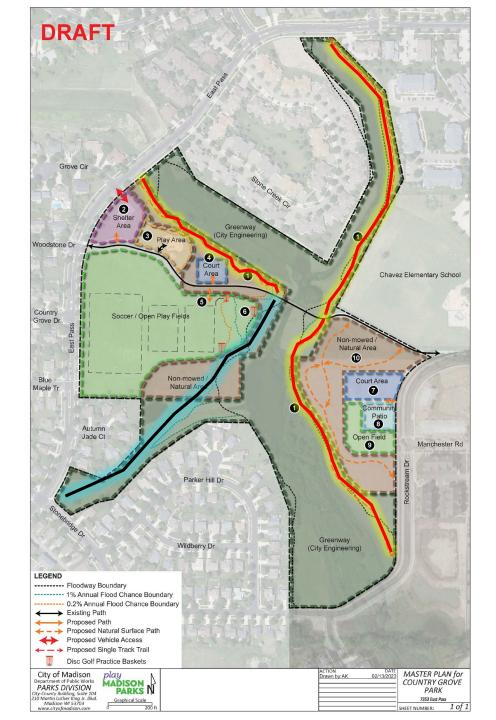
plan pickleball think street courts master plan love East Pass

parking lots Country Grove Park See futsal already play
pickle ball courts bathrooms mountain bike trails also walking make
community sure nearby skate add games prefer Looks great none community garden
dog park close dedicated

DRAFT MASTER PLAN

Country Grove Park Master Plan List of Master Plan Improvements

- Create single-track mountain bike trails in and adjacent to greenways per MadBAT plan.
- Construct prototype reservable shelter with restrooms, small parking lot, and path connection. Vehicle access from East Pass at Grove Ct. Remove existing basketball court.
- Add sand volleyball court to the west of the existing playground.
- Area for new court construction. Area sized for basketball court and mini pitch/futsal court(subject to evaluation based on neighborhood input and recreational trends at time of construction).
- 6 Construct path connection from existing path to play fields.
- Add 3 disc golf baskets on the edges of the existing mowed play field area. It is recommended to place baskets in the vicinity of the backstop to avoid conflict with the more frequently used soccer fields.
- Area for new court construction. Courts to be either Tennis or Pickleball in the footprint of approximately two tennis courts (subject to evaluation based on neighborhood input and recreational trends at time of construction).
- 8 Construct community patio. Area could include sun shelter, permanent outdoor yard games, and seating.
- 9 Small mowed open field area
- Non-mowed / naturalized area with native grasses and forbs as well as create new mowed paths and benches through the area for nature viewing



DRAFT MASTER PLAN (WEST)

- 1 Create single-track mountain bike trails in and adjacent to greenways per MadBAT plan.
- Construct prototype reservable shelter with restrooms, small parking lot, and path connection. Vehicle access from East Pass at Grove Ct. Remove existing basketball court.
- Add sand volleyball court to the west of the existing playground.
- Area for new court construction. Area sized for basketball court and mini pitch/futsal court(subject to evaluation based on neighborhood input and recreational trends at time of construction).
- 5 Construct path connection from existing path to play fields.
- Add 3 disc golf baskets on the edges of the existing mowed play field area. It is recommended to place baskets in the vicinity of the backstop to avoid conflict with the more frequently used soccer fields.

LEGEND

Floodway Boundary

1% Annual Flood Chance Boundary

0.2% Annual Flood Chance Boundary

Existing Path

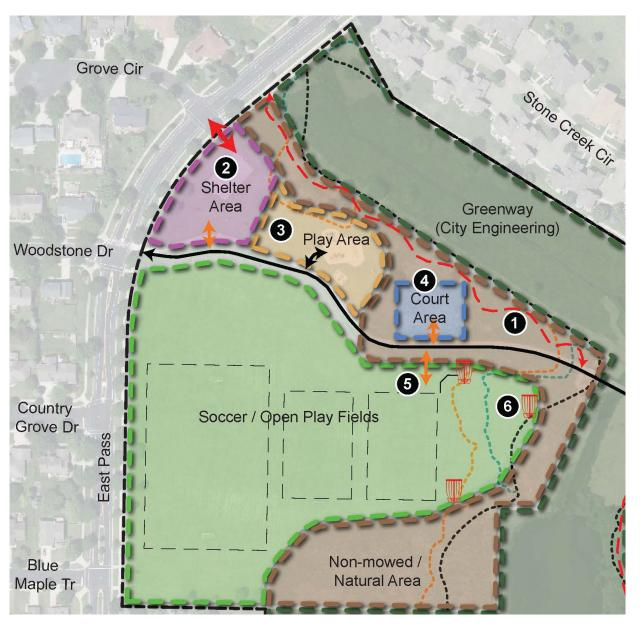
Proposed Path

Proposed Natural Surface Path

Proposed Vehicle Access

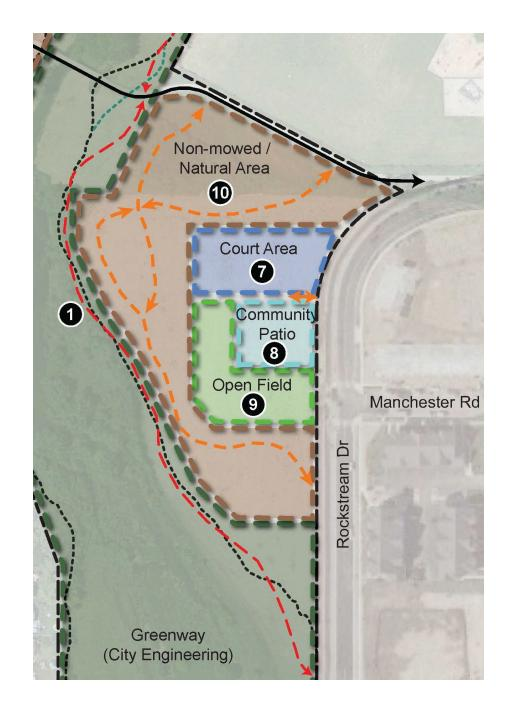
Proposed Single Track Trail

Disc Golf Practice Baskets



DRAFT MASTER PLAN (EAST)

- Area for new court construction. Courts to be either Tennis or Pickleball in the footprint of approximately two tennis courts (subject to evaluation based on neighborhood input and recreational trends at time of construction).
- 8 Construct community patio. Area could include sun shelter, permanent outdoor yard games, and seating.
- 9 Small mowed open field area
- Non-mowed / naturalized area with native grasses and forbs as well as create new mowed paths and benches through the area for nature viewing



SHELTER



MINI PITCH / FUTSAL COURT



Vision - Community Patio





play MADISON PARKS





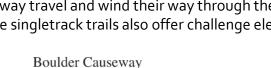


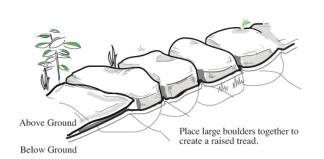


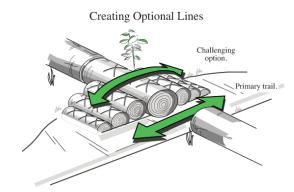


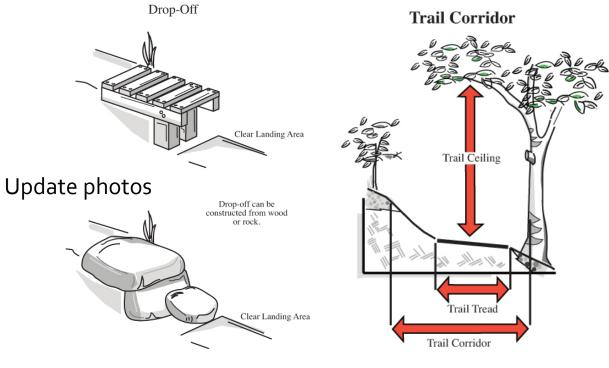
Singletrack Bike Trails

Singletrack has a width that varies from just a little wider than your shoulders on up to a track that's just wide enough for two bikes to pass. Many singletrack trails are open to one-way travel and wind their way through the best terrain that the landscape offers. Some singletrack trails also offer challenge elements as seen below.
















PUBLIC INPUT – MEETING #1 Play MADISON



Resident Ideas not Incorporated Into Plan

Community Garden

o While parks is willing to provide land for these, gardens in the Madison area are run by Rooted Wisconsin. Please contact Rooted if you are interested in a garden at Country Grove Park. If there is enough interest, we will work with Rooted to find a location.

OWinter ice rink

• While we are proposing a new shelter as part of the plan, our prototype shelters do not include any indoor heated space. Parks only maintains winter ice rinks where a warming shelter is close by. (Elver has these amenities)

Skate park

o Parks currently has one skate park located at McPike Park and currently does not have plans for another location. However, parks has worked with volunteers to develop an "all wheel spot" at Warner park and would be open to doing so at Country Grove Park if volunteers come forward.

Outdoor rigging for yoga silks and "American Ninja Warrior" style outdoor course

o While private properties may wish to install these types of equipment, they can also guarantee supervision of the equipment. Since parks has no way of guaranteeing equipment being used with supervision and by only experienced users, our policy is to ovoid these types of "extreme" equipment.

Parcourse

o Equipment such as playgrounds or exercise/fitness equipment require regular inspections and maintenance so parks prefers to limit equipment to one location within a park.

PUBLIC INPUT PERIOD

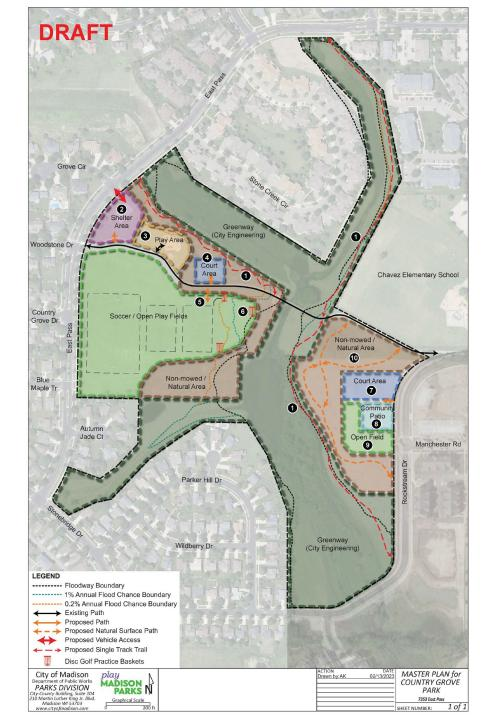
Please use the "raise hand" feature if you wish to provide comments



DRAFT MASTER PLAN

Country Grove Park Master Plan List of Master Plan Improvements

- 1 Create single-track mountain bike trails in and adjacent to greenways per MadBAT plan.
- Construct prototype reservable shelter with restrooms, small parking lot, and path connection. Vehicle access from East Pass at Grove Ct. Remove existing basketball court.
- Add sand volleyball court to the west of the existing playground.
- Area for new court construction. Area sized for basketball court and mini pitch/futsal court(subject to evaluation based on neighborhood input and recreational trends at time of construction).
- **5** Construct path connection from existing path to play fields.
- Add 3 disc golf baskets on the edges of the existing mowed play field area. It is recommended to place baskets in the vicinity of the backstop to avoid conflict with the more frequently used soccer fields.
- Area for new court construction. Courts to be either Tennis or Pickleball in the footprint of approximately two tennis courts (subject to evaluation based on neighborhood input and recreational trends at time of construction).
- 8 Construct community patio. Area could include sun shelter, permanent outdoor yard games, and seating.
- 9 Small mowed open field area
- Non-mowed / naturalized area with native grasses and forbs as well as create new mowed paths and benches through the area for nature viewing



DRAFT MASTER PLAN (WEST)

- 1 Create single-track mountain bike trails in and adjacent to greenways per MadBAT plan.
- Construct prototype reservable shelter with restrooms, small parking lot, and path connection. Vehicle access from East Pass at Grove Ct. Remove existing basketball court.
- Add sand volleyball court to the west of the existing playground.
- Area for new court construction. Area sized for basketball court and mini pitch/futsal court(subject to evaluation based on neighborhood input and recreational trends at time of construction).
- 5 Construct path connection from existing path to play fields.
- Add 3 disc golf baskets on the edges of the existing mowed play field area. It is recommended to place baskets in the vicinity of the backstop to avoid conflict with the more frequently used soccer fields.

LEGEND

Floodway Boundary

1% Annual Flood Chance Boundary

0.2% Annual Flood Chance Boundary

Existing Path


Proposed Path

Proposed Natural Surface Path

Proposed Vehicle Access


Proposed Single Track Trail

Disc Golf Practice Baskets



DRAFT MASTER PLAN (EAST)

- Area for new court construction. Courts to be either Tennis or Pickleball in the footprint of approximately two tennis courts (subject to evaluation based on neighborhood input and recreational trends at time of construction).
- 8 Construct community patio. Area could include sun shelter, permanent outdoor yard games, and seating.
- 9 Small mowed open field area
- Non-mowed / naturalized area with native grasses and forbs as well as create new mowed paths and benches through the area for nature viewing



NEXT STEPS

- Gathering public input
 - Be sure to contact us with additional comments
 - Madison Parks will revise the plan based on tonight's comments
- Board of Park Commissioners
 - April 19th Informational Item
 - May 17th Consideration for Adoption

Watch the City Parks "Project Portal" website for project updates! https://www.cityofmadison.com/parks/projects/country-grove-park-master-plan



COMMENTS?

If you have additional comments, staff are available to listen to your comments. You may also email or call with your comments.

CONTACT US:

ADAM KANIEWSKI

OFFICE: (608) 261-4281

EMAIL: AKANIEWSKI@CITYOFMADISON.COM

