WHILE YOU ARE WAITING FOR THE MEETING TO START

- Check to see your name is correct.
 - The name must match the name you used to register for this meeting.
 - You can edit it if needed



Meeting Logistics

- All participants will be <u>muted</u> during the presentation and unmuted for the discussion sessions.
- Please use the "Raise Hand" button if you have a question. We will take questions during discussion sessions.



TOWN OF MADISON MASTER PLANNING EFFORT FRAUST, HARVEY SCHMIDT, AND HEIFETZ PARKS



Public Meeting #2 Zoom 3/2/2023

INTRODUCTION

Sarah Grimalkin, City of Madison Parks Division



WELCOME

Thanks for coming, we're looking forward to working with you to plan your parks, including Fraust, Harvey Schmidt, and Heifetz! We want to hear your thoughts and ideas, so to make sure everyone has an equal chance to speak...

- We address all comments/questions during discussion periods and at the end of the presentation. Please use the "Raise Hand" reaction if you have a question so staff can unmute you.

- No disparaging remarks about others' comments.
- If you are not comfortable speaking tonight, please call or email

TONIGHT'S GOALS

Recap of the previous meeting -Master planning process and site inventory and analysis

What did we hear? -Summary of public input -Design exercise results

Review and discuss master plan concepts

Now what?



I AM MOST INTERESTED IN THE MASTER PLANNING PROCESS FOR...

A. Fraust Park B. Harvey Schmidt Park C. Heifetz Park D. More than one of these parks

MASTER PLANNING

What is it?

A master plan:

ols a forum for public input

 Provides a common vision for future management/development of a property through a public consensus building process

• Analyzes site inventory and suitability (What is there now and what can we do with it?)

 Provides programming (aka activities), development, and resource protection recommendations

Questions answered by a master plan: What is going to happen, where-ish, when-ish, and about how much will it cost?

A 10,000 foot view!

MASTER PLANNING

A master plan does NOT:

oSpecify specific materials or finishes

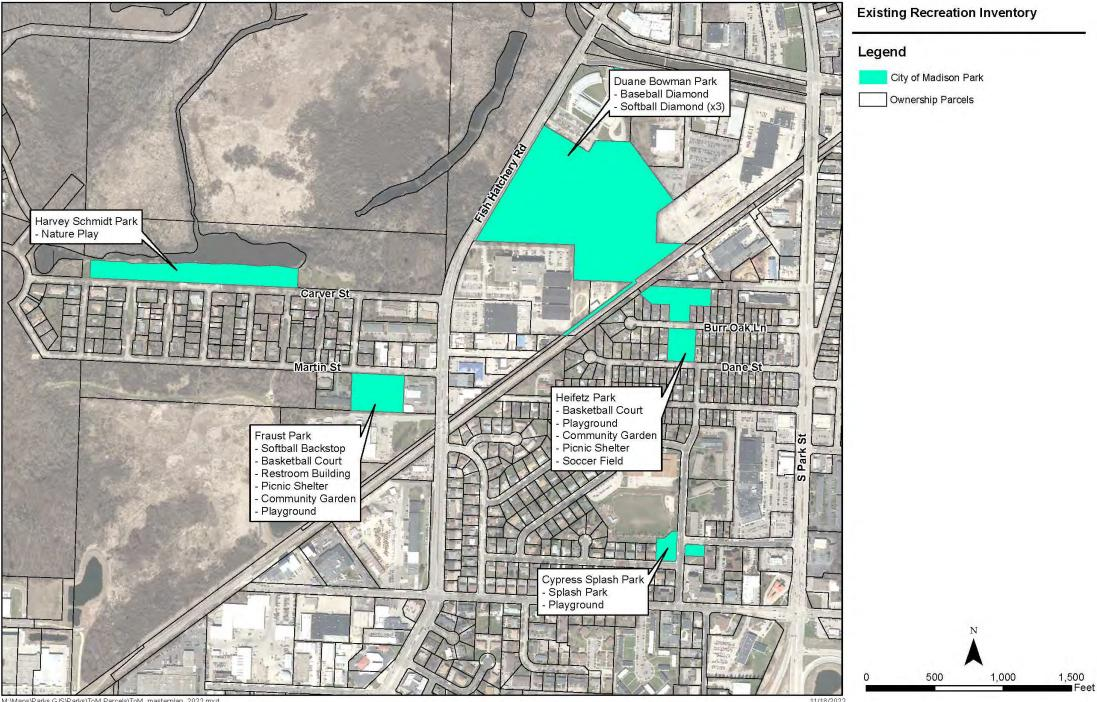
oDesignate exact locations

Contain construction drawings (which include information like dimensions, colors, products, quality requirements, etc.)

Questions NOT answered by a master plan: Who is going to build it, when (exact date), and how much will it really cost?

MASTER PLAN PROCESS

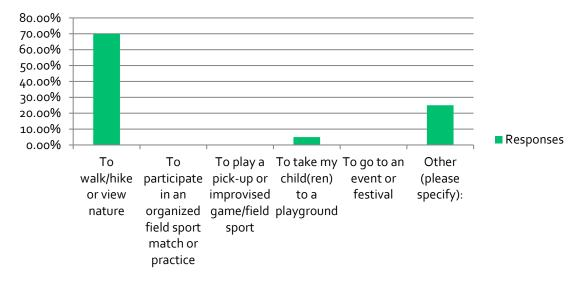




M:\Maps\Parks GIS\Parks\ToM Parcels\ToM_masterplan_2022.mxd

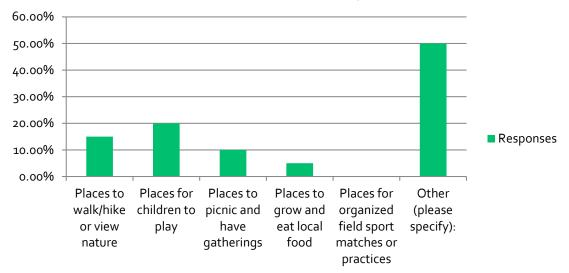
COMMUNITY SURVEY

Why do you typically visit parks/outdoor recreation areas?



Other included: Community gardening, combinations of the above options, & dog walking

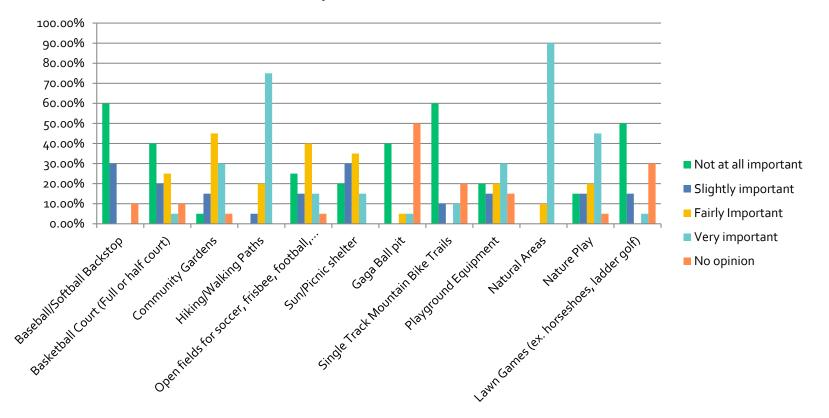
What do you feel is most lacking in your local public community areas?



Other included: Play equipment, on-leash dog walking, & general cleanup/maintenance

COMMUNITY SURVEY

Please rank the amenities below based on how important you feel it is that they are included in the master plans for Fraust, Harvey Schmidt, and Heifetz Parks.



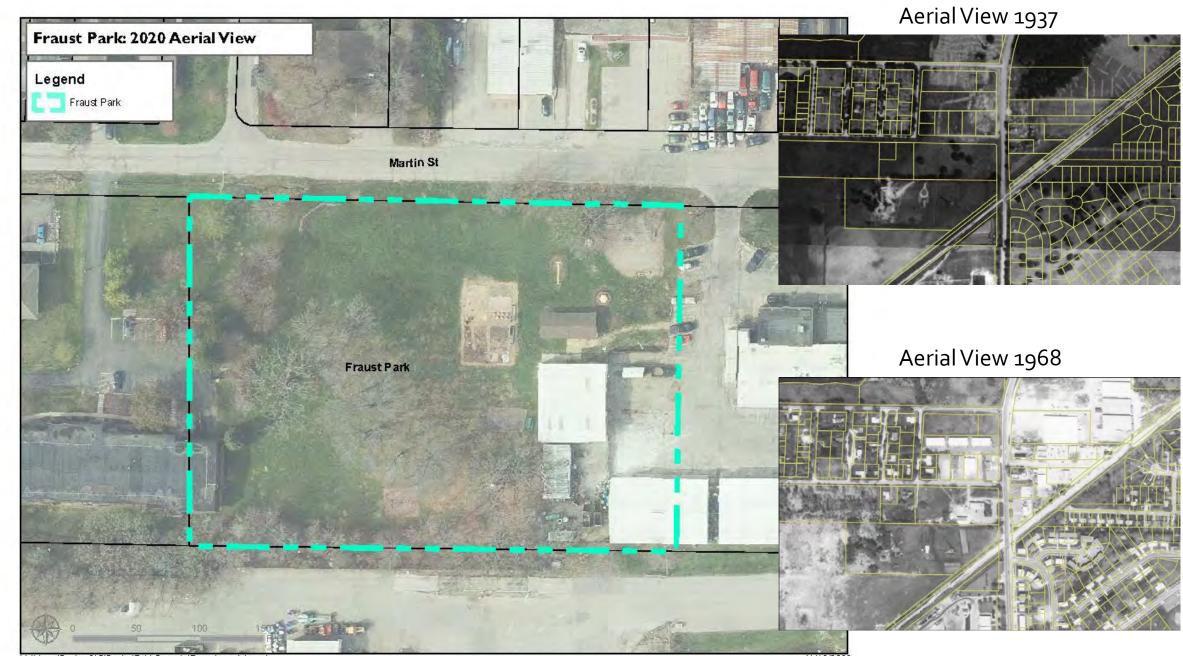
FRAUST PARK

Existing Conditions

oAerial

oSlope

oDraft development plan



M: Waps/Parks GIS/Parks/ToM Parcels/Fraust_aerial.m.xd

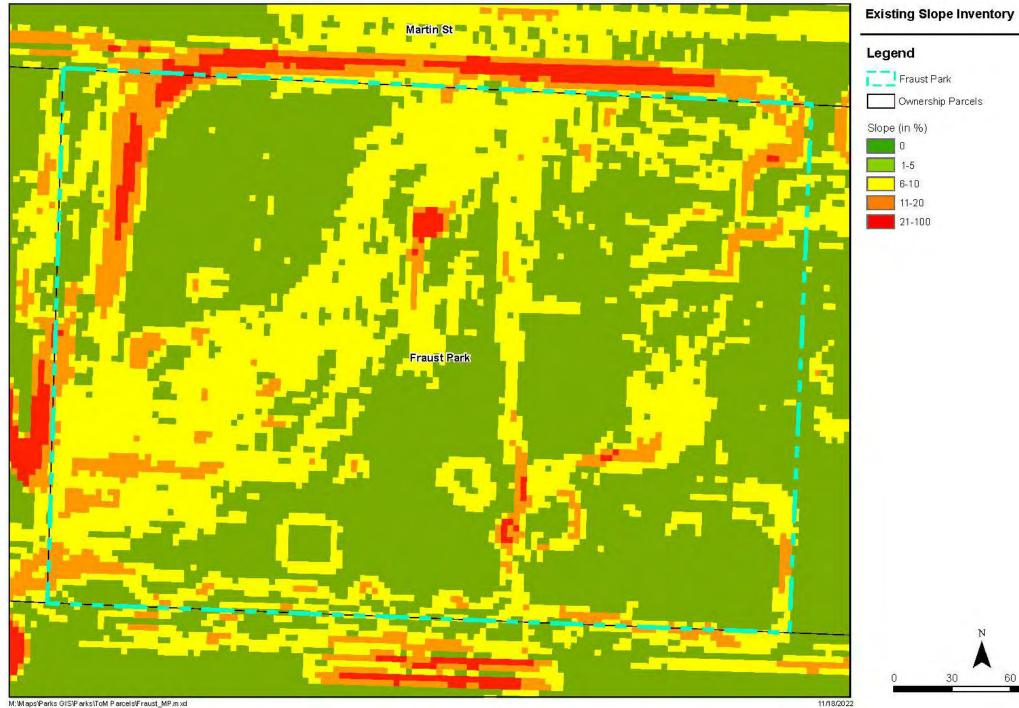
Α

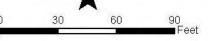
Ε

R

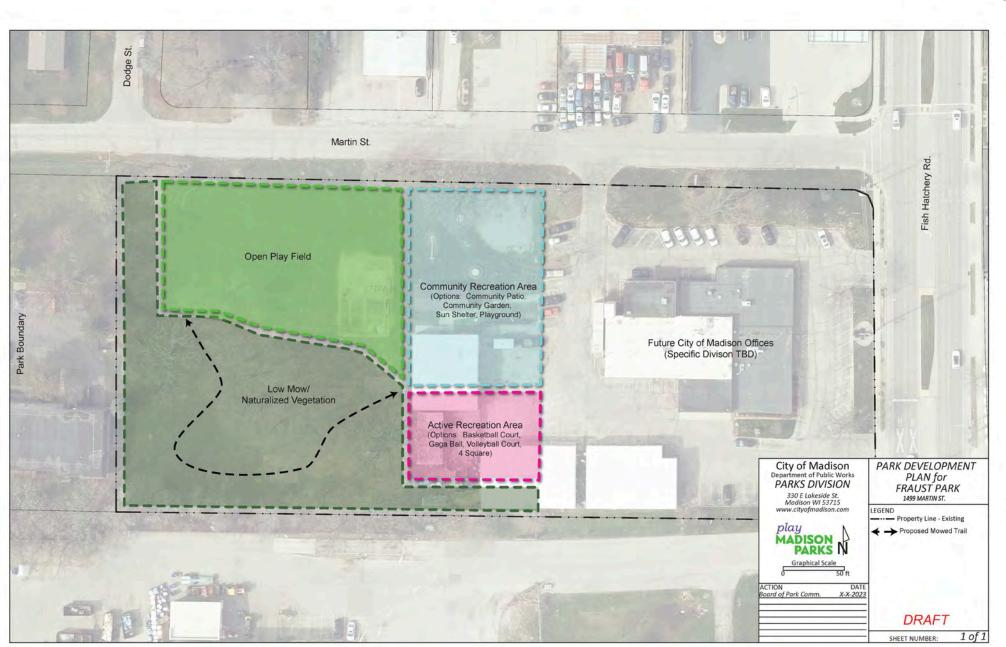
Α

11/18/2022





DRAFT MASTER PLAN - DISCUSS



. . .

Vision - Community Patio





play MADISON PARKS











HARVEY E. SCHMIDT PARK

oHistory

•Existing Conditions

- o Aerial
- Site Photos
- Topography and Slope
- o Soils



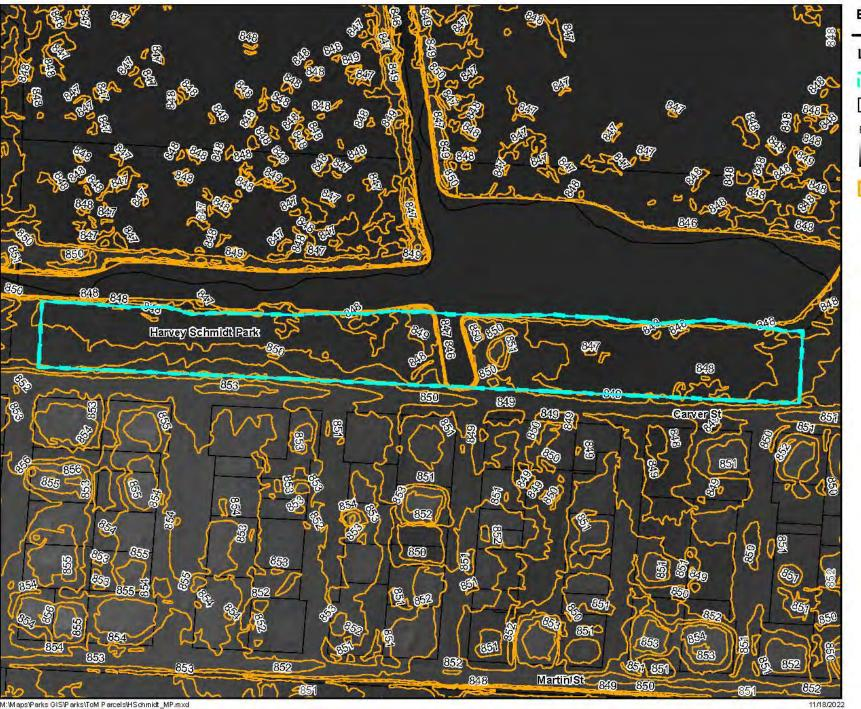
Ε

Aerial View 1937



Aerial View 1968





Existing Elevation Inventory



0 50 100 150

M:Waps\Parks GIS\Parks\ToM Parcels\HSchmidt_MP.mxd





Pa: Palms Muck, 0-2% slopes, hydric, very poorly drained, farmland of statewide importance

W: Water

0 50 100 150 Feet

N



VISION - WILDLIFE OVERLOOK AREA

Bird Blinds





Fishing Pier



Pedestrian Bridge



HEIFETZ PARK

oHistory

•Existing Conditions

- o Aerial
- o Site Photos
- Topography and Slope
- o Soils



S

Ο

Η

Μ

Α

D

Ν

Ν

D

Ρ

Thorstad Site

Concept Highlights

This concept proposes the creation of a new neighborhood with a mix of housing types (owner-occupied single-family detached, owner-occupied single-family attached and multifamily rental) within walking distance of Wright Middle School, Bowman Field, post office, and grocery store. A portion of the multifamily residential is located in mixed-use buildings with neighborhood-serving retail on the first floor.

The creation of a public open space at Wingra Creek is proposed. This large open space will have accessible walking paths and a green plaza for outdoor events.

Connectivity improvements are proposed in the concept: a path to the middle school and a new east-west street leading from South Park Street to Fish Hatchery Road will provide easy access between the two major corridors. The Cannonball bike path extension and new Wingra Creek amenities will directly connect to UW Arboretum.

Mixed-use and multifamily development. Extend a Mixed-use and matching sectors of the culmen Street north to new east-west street.

B Redevelopment of Capital Newspaper site with light industrial.

C New residential neighborhood consisting of low, low-medium, and medium-density residential.

d Create linear park along Wingra Creek to serve as recreation space.

 Preservation of natural areas along Wingra Creek. Add pedestrian amenities including: benches, shade trees, green buffers, etc.

f Townhomes or rowhomes.

g Mixed-use building with neighborhood-serving retail, residential above.

The purpose of this concept is not to assign a particular use on a particular lot. Rather, it is meant to explore and illustrate the fundamental planning and design principles that can shape the area into a more attractive, cohesive, functional and economically-vibrant place. Figure 4



CANNONBALL PATH EXPANSION

- Phase 6 of path construction
- Project being handled by City Engineering
- Bridge to cross Wingra Creek

Project website:

TRAILHEAD EXAMPLE

https://www.cityofmadison.com/ engineering/projects/cannonballpath-phase-6



Dro-Off Trail Corridor Dro-Of

Above Grour

Below Ground

Place large boulders together to create a raised tread.



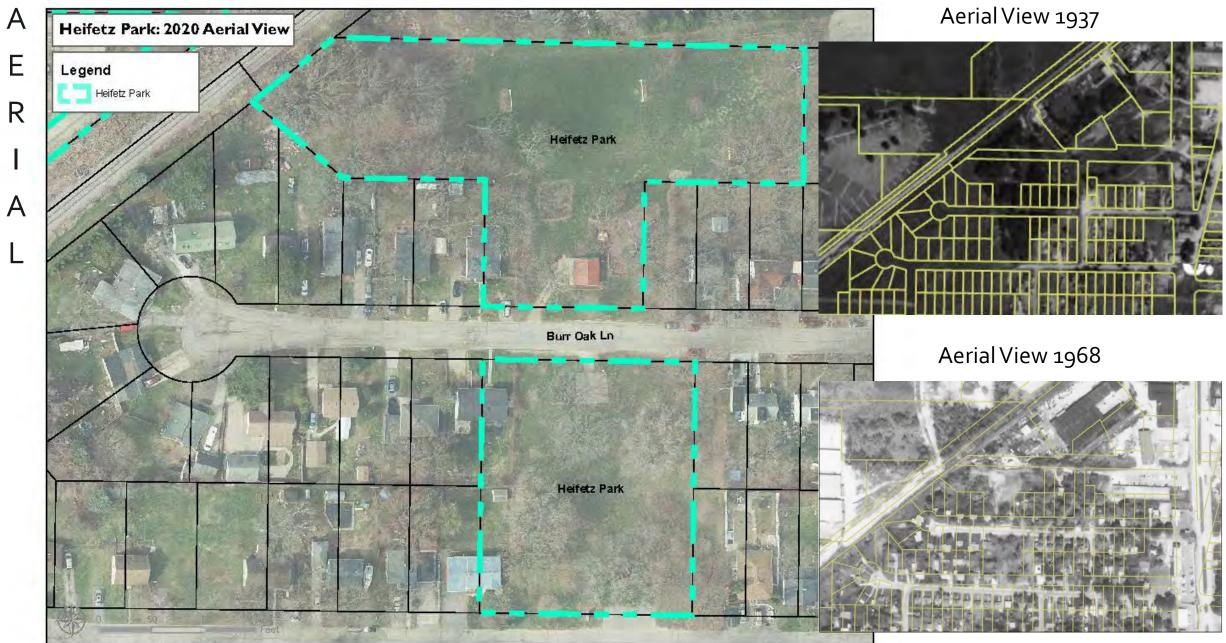
frail Trea

Trail Corridor

Clear Landing Area

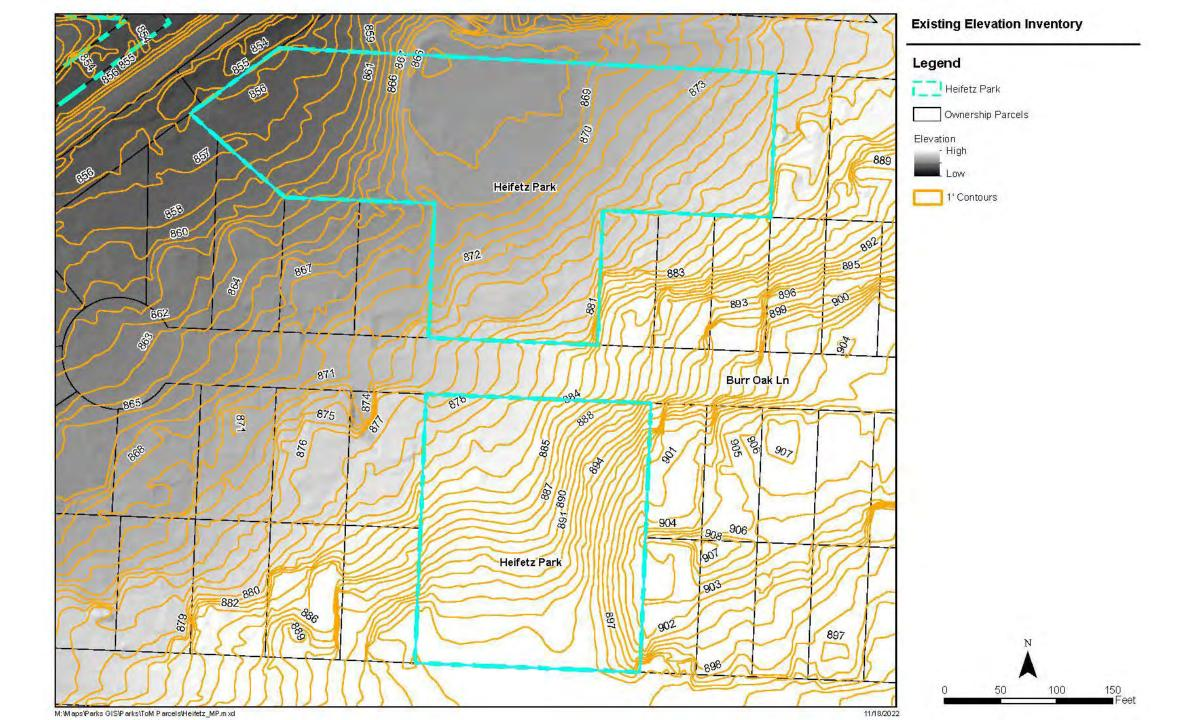
EXISTING CONDITIONS

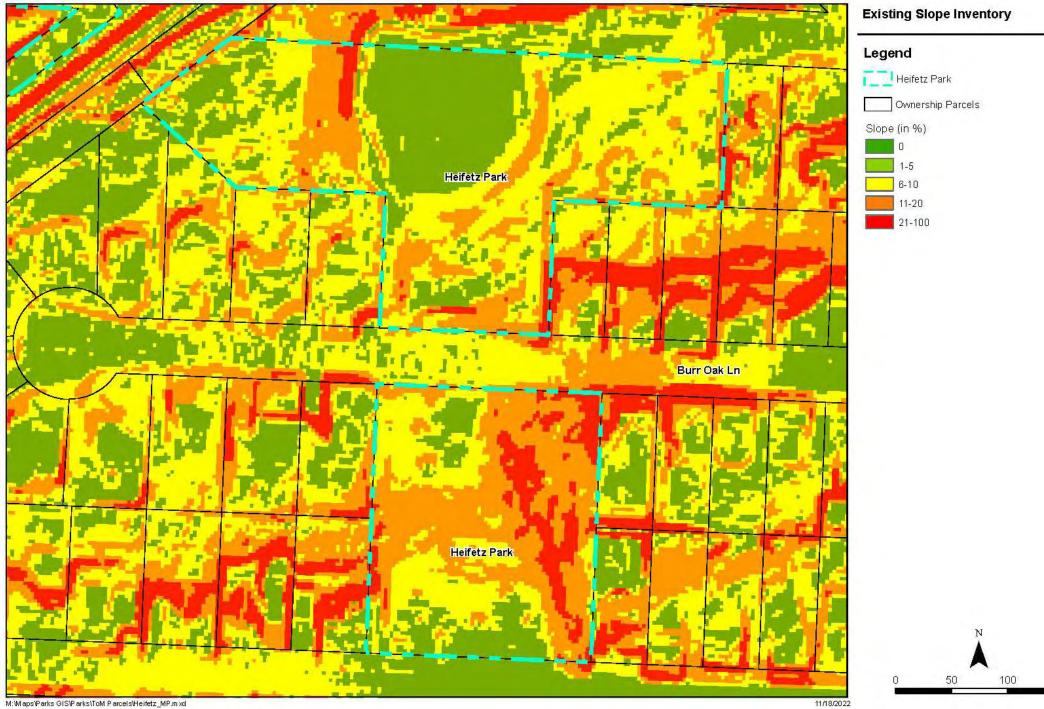
- o Aerial
- Topography and Slope



M:WapsVParksGISVParks\ToMParcelsVHeifetz_aerial.m.xd

11/18/2022





150 Feet

EXISTING AMENITY INVENTORY- DISCUSS



NEXT STEPS

- Continue gathering public input
 - Meeting with the Arboretum Neighborhood Association
 - Thursday, 3/16 at 7PM, in the Arboretum Visitor Center
- Board of Park Commissioners
 - Approval of Fraust and Harvey Schmidt plans
 - 4/19 (info only), 5/17
- Heifetz Park planning continues
 - Stay tuned for upcoming outreach events
 - Dependent on land acquisition progress

Watch the City Parks "Project Portal" website for the Community Survey and project updates! www.cityofmadison.com/parks/projects/fraust-park-master-plan www.cityofmadison.com/parks/projects/Harvey-schmidt-park-master-plan www.cityofmadison.com/parks/projects/Heifetz-park-master-plan



COMMENTS?

CONTACT US: SARAH GRIMALKIN OFFICE: (608) 263-6850 EMAIL: SGRIMALKIN@CITYOFMADISON.COM

